

U.S. Department of Transportation

Federal Highway Administration Rhode Island Division 380 Westminster Mall, Rm 547 Providence, RI 02903 401-528-4541 401-528-2865 (fax) Federal Transit Administration Region I 55 Broadway Suite 920 Cambridge, MA 02142-1093 617-494-2055 617-494-2865 (fax)

June 30, 2016

Gina M. Raimondo, Governor State of Rhode Island State House, Room 224 Providence, RI 02903

Subject: Rhode Island FY13-16 STIP Amendment #7

Dear Governor Raimondo:

The Federal Highway Administration (FHWA) and the Federal Transit Administration (FTA) have reviewed the Fiscal Years 2013-2016 Statewide Transportation Improvement Program (STIP) Amendment #7 submitted to our office on June 28, 2016. The amendment aligns the FFY 2016 projects of the STIP with the projects identified for FFY 2016 in RIDOT's Ten Year Strategic Plan, which covers 2016 to 2025. The amendment incorporates changes in available funding authorized by the Rhode Island General Assembly and Congress over the past several years, as well as RIDOT's new asset management based project selection process. The amendment adds the Downtown Providence Enhanced Transit Corridor project into the STIP in FFY 2016. The total project cost is \$17 million, funded through a \$13 million Transportation Investment Generating Economic Recovery (TIGER) discretionary grant and \$4 million in state funds. This amendment also adds a one-time apportionment of \$54,066 of federal formula State of Good Repair High Intensity Bus program funding (Section 5337) matched with \$13,517 in RIPTA operating budget funds for repairs to the East Side Bus Tunnel in Providence.

Based upon the RIDOT and MPO self-certifications of their statewide and metropolitan transportation planning processes and federal agency routine involvement in the transportation planning processes, we make the following determinations:

- The projects in the STIP are based on a planning process that is consistent with the requirements of 23 USC 134 and 135, 49 USC 5303 and 5304, and Subparts A, B, and C of 23 CFR 450, and other applicable requirements.
- The component TIPs are based on a continuing and comprehensive transportation
 planning process carried on cooperatively by the State, the MPO, and the transit operator
 in accordance with the provisions of 23 USC 134, 49 USC 5303 and 5304, and subparts
 A and C of 23 CFR 450.

The changes called for in this STIP amendment maintain financial constraint as required under 23 CFR 450.216 (m).

The FHWA and FTA have determined that the STIP, as revised, substantially meets all requirements and is hereby approved. If you have any questions please send them to Leah Sirmin, FTA, (leah.sirmin@dot.gov) or Barbara Breslin, FHWA, (barbara.breslin@dot.gov).

Sincerely yours,

Carlos Machado

Division Administrator

Federal Highway Administration

Mary Beth Mello

Regional Administrator

Federal Transit Administration

Peter Alviti, Director, RIDOT cc:

Jared Rhodes, Chief - RISPP

Ray Studley, General Manager - RIPTA

Janet Coit, Director - RIDEM

Curt Spalding, Administrator - EPA Region I



State of Rhode Island and Providence Plantations

State House Providence, Rhode Island 02903-1196 401-222-2080

Gina M. Raimondo Governor

June 27, 2016

Mr. Carlos C. Machado Division Administrator Federal Highway Administration Suite 547 380 Westminster Mall Providence, Rhode Island 02903 Ms. Mary Beth Mello Regional Administrator Federal Transit Administration 55 Broadway Cambridge, MA 02142

Dear Mr. Machado and Ms. Mello:

The Rhode Island Department of Transportation (RIDOT) and the Rhode Island Public Transit Authority (RIPTA) have requested an amendment to the FFY 2013-2016 State Transportation Improvement Program (STIP). RIDOT's request aligns the FFY 2016 projects of the STIP with the projects identified for FFY 2016 in RIDOT's Ten Year Strategic Plan, which covers 2016 to 2025. The amendment incorporates changes in available funding authorized by the Rhode Island General Assembly and Congress over the past several years, as well as RIDOT's new asset management based project selection process. RIPTA's amendment request adds the Downtown Providence Enhanced Transit Corridor project into the STIP in FFY 2016. The total project cost is \$17 million, funded through a \$13 million Transportation Investment Generating Economic Recovery (TIGER) discretionary grant and \$4 million in state funds. This amendment also adds a one-time apportionment of \$54,066 of federal formula State of Good Repair High Intensity Bus program funding (Section 5337) matched with \$13,517 in RIPTA operating budget funds for repairs to the East Side Bus Tunnel in Providence.

This amendment is classified as a Major Amendment which requires a 30 day public notice period, public hearing, review and recommendation by the Transportation Advisory Committee, and final decision by the Rhode Island State Planning Council. After following the required process, the State Planning Council granted final approval to Amendment #7 to the FFY 2013-2016 STIP on June 9, 2016.

I hereby approve the amended STIP and provide my assurance that the STIP and this amendment satisfy all requirements of state and federal laws and regulations. I request that you provide the appropriate approvals so that the projects and programs contained in this STIP amendment may proceed.

Enclosed are copies of the public hearing report, the amended FFY 2016 STIP table, a report detailing the status of all the projects originally listed in FFY 2016 of the FFY 2013-2016 STIP, and a fiscal constraint analysis. If you have any questions regarding this action, please contact Karen Scott of the Statewide Planning Program at (401) 222-4411 or karen.scott@doa.ri.gov.

Sincerely,

Gina M. Raimondo

Governor

cc:

Mr. Peter Alviti, Jr., Director, RI Department of Transportation

Mr. Ray Studley, CEO, RI Public Transit Authority

Mr. Michael DiBiase, Chairman, State Planning Council

Mr. Parag Agrawal, Secretary, State Planning Council

Enclosures: 4



PUBLIC HEARING REPORT | MAY 2016 PROPOSED AMENDMENT #7 TO FFY 2013—2016 STIP



1. INTRODUCTION

This public comment report outlines the opportunity provided for public comment and the input received related to Amendment #7 to the Federal Fiscal Year (FFY) 2013-2016 State Transportation Improvement Program (STIP). Two public hearings were held on May 26, 2016, at which public comment was received on Amendment #7 to the FFY 2013-2016 STIP, as well as the draft FFY 17-25 STIP. However, this public hearing report only addresses comments related to Amendment #7 to the FFY 2013-2016 STIP. The public comment period for Amendment #7 ended with the close of the second public hearing, while the public comment period for the FFY 17-25 STIP does not end until June 26, 2016. A second public comment report addressing the input related to the draft FFY 17-25 STIP will be published once the public comment period for that document closes.

PURPOSE OF THE PROPOSED AMENDMENT

The State Planning Council has under consideration Amendment # 7 to the FFY 2013-2016 STIP for the State of Rhode Island, as adopted by the State Planning Council on July 12, 2012. The amendment has been requested by the Rhode Island Department of Transportation (RIDOT) and the Rhode Island Public Transit Authority (RIPTA), as shown in Attachment 1. The proposed STIP amendment realigns the FFY 2016 projects of the STIP with additional available state and federal funding sources and with RIDOT's Ten Year Strategic Plan (FFY 2016 to FFY 2025). In addition, the amendment includes new transit and highway projects not included in the FFY 2013-2016 STIP. The amendment will affect all programs of the STIP.

PUBLIC HEARINGS AND COMMENT PERIOD

The State Planning Council gave notice of its intent to hold a public hearing to afford interested parties the opportunity to provide public comment. Notice of the two public hearings and opportunity to comment on Amendment #7 to the FFY 2013-2016 STIP was provided through advertisement in the Providence Journal on April 25, 2016, posting on the Statewide Planning Program's website in English and Spanish, a direct mailing to the over 800 planning and transportation contacts in the Statewide Planning Program's database, and inclusion in the Statewide Planning Program's May newsletter, which was sent to interested parties on May 2, 2016. In addition, the public notice was read in Spanish on the Spanish language radio station Podor 1110, 14 times leading up to the hearings. Both the English and Spanish hearing notices posted on the Division of Planning website are included as Attachment 2.

All persons were invited to present their views on the proposed amendments in person at the public hearings, through a representative, or by filing a written statement with the Secretary of the State Planning Council by the end of the second public hearing on May 26, 2016. Written statements could be mailed or e-mailed to Jared Rhodes, Chief of the RI Statewide Planning Program, One Capitol Hill, Providence, RI 02908, or submitted at a hearing. All written statements are included in Attachment 3.

On May 26, 2016, the Statewide Planning Program, on behalf of the State Planning Council, held two public hearings, one at 2:00 p.m. and one at 6:30 p.m. in front of the Transportation Advisory Committee, to accept comments on the proposed amendment. Both hearings were held at the Department of Administration, William E. Powers Building, Conference Room A, Providence, RI 02908.

The hearing locations were accessible to individuals with disabilities. Any individual with physical or sensory impairments requiring assistance for a reasonable accommodation in order to participate in the hearings, or any individual requiring the services of a spoken language interpreter, was instructed by the hearing notice as to how to request accommodation. A stenographer was present to create a transcript of both public hearings, which are included in Attachment 4.

ORGANIZATION OF THE REPORT

This report contains three additional sections. Section 2 describes the proceedings of the 2:00 p.m. public hearing, Section 3 describes the proceedings of the 6:30 p.m. public hearing, and Section 4 includes a summary of the written and oral comments received at both hearings and during the public comment period relevant to proposed Amendment #7 to the FFY 2013-2016 STIP and responses to the comments.

2. PROCEEDINGS OF THE 2:00 P.M. PUBLIC HEARING

The hearing was called to order at 2:10 p.m. by Jared Rhodes, Chief of the Rhode Island Statewide Planning Program, who was the presiding officer at the hearing. He then overviewed the purpose of the hearing which was to accept public comment on the Amendment #7 to the State Transportation Improvement Program for Federal Fiscal Years 2013 – 2016 and the Draft State Transportation Improvement Program for Federal Fiscal Years 2017 – 2025.

Mr. Rhodes directed all those who wished to make comments to sign in, and clarified that there is opportunity to provide additional comments at the second public hearing scheduled for 6:30 p.m. that evening, and to provide written comments on the proposed FFY 17-25 STIP through June 26, 2016.

Mr. Rhodes then introduced Linsey Callaghan, Supervising Planner with the Statewide Planning Program who overviewed and gave context for Amendment #7 to the FFY 13-16 STIP and the draft FFY 17-25 STIP. The presentation included a description of policy and funding changes on both the federal and state level directing the state towards a more asset management based system of transportation planning. Amy Pettine, Executive Director of Planning for the Rhode Island Public Transit Authority (RIPTA), reviewed RIPTA's proposed amendments to the FFY 13-16 STIP. This presentation was followed by Meredith Brady, Acting Policy Director for the Rhode Island Department of Transportation (RIDOT), who explained RIDOT proposed amendments. Following the presentation on Amendment #7, a brief presentation was given by Ms. Callaghan, Ms. Pettine, and Ms. Brady regarding the draft FFY 17-25 STIP. Ms. Callaghan concluded the formal presentations by outlining the next steps in the FFY 13-16 STIP amendment and FFY 17-25 STIP adoption processes.

Mr. Rhodes noted that no responses to questions posed at the hearing would be given, however, anyone wishing to make comments was welcome to speak. In total, 20 members of the public provided comment, including Senator Dennis Algiere, Representatives Carlos Tobon and Carol Hagan McEntee, and the Mayors of Central Falls and Cumberland. All public comments are outlined and addressed in Section 4 of this report. All

written comments received at the meeting are included in Attachment 3.

When all interested parties had been given and exercised the opportunity to comment, Mr. Rhodes thanked those in attendance for their interest. The public hearing closed at 4:20 p.m.

3. PROCEEDINGS OF THE 6:30 P.M. PUBLIC HEARING AND DISCUSSION ON AMEND-MENT #7 TO THE FFY 13-16 STIP BY THE TRANSPORTATION ADVISORY COMMITTEE

The hearing was called to order at 6:36 p.m. by Fran Shocket, Chairperson of the Transportation Advisory Committee (TAC), who was the presiding officer at the hearing. She then overviewed the purpose of the hearing which was to accept public comment on the Amendment #7 to the State Transportation Improvement Program for Federal Fiscal Years 2013 – 2016 and the Draft State Transportation Improvement Program for Federal Fiscal Years 2017 – 2025.

Ms. Shocket directed all those who wished to make comments to sign in and clarified that there is opportunity to provide additional written comments on the proposed FFY 17-25 STIP through June 26, 2016.

Ms. Shocket then introduced Linsey Callaghan, Supervising Planner with the Statewide Planning Program who overviewed and gave context for both Amendment #7 to the FFY 13-16 STIP and the draft FFY 17-25 STIP. The presentation included a description of policy and funding changes on both the federal and state level directing the state towards a more asset management based system of transportation planning. Amy Pettine, Executive Director of Planning for the Rhode Island Public Transit Authority (RIPTA), reviewed RIPTA's proposed amendments to the FFY 13-16 STIP. This presentation was followed by Meredith Brady, Acting Policy Director for the Rhode Island Department of Transportation (RIDOT), who explained RIDOT proposed amendments. Following the presentation on Amendment #7, a brief presentation was given by Ms. Callaghan, Ms. Pettine, and Ms. Brady regarding the draft FFY 17-25 STIP. Ms. Callaghan concluded the formal presentations by outlining the next steps in the FFY 13-16 STIP amendment and FFY 17-25 STIP adoption processes.

Ms. Shocket noted that no responses to questions posed at the hearing would be given, however, anyone wishing to make comments was welcome to speak. In total, 10 members of the public provided comment, including Municipal Councilors from the Towns of Warren and North Kingstown. All public comments are outlined and addressed in Section 4 of this report. All written comments received at the meeting are included in Attachment 3.

When all interested parties had been given and exercised the opportunity to comment, Ms. Shocket thanked those in attendance for their interest. The public hearing closed at 8:06 p.m.

After the hearing was closed, the TAC began a discussion of Amendment #7 to the FFY 2013-2016 STIP. The discussion was primarily focused on the proposed new interchange to Interstate 295 in Johnston. Several members of the TAC voiced their opposition to the project, including Bari Freeman, Everett Stuart, John Flaherty, and Johnathan Harris. Their main concerns centered around the location of a major employer outside of the urban core and the use of public funds on a project that may contribute to sprawl. Several members of the TAC spoke in support of the new interchange including Dan Baudouin, George Monaghan, and Mike Walker. They cited the retention of jobs in Rhode Island and the private investment in public infrastructure as reasons for support. It was also suggested that the creation of a transportation improvement district be explored for the area.

The TAC went on to vote to recommend that the State Planning Council approve Amendment #7 to the FFY 2013-2016 STIP.

4. SUMMARY OF AND RESPONSE TO COMMENTS RECEIVED RELATED TO AMENDMENT #7 TO THE FFY 2013-2016 STIP

Below, please find a table with a summary of all the comments, both written and oral, received as part of the public hearing and comment period related to Amendment #7 to the FFY 13-16 STIP. The table provides a summary of the comment, who made the comment, the project name, year in the STIP, TIP ID number, TIP program, municipality, reviewing entity, response, and change, if any, made to the STIP document.

REQUESTED BY	PROJECT NAME	YEAR	TIP ID	TIP PROGRAM	MUNICIPALITY	REQUEST	COMMENTS	TYPE OF	REVIEWING/ EDITING ENTITY	RESPONSE	CHANGE
Barry Schiller	Johnston I-295 Interchange	2016	2028	Traffic Safety Capital	Johnston	Opposes spending \$3 million for the proposed ramps.	Residents don't want a commercial strip mall. Cannabilizes what Citizens already has in other areas. Not economic development. Can't tell Citizens Bank what to do, but can ask about public money. \$3 mil in public money is something we should not go along with. Environmental impact statement should be developed - explore whether ramps should only go to Citizens to limit sprawl impacts. Listing under highway safety is deceptive.	Oral	RIDOT	Inclusion of the \$3 million for a public private partnership to build the ramps on I-295 at Greenville Avenue is not the last step in the project development or the only opportunity for public review. FHWA will require an environmental assessment, and the community will be involved in the ongoing development process. With the potential traffic impacts and turning movements required to access the site using current infrastructure, staff believes that inclusion as a highway safety project is reasonable. Public funds are being matched by private investment.	
Barry Schiller	Travel Plaza	2016	2030	Transit Capital	Hopkinton	Listing the project under transit is misleading.	Only 3 buses a day on weekdays to this location. There is already a park and ride there, it is not really a transit proposal. It should be correctly labeled. The \$12 million inflates transit element of the TIP.	Oral	RIDOT	Due to its geographic location, besides a Welcome Center into the state, the potential exists for additional park & ride users for RIPTA buses, intercity buses and carpoolers for commuting and seasonal recreational trips. RIDOT is working with RIPTA and intercity bus providers on future service.	
Barry Schiller	Pawtucket/Central Falls Train Station	2016- 2020	5011	Transit Capital - RIDOT	Pawtucket, Central Falls	The funds listed in the TIP are not enough to build the station.	Depending on a grant, nervous about not having enough money to ensure the station will be built. Nothing in State Rail Plan about infill stations, should be studying electrification of rail, as MBTA is for 10 years out.	Oral	RIDOT	The FFY2016 TIP amendment only includes federal and state funds for FFY2016. The FFY2017-FFY2025 Draft TIP includes additional FTA funds. The TIGER grant RIDOT submitted an application for is not reflected in the TIP at this time because it has not yet been awarded. In addition, other prior year FTA funds have not been obligated yet. The FFY2017-FFY2025 Draft TIP does include project development for longer term projects such as in-fill stations and electrification of commuter service.	

REQUESTED BY	PROJECT NAME	YEAR	TIP ID	TIP PROGRAM	MUNICIPALITY	REQUEST	COMMENTS	TYPE OF COMMENT	REVIEWING/ EDITING ENTITY	RESPONSE	CHANGE
Barry Schiller	Downtown Providence Enhanced Transit Corridor	2016-2020	5184	Transit Capital	Providence	The TIP description of the project doesn't describe well enough how the \$17 million will be spent.	Where and how is the money going to be spent? The project doesn't seem to include transit signal priority, improvements to state office campus. If description is all that is going to happen, the project should be rejected. The funds and project must be accounted for and explained.	Oral	RIPTA	Downtown Transit Connector (DTC) is an enhanced transit corridor that will provide fast, frequent connections through downtown Providence, between Providence Station and Rhode Island Hospital. Comprised of 6 stops in each direction, the DTC will be anchored by the Providence Station Hub in the north (constructed under another project) and the Rhode Island Hospital Hub in the south. Investments include: 6 hybrid electric vehicles, 8 custom-designed shelters, seating, custom-designed signage including wayfinding, cycling infrastructure, ticket vending machines, real-time display panels, transit signal prioritization, and geometric roadway improvements. In addition, this project will also create a new southern operational hub for RIPTA in front of Rhode Island Hospital. This hub will create a centralized place for transfer activity, bus layovers, and improved passenger access.	

REQUESTED BY	PROJECT NAME	YEAR	TIP ID	TIP PROGRAM	MUNICIPALITY	REQUEST	COMMENTS	TYPE OF	REVIEWING/ EDITING ENTITY	RESPONSE	CHANGE
Barry Schiller	Providence Station Transit Center	2016	5204	Transit Capital - RIDOT	Providence	The funds in the TIP are for Providence Station only, but the money could be spent elsewhere in the state, including for a Pawtucket bus hub.	The state won't spend \$35 million on the project this year. It should budget the same way it does a commuter rail stop - a little in the first year, next year, etc.	Oral	RIDOT	The mass transit bond language does allow for other transit hub investments. However a new hub at the train station on the northern end of Downtown offers the best potential for alleviating capacity issues in Kennedy Plaza. In terms of programming the funding, a decision has not yet been reached reagrding allocation of expenditures to specific years, but as the General Obligation bond issue was approved several years ago, and the revised TIP will show state resources, RIDOT felt it was important to show available state resources before too much time had elapsed.	
Barry Schiller	Toll Gantry Costs	2016	8000	Toll Capital	Statewide	Determine if tolling is legal.	Supports idea of tolls, make sure it isn't spent before we know it is legal to do it.	Oral	RIDOT	RIDOT staff and consultants have engaged in a thorough review of the legality of tolling bridges to pay for their reconstruction or replacement. In addition, RIDOT is working to complete an MOU with FHWA regarding tolling. The process will not be complete tomorrow, or next month: staff has developed a detailed project timeline and will follow all required and recommended steps to implement RhodeWorks. The cost of tolling infrastructure is anticipated to be repaid with toll revenue.	

REQUESTED BY	PROJECT NAME	YEAR	TIP ID	TIP PROGRAM	MUNICIPALITY	REQUEST	COMMENTS	TYPE OF COMMENT	REVIEWING/ EDITING ENTITY	RESPONSE	CHANGE
Barry Schiller	6/10 Project	2016, 2019- 2024	9500	6/10 Project	Providence	Not ready to give RIDOT \$195 million when basic design is being debated and the City is putting out bids for alternative designs.	If it can be done, boulevard could be cheaper, make money available for other things heard today. To add things, need to cut things. 6-10 should only be funded in 2016 to keep the oversight, process fastlane application, so on. Shouldn't get a blank check before study done. If a boulevard could be done, we wouldn't need to spend an extra \$50 mil on I-95 viaduct widening. All interconnected. Providence has already sacrificed a huge amount of land for through traffic, interchanges, etc. Reduce the damage that the auto age has done to our core city. Plan is not a gamchanger in changing our reliance on auto, dealing with climate change, etc.	Oral	RIDOT	RIDOT will be completeing NEPA and Conceputal Design for the Route 6/10 Project and will continue to examine alternatives for this corridor including assessing all modes of transit that could potentially be used (bus, light rail, DMU, etc.).	
Barry Schiller	Bicycle Program	General comment			Statewide	Not enough spent on bicycle program.	More funds are available, and the bicycle program should be accelerated. Connectivity is critical for bicycle paths and completing the Blackstone Bikeway is an economic opportunity. Many projects went unfunded, including a connector to URI from the South County Bike Path as well as projects in Burrillville, Smithfield, Johnston, and North Smithfield.	Oral	RIDOT	Moving forward into future years, there will be an opportunity to review projects and progress on an annual basis, and projects not included in the FFY2016 amendment or the FFY2017-FFY2025 STIP may be included in a future revision or future years. At this time, the FFY2016 amendment is constrained fiscally and no additional funding is available.	
Barry Schiller	Snow Removal Equipment	Not in draft TIP			North Providence	Safety funds should be spent on projects such as snow clearance that improve conditions for pedestrians.		Oral	RIDOT	Snow removal is not a capital expenditure: it is considered an operating expense and does not qualify for federal funding or state capital funding.	

REQUESTED BY	PROJECT NAME	YEAR	TIP ID	TIP PROGRAM	MUNICIPALITY	REQUEST	COMMENTS	TYPE OF COMMENT	REVIEWING/ EDITING ENTITY	RESPONSE	CHANGE
Barry Schiller	Transportation Alternatives	General comment			Statewide	Too little is spent on TAP projects.	They have significant benefits for the state, and more should be spent on them.	Oral	RIDOT	In the FFY2016 amendment, more than \$11 million is allocated to TAP projects, compared to the \$4.0 million annually allocated in the original FFY2013-FFY2016 TIP, as approved. However, the primary focus of the ten year TIP remains attaining a state of good repair: additional investments in many pipelines, including TAP, will be made in future years.	
Bob Votava, Executive Director, DOT Watch	Trestle Trail - West Section - 2 Bridges	2016- 2017, 2023- 2024	9001,	Transportation Alternatives Program	Coventry	Complete the Trestle Trail		Written	RISPP	Two bridges of the Trestle Trail (West Section) are included in the TIP for 2016-2017. The paving for the west section is included in the FFY 2017-2025 in 2023-2024.	
Bob Votava, Executive Director, DOT Watch	Downtown Providence Enhanced Transit Corridor	2016-2020	5184	Transit Capital	Providence	The TIP description of the project doesn't describe well enough how the \$17 million will be spent.	\$17 million in grant fund seems excessive for construction of a bus route.	Written	RIPTA	Downtown Transit Connector (DTC) is an enhanced transit corridor that will provide fast, frequent connections through downtown Providence, between Providence Station and Rhode Island Hospital. Comprised of 6 stops in each direction, the DTC will be anchored by the Providence Station Hub in the north (constructed under another project) and the Rhode Island Hospital Hub in the south. Investments include: 6 hybrid electric vehicles, 8 custom-designed shelters, seating, custom-designed signage including wayfinding, cycling infrastructure, ticket vending machines, real-time display panels, transit signal prioritization, and geometric roadway improvements. In addition, this project will also create a new southern operational hub for RIPTA in front of Rhode Island Hospital. This hub will create a centralized place for transfer activity, bus layovers, and improved passenger access.	

REQUESTED BY	PROJECT NAME	YEAR	TIP ID	TIP PROGRAM	MUNICIPALITY	REQUEST	COMMENTS	TYPE OF	REVIEWING/ EDITING ENTITY	RESPONSE	CHANGE
Brian Bishop	Travel Plaza	2016	2030	Transit Capital	Hopkinton	Listing the project under transit is misleading.	The project is misidentified; it's a welcome center. Residents of Ashaway don't see this as a good idea, and they thought they would get more transit. Where is the transit service to to go along with the travel plaza/transit hub? The state wants to compete with existing truck stops and other private businesses along the route. Why do the the state funds come from Bridge and Highway Maintenence?	Oral	RIDOT	Due to its geographic location, besides a Welcome Center into the state, the potential exists for additional park & ride users for RIPTA buses, intercity buses and carpoolers for commuting and seasonal recreational trips. RIDOT is working with RIPTA and intercity bus providers on future service.	
Brian Bishop	Wickford Junction Operations	2016	7103	Transit Operations	North Kingstown	The station is the result of building infrastructure before improving service.		Oral	RIDOT	The recent MBTA schedule changes has improved the RI service south of Providence. The FFY16 TIP includes funding for marketing this improved service along with RIPTA bus service at this transit center.	
Brian Bishop	Toll Gantry Costs	2016	8000	Toll Capital	Statewide	Determine if tolling is legal and feasible before purchasing and installing all of the gantries.	A full rebuild of the 6/10 Connector was a reason used to advance the toll proposal, but the state doesn't know what the design or cost of the project will be.	Oral	RIDOT	RIDOT staff and consultants have engaged in a thorough review of the legality of tolling bridges to pay for their reconstruction or replacement. In addition, RIDOT is working to complete an MOU with FHWA regarding tolling. The process will not be complete tomorrow, or next month: staff has developed a detailed project timeline and will follow all required and recommended steps to implement RhodeWorks. The cost of tolling infrastructure is anticipated to be repaid with toll revenue. Also, the 6/10 Connector is just one component of the tolling program. RIDOT is working to move the 6/10 project forward by leveraging all available funding sources, three decades after the project first became a concern.	

REQUESTED BY	PROJECT NAME	YEAR	TIP ID	TIP PROGRAM	MUNICIPALITY	REQUEST	COMMENTS	TYPE OF	REVIEWING/ EDITING ENTITY	RESPONSE	CHANGE
Brian Bishop	6/10 Project	2016, 2019- 2024	9500	6/10 Project	Providence	Do not obligate \$200 million for 6/10 Connector in FFY 2016.	Obligating \$200 million for 6/10 Connector in FFY 2016 is too much for a project for which design isn't final. Too early to issue bonds for this project when we haven't settled on a final concept. What does the obligation of the funds now have to do with the FAST LANE grant application.	Oral	RIDOT	The funds allocated to the 6/10 Connector in FFY2016 will not be obligated to the project: they are state funds borrowed through the GARVEE financing tool and the intent of showing these funds as allocated to the 6/10 Connector in the FFY2016 TIP amendment is to make clear (particularly to those who may be awarding grants) that the state has funding allocated to the project. In future years, as the project progresses, RIDOT will develop a cash flow for the use of the funds.	
Cumberland PW Director	Marshall Avenue Drainage	Not in draft TIP			Cumberland	Reconsider inclusion of project in TIP.	Only new project submitted. 1,000 linear feet, older, corrugated metal pipe. Saw deterioration, water leaking out. In need of rehabilitation. Principal primary, state road, connecting Mendon Rd (122) and High St (114). In need of investigation and maintenance. Flooding and inundation of property at the corner.	Oral	RIDOT	This project is not designated for inclusion in the FFY2016 amendment, but will be reviewed for potential inclusion in future TIP years.	
Dylan Zelazo, Chief of Staff, Pawtucket	Pawtucket/Central Falls Train Station	2016- 2020	5011	Transit Capital - RIDOT	Pawtucket, Central Falls, Cumberland	In support of the project.	The project is critical to advancing multi-modal transportation throughout the state. There are 1 million square feet of vacant mill space available for transit-oriented development as well as underutilized properties. a destination brewery, and the Pawsox stadium.	Oral	RISPP	Support noted.	

REQUESTED BY	PROJECT NAME	YEAR	TIP ID	TIP PROGRAM	MUNICIPALITY	REQUEST	COMMENTS	TYPE OF	REVIEWING/ EDITING ENTITY	RESPONSE	CHANGE
Ellen Waxman, Town Councilor, North Kingstown	Summer Service	2016	7109	Transit Operations	North Kingstown	Requests weekend passenger rail service at Wickford Junction.	Wickford Junction Train station is under utilized. How can we leverage the station to revitalize our economy and improve access to Southern Rhode Island and its beaches? It should be a transportation asset for non-work related commutes with weekend service all year. Attitude that rail is only for commuting is short sighted - weekend ridership could exceed weekday ridership. Page 309 - excited to see ID 7109, summer service; also pg 32 and 308. RIDOT staff informed that 7109 is not weekend service to Wickford Junction - will be ferry to Newport. Gave specific language changes to Chair.	Both Oral and Written	RIDOT	Prior to introducing weekend train service, focus should be on increasing the core weekday service first. Ridership data at Providence and along Connecticut's Shoreline East shows that weekend service typically attracts half the weekday ridership. Weekend service did not start at Providence until 8 years after the weekday service started in 1988. Also, Baltimore to Washington DC commuter rail did not introduce weekend service until last year, 25 years after weekday service began. Moving forward, we would look at event-based weekend service for next summer season as a way of introducing it and testing its potential ridership, which is the similar approach to the pilot ferry service this year.	
FHWA	Signage, Lighting Repair	2016	1116	Traffic Safety	Statewide	Amend description to read "This line item includes the repair of signing and lighting highway assets as part of systematic improvements."		Oral	RISPP		Text changed
FHWA	LTAP	2016- 2025	7809	Planning- Program Development		Funding should be \$300,000		Oral	RIDOT	Funding is shown both under LTAP and within the Planning project line.	
FHWA		2016		All tables		Retitle Program from "Bridge Maintenance" to "Bridge Preservation"		Oral	RISPP		Reference changed throughout the document
FHWA		2016		All tables		Retitle Program from "Traffic Safety Maintenance" to "Traffic Safety"		Oral	RISPP		Reference changed throughout the document

REQUESTED BY	PROJECT NAME	YEAR	TIP ID	TIP PROGRAM	MUNICIPALITY	REQUEST	COMMENTS	TYPE OF COMMENT	REVIEWING/ EDITING ENTITY	RESPONSE	CHANGE
Friends of the William C. O'Neill South County Bike Path	South County Bike Path Extension	2016-2020	5089	Transportation Alternatives Program	South Kingstown	Amend the project description to read, "Design and construction of the final segment of the William C. O'Neill (South County Bike Path) to Narragansett Town Beach using an offroad route through Canonchet Farm."	On- and off-road alternatives for the bike path extension have already been evaluated. The description given creates an opening for another round of delay. After a presentation to the Town Council on December 7, 2015, which described seven possible routes for the path extension, the Town Council voted to maintain its earlier recommendation that the bike path be completed using an off-road route through Canonchet Farm. The \$1.62 million in FY 2017 and FY 2018 should be used for design and permitting of the selected route.	Written	RIDOT	Suggest that language be modified to insure that if there are permitting problems with the off-road route chosen, due to environmental issues, the project could still move forward. Otherwise, the change in description is appropriate.	Amend the project description to read, "Design and construction of the final segment of the William C. O'Neill (South County Bike Path) to Narragansett Town Beach using a permittable offroad route through Canonchet Farm".
Friends of the William C. O'Neill South County Bike Path	South County Bike Path Extension	2016- 2020	5089	Transportation Alternatives Program	South Kingstown	Change the title of the project to, "South County Bike Path Completion."	This title is more indicative of the work to be done.	Written	RIDOT	This would be an acceptable title change.	Text changed
FTA	Pawtucket/Central Falls Train Station	2016- 2020	5011	Transit Capital - RIDOT	Pawtucket/ Central Falls	This project is ineligible for 5337 funds as it is a new station. The funding source should be corrected to an eligible federal program or to state funds.		E-mail	RIDOT	FTA 5337 funding will be removed from this line item	Table updated.

REQUESTED BY	PROJECT NAME	YEAR	TIP ID	TIP PROGRAM	MUNICIPALITY	REQUEST	COMMENTS	TYPE OF COMMENT	REVIEWING/ EDITING ENTITY	RESPONSE	CHANGE
Grant Dulgarian, Ecology Action for RI	Enhanced Transit Corridor	2016-2020	5184		Providence	Run a pilot bus route along the proposed corridor before committing \$17 million to the project.	Combine Routes 6 and 49 on the proposed corridor, do a lot of promotion and see what kind of ridership we get, before we do in the ground investments, we need data before we make investments.	Oral	RIPTA	The DTC will be served by several routes that currently connect to downtown Providence at Kennedy Plaza but will drastically improve the connection between the northern (Providence Station) and southern end of downtown (RI Hospital) by extending several of these routes to continue all the way down to the southern hub. The extension of service on these routes will create a transit corridor with an average headway for service of five minutes, improving connections between one of RI's largest employers (RI Hospital) and the state's largest regional connection (Providence Station). The DTC will provide a one-seat ride to Prov Station for many RI residents. In summary, six routes will serve the DTC. Routes 1 and 3 currently operate through this corridor and will require no modification to serve the route. Routes 51, 58, and 72 will be extended to provide service directly to RI Hospital. Route 6 will be modified slightly to serve Dudley St.	
Grant Dulgarian, Ecology Action for RI	6/10 Project	2016, 2019- 2024	9500	6/10 Project	Providence	\$800 million is too much for the project, and more needs to be done to determine the actual problem and potential solutions.	\$800 million is amazing - need to sit down and try to determine what makes sense. Would like to see some data. Continual traffic jam at 6-10/I-95. Look at data from before it was constructed. Look at data on Union Ave bridge - before, during and after bridge replacement. Might inform us about what we should be looking at for 6-10.	Oral	RIDOT	RIDOT will be completeing NEPA, Conceputal Design, and Preliminary Engineering for the Route 6/10 Project. During this time alternatives will be evaluated and additional data will be collected and analyzed including an examination of historical data.	

REQUESTED BY	PROJECT NAME	YEAR	TIP ID	TIP PROGRAM	MUNICIPALITY	REQUEST	COMMENTS	TYPE OF COMMENT	REVIEWING/ EDITING ENTITY	RESPONSE	CHANGE
Grant Dulgarian, Ecology Action for RI	GARVEE Bonds	2016			Statewide	Troubled by additional borrowing through GARVEE bonds.	Did GARVEE decade and a half ago. Governor Chafee implemented pay as you go, but now the state needs to borrow money again. How much can we borrow over what period of time? Troubled by all the borrowing. Stuff that is deteriorating, spend on that now, wait on things that are already deteriorated.	Oral	RIDOT	There are two types of borrowing: 1) GARVEE bonds and other project specific bonds, which are similar to the borrowing done for a mortgage or car - a large purchase and 2) borrowing to match the Federal program, which is like paying your utility or grocery bills on a credit card. It is the second type of borrowing that was eliminated through the establishment of the Highway Maintenance Account (HMA). GARVEE borrowing proposed also has two components: first, the refunding of the existing bonds to allow investment of Federal funds into projects instead of debt service in FFY2016 through FFY2017, and, second, borrowing of an additional \$300 million against future Federal program funds. The new money will come with a 15 year term, and at historically low interest rates, will allow the state to maintain coverage ratios of more than 4x needed revenue.	
Joseph DiPasquale, Chair Town Council, Warren	Water Street Sidewalks and Streetscape	2016	5268	Transportation Alternatives	Warren	Glad it is programmed for the current year.		Both Oral and Written	RISPP	Support noted.	

REQUESTED BY	PROJECT NAME	YEAR	TIP ID	TIP PROGRAM	MUNICIPALITY	REQUEST	COMMENTS	TYPE OF COMMENT	REVIEWING/ EDITING ENTITY	RESPONSE	CHANGE
Justin Boyan	Bike Infrastructure	General comment			Providence	Encourage earlier funding for bike infrastructure that is not strictly recreational but transportation for people getting to work, shopping, etc.	Providence bicycle infrastructure deferred until 2023 - concerned, not very safe for bicyclists.	Oral	RIDOT	In the FFY2016 amendment, more than \$11 million is allocated to TAP projects, compared to the \$4.0 million annually allocated in the original FFY2013-FFY2016 TIP, as approved. However, the primary focus of the ten year TIP remains attaining a state of good repair: additional investments in many pipelines, including TAP, will be made in future years. In addition, this concern may be better addressed in relation to the FFY2017 to FFY2025 TIP. State systems have been viewed as a whole as part of the Ten Year Plan, instead of on a community by community basis, and not every project can be funded in the first few years.	
Lewis Dana, Jewelry District Condominium District	Providence River Dredging	Not in draft TIP			Providence	Reconsideration of dredging.		Oral	RIDOT	This project did not neatly fit into a specific category for TIP selection: it is a complex project which will likely require multiple funding sources to develop and complete. Furthermore, the ability to use FHWA funds for this project is currently subject to review. At this time, further discussion with stakeholders to determine potential approaches and funding for the project is necessary.	
Lisa Nolan, Executive Director Southeast Lighthouse Association	Southeast Lighthouse Museum Restoration	2016	5095	Transportation Alternatives	New Shoreham	In support of this project, which is shovel-ready and part of Amendment 7.		Both Oral and Written	RISPP	Support noted.	
Mayor Bill Murray, Cumberland	Marshall Avenue	Not in draft TIP			Cumberland	The city asks that the project be reconsidered for inclusion in the TIP.	Cumberland faces a lawsuit because of this issue. The project was submitted but not included in the draft TIP.	Oral	RIDOT	This project is not designated for inclusion in the FFY2016 amendment, but will be reviewed for potential inclusion in future TIP years.	
Mayor James Diossa, Central Falls	Pawtucket/Central Falls Train Station	2016- 2020	5011	Transit Capital - RIDOT	Central Falls, Pawtucket, Cumberland	Thanks TAC for considering the project.	The project is important to the city and the region.	Oral	RISPP	Support noted.	tinued on next page

REQUESTED BY	PROJECT NAME	YEAR	TIP ID	TIP PROGRAM	MUNICIPALITY	REQUEST	COMMENTS	TYPE OF COMMENT	REVIEWING/ EDITING ENTITY	RESPONSE	CHANGE
Michael DeLuca, Planning Director	Bonnet Point Road Causeway	Not in draft TIP			Narragansett	Reconsider Bonnet Shores Causeway - want to resubmit a "Plan B" for the project.	Submitted letter from Town Manager.	Both Oral and Written	RIDOT	RIDOT staff have reviewed this project, but it does not meet the asset management based criteria for TIP inclusion. The road is a Town road, and is not part of the National Highway System. In addition, there is concern that the revised estimate is low, given the scope and scale of the project.	
Michael DeLuca, Planning Director, Narragansett	Ocean Rd Phase 1 and 2	Not in draft TIP			Narragansett	Asks that the projects be reconsidered for inclusion in the TIP.	Improvements for sidewalks and amenities near Narragansett's ocean walk and Narragansett Towers. It woould offer a high return on investment.	Both Oral and Written	RISPP	The Ocean Road application was a mid-level priority of the Town's that was evaluated in the sub-committee process as a TAP project, where many different transportation needs compete for a decidedly finite amount of funding. Going forward, the Town should consider discussing the ADA related elements of the proposed project with RIDOT's ADA team to determine whether this work could be funded at a future point in time under ADA related funding.	
Peter Brassard, RI Assoc of RR Passengers	Pawtucket CF Commuter Rail/ Other Train Stations	2016- 2020	5011		Pawtucket, CF	Commend for inclusion. Ask to include an allocation for preliminary study for other infill train station locations, due to time involved in developing. Suggest that the TAC include multiple train station proposals concurrently.	Infill station has minimal added cost to the state because trains are already running by. Possible locations - Cranston, Olneyville, West Greenwich.	Oral	RIDOT	Staff acknowledges this comment. The FFY2017-FFY2025 Draft TIP includes project development for longer term projects such as in-fill stations.	

REQUESTED BY	PROJECT NAME	YEAR	TIP ID	TIP PROGRAM	MUNICIPALITY	REQUEST	COMMENTS	TYPE OF	REVIEWING/ EDITING ENTITY	RESPONSE	CHANGE
Peter McCLure, Planning and Zoning Committee, Jewelry District Association	Providence River Dredging	Not in draft TIP			Providence	Requests that the project be reconsidered for inclusion in the TIP.	Has impacts for the city and state because of events like WaterFire. The mud is a visible problem, and the river needs to be dredged.	Oral	RIDOT	This project did not neatly fit into a specific category for TIP selection: it is a complex project which will likely require multiple funding sources to develop and complete. Furthermore, the ability to use FHWA funds for this project is currently subject to review. At this time, further discussion with stakeholders to determine potential approaches and funding for the project is necessary.	
Peter Roberts	Tolls	Not in draft TIP			Portsmouth	Weight of the trucks not hurting the bridges, weight of the cars on the bridges much more than the trucks - not being taken care of. Deterioration has nothing to do with the trucks. Spending money on the wrong things.	Weight of the trucks not hurting the bridges, weight of the cars on the bridges much more than the trucks - not being taken care of. Deterioration has nothing to do with the trucks. Spending money on the wrong things.	Oral	RIDOT	Scientific studies have shown that one fully-loaded tractor trailer can do the damage of 9,600 passenger cars. The Ten Year Plan allocates funding to ensure that Rhode Island transportation infrastructure is brought into a state of good repair.	
Peter Roberts	Traffic Signals	Not in draft TIP			Portsmouth	Request light at Caution Hill, near assisted living facility and near Town hall.	Need a light at Caution Hill near assisted living facility, also at facility near Town Hall. Someone he talked to said no one would stop at the light. People get off the bus at the far side and can't get across the road.	Oral	RIDOT	A traffic control device (flasher, traffic signal, signs etc) falls under the jurisdiction of the State Traffic Commission, which is responsible for all traffic control devices on State roads. An elected official or Town representative could request such a device and it would be added to the STC agenda for consideration. If approved, it would be forwarded to RIDOT's traffic engineering section to be added to a design project.	
Rep Carol Hagen- McEntee, District 33	South County Bike Path Extension	2016- 2020	5089	Transportation Alternatives	Narragansett	Appreciates the inclusion of the project in the TIP.		Oral	RISPP	Support noted.	

REQUESTED BY	PROJECT NAME	YEAR	TIP ID	TIP PROGRAM	MUNICIPALITY	REQUEST	COMMENTS	TYPE OF COMMENT	REVIEWING/ EDITING ENTITY	RESPONSE	CHANGE
Rep Carole Hagan McEntee	Plan B for Bonnet Shores Causeway	Not in draft TIP			Narragansett	Reconsider Bonnet Shores Causeway - want to resubmit a "Plan B" for the project.	Substantially less. \$788k. Services 600 of 900+ households in Bonnet Shores. 930 bath houses and cabanas - 2-3k people a day to Bonnet Shores beach. Only access to beach club is causeway. Pond on either side, culverts between/ under road. Water level is very high. Need to dredge West Bray pond - not included. Getting a permit from CRMC, can dredge once a year. Causeway floods and no one can get through. Fire chief - to go around the causeway, 5-7 minutes longer. Federal aid highway, evacuation route. Reconsider and look at new plan - submitted amended application. Bonnet Shores beach club planning on putting a sewer line down causeway, timing perfect.	Oral	RIDOT	RIDOT staff have reviewed this project, but it does not meet the asset management based criteria for TIP inclusion. The road is a Town road, and is not part of the National Highway System. In addition, there is concern that the revised estimate is low, given the scope and scale of the project.	
Representative Carlos Tobon, District 15	Pawtucket/Central Falls Train Station	2016- 2020	5011	Transit Capital - RIDOT	Pawtucket, Central Falls, Cumberland	In support of the project.	The project would have significant positive impacts on the state. Important for economic development in Pawtucket and Central Falls.	Oral	RISPP	Support noted.	
RI Bike Coalition		General comment				Increase the percentage of funding that goes to TAP projects.	Needed to reverse the financially and environmentally unsustainable dependence on motor vehicle transportation.	Written	RIDOT	There are a number of components of robust transportation infrastructure. Unfortunately, we do not have unlimited resources: by the end of the Ten Year Plan, funding for Transportation Alternatives Program (TAP) projects will have increased significantly. In the FFY2016 amendment, specifically, more than \$11 million is dedicated to TAP projects, including bike infrastructure.	
RI Bike Coalition		General comment				Design all bridge and pavement projects as "complete streets".	If we want to build a transporation network in our state that makes people and jobs want to locate here, we cannot continue dismissing vulnerable road users as an aberration when we design our streets.	Written	RIDOT	The Department will continue to look at accomodating complete streets principles as much as possible, commensurate with the scope of work for each project and given budgetary, temporal, and physical constraints.	tinued on next page

								TYPE OF	REVIEWING/ EDITING		
REQUESTED BY	PROJECT NAME	YEAR	TIP ID	TIP PROGRAM	MUNICIPALITY	REQUEST	COMMENTS	COMMENT	ENTITY	RESPONSE	CHANGE
RI Bike Coalition		General				Include more bike projects, including the eight bike projects included in the previous TIP that were omitted from the draft, and the segment of the Blackstone River Bikeway through Central Falls that the RI Bike Coalition prioritized as "high" in their submission.		Written	RIDOT	The Transportation Advisory Committee (TAC) and its subcommittees reviewed all current and new TAP projects and ranked more than 55 projects for inclusion in the TIP. The bike projects not included did not rank highly compared to other bike projects and were a lower priority, either for the communities or based on subcommittee discussion.	
RIDOT	Projects Currently Under Construction	2016	1264	Pavement Capital	Statewide	Increase NHPP funding from \$5.44 to \$5.53	Revised project estimate.	Written	RISPP		Table updated
RIDOT	Projects Currently Under Construction	2016	1264	Pavement Capital	Statewide	Add gas tax funding of \$0.07	Revised project estimate.	Written	RISPP		Table updated
RIDOT	Projects Currently Under Construction	2016	1264	Pavement Capital	Statewide	Add RICAP (HIP) funding of \$5.97	Revised project estimate, switching between available funding sources.	Written	RISPP		Table updated
RIDOT	I-95 (US-1 to Eddy St)	2016	1269	Pavement Capital	Providence	Increase NHPP funding from \$0.05 to \$0.18	Revised project estimate.	Written	RISPP		Table updated
RIDOT	US-1 Commodore Perry Hwy	2016	1277	Pavement Capital	South Kingstown	Increase NHPP funding from \$0.07 to \$0.10	Revised project estimate.	Written	RISPP		Table updated
RIDOT	Rt 24 (Rt 114 to Hummocks Ave)	2016	1286	Pavement Capital	Portsmouth	Increase NHPP funding from \$0.07 to \$0.10	Revised project estimate.	Written	RISPP		Table updated
RIDOT	US 44 and Rt 100 Intersection	2016	1330	Pavement Capital	Glocester	Increase NHPP funding from \$0.30 to \$0.34	Revised project estimate.	Written	RISPP		Table updated
RIDOT	Two Mile Corner	2016	1356	Pavement Capital	Middletown	Decrease NHPP funding from \$3.50 to \$3.40	Revised project estimate.	Written	RISPP		Table updated
RIDOT	US-6 Harford Pike and Harford Ave (Danielson Pk to I-295)	2016	1393	Pavement Capital	Scituate, Johnston	Increase NHPP funding from \$0.20 to \$0.29	Revised project estimate.	Written	RISPP		Table updated

								TYPE OF	REVIEWING/ EDITING		
REQUESTED BY RIDOT	Improvements to Downtown Providence C-3	YEAR 2016	2002	Pavement Capital	Providence	Descrease NHPP funding from \$1.90 to \$1.10	Revised project estimate.	Written	RISPP	RESPONSE	Table updated
RIDOT	Rt 107, Main St (Rt 100 to Union Ave)	2016	2006	Pavement Capital	Burrillville	Decrease NHPP funding from \$2.40 to \$2.32	Revised project estimate.	Written	RISPP		Table updated
RIDOT	Rt 108, Kingston Rd & High St	2016	2007	Pavement Capital	South Kingstown	Increase NHPP funding from \$1.80 to \$2.20	Revised project estimate.	Written	RISPP		Table updated
RIDOT	Rt 138, East Main Rd & Park Ave	2016	2009	Pavement Capital	Portsmouth	Increase NHPP funding from \$0.09 to \$0.14	Revised project estimate.	Written	RISPP		Table updated
RIDOT	Rt 146 (I-95 to 6 Miles South of Sherman Ave)	2016	2010	Pavement Capital	Providence, North Providence, Lincoln	Increase NHPP funding from \$0.19 to \$0.26	Revised project estimate.	Written	RISPP		Table updated
RIDOT	Pawtucket/Central Falls Train Station	2016	5011	Transit Capital	Pawtucket	Increase FTA funding from \$2.80 to \$3.30	Revised project estimate and funding schedule.	Written	RISPP		Table updated
RIDOT	Pawtucket/Central Falls Train Station	2016	5011	Transit Capital	Pawtucket	Add gas tax funding of \$0.43	Revised project estimate and funding schedule.	Written	RISPP		Table updated
RIDOT	Pawtucket/Central Falls Train Station	2016- 2020	5011	Transit Capital	Pawtucket	Change project name to "Pawtucket Central Falls Transit Center"		Written	RISPP		Text changed
RIDOT	Woonasquatucket Ave (Fruit Hill Rd to US Rt 44)	2016	2014	Pavement Capital	Providence, North Providence	Decrease RICAP (HIP) funding from \$4.50 to \$4.30	Revised project estimate.	Written	RISPP		Table updated
RIDOT	Blackstone River Bikeway - Segment 8C	2016	5320	Transportation Alternatives Program	Woonsocket, North Smithfield	Add STBG funding of \$1.18	Switching between available funding sources. Use of STBG setaside funds (formerly TAP funds).	Written	RISPP		Table updated
RIDOT	Blackstone River Bikeway - Segment 8C	2016	5320	Transportation Alternatives Program	Woonsocket, North Smithfield	Decrease RIHMA funding from \$1.39 to \$0.21	Switching between available funding sources. Use of STBG setaside funds (formerly TAP funds).	Written	RISPP		Table updated
RIDOT	Trestle Trail - West Section - 2 Bridges	2016	9001	Transportation Alternatives Program	Coventry	Descrease RICAP (projects) funding from \$1.56 to \$1.39	Switching between funding sources.	Written	RISPP		Table updated
RIDOT	Trestle Trail - West Section - 2 Bridges	2016	9001	Transportation Alternatives Program	Coventry	Add earmark funding of \$0.17	Switching between funding sources.	Written	RISPP		Table updated

REQUESTED BY	PROJECT NAME	YEAR	TIP ID	TIP PROGRAM	MUNICIPALITY	REQUEST	COMMENTS	TYPE OF COMMENT	REVIEWING/ EDITING ENTITY	RESPONSE	CHANGE
RIDOT	State Traffic Commission - Pedestrian and Intersection Safety Improvements	2016	9610	Traffic Safety Capital	Statewide	Decrease STBG funding from \$1.60 to \$0.42	Switching between funding sources.	Written	RISPP		Table updated
RIDOT	State Traffic Commission - Pedestrian and Intersection Safety Improvements	2016	9610	Traffic Safety Capital	Statewide	Add RIHMA funding of \$1.18	Switching between funding sources.	Written	RISPP		Table updated
RIDOT	Main St (First Ave to Division St)	2016	5038	Pavement Capital	East Greenwich	Add new project with \$0.05 in NHPP funding	Meeting immediate needs of an area which is programmed in the FFY 17-25 STIP	Written	RIDOT	This project meets immediate needs of the project area, but with a smaller scope than the project proposed in the FFY 17-25 STIP. RIDOT is currently working with the Town to develop more accurate estimates based on a potentially expanded scope for the larger project, which will be included in the FFY 17-25 STIP.	Table updated
RIDOT, FHWA	Rt 102, Victory Hwy (Harkney Hill Rd to Old Plainfield Pk)	2016	2005	Pavement Capital	Coventry, Foster	Remove all funding - \$0.05 gas tax and \$5.60 RICAP (HIP)	Project has been completed. All funds previously authorized.	Written	RISPP		Table updated
Robert V. Russo, President, Johnston Town Council	Woonasquatucket River Greenway Extension through Johnston, from Cricket Field to Allendale Avenue	Not in draft TIP				Request that funding that had previously been designated for the project not be reallocated, and that this project be included in the TIP.	Earmark funding of \$1.5 million has been allocated to designing the next phase of this project. The Woonasquatucket River Watershed Council met with Town residents and reached a compromise on the location of the extension through Johnston. Over 700 Johnston residents have written letters or signed a petition indicating support for this project.	Written	RIDOT	This project was not intended for inclusion in the FFY2016 amendment and was not incorporated into the FFY2017 to FFY2025 STIP: the project was not a high priority, as established by the TAC and its subcommittees. In addition, concerns remained regarding the level of support from all municipal partners. RIDOT and the TAC may reexamine this project as future annual updates to the TIP are undertaken.	

REQUESTED BY	PROJECT NAME	YEAR	TIP ID	TIP PROGRAM	MUNICIPALITY	REQUEST	COMMENTS	TYPE OF	REVIEWING/ EDITING ENTITY	RESPONSE	CHANGE
Senator Daniel DaPonte, D. 14; Representative Katherine Kazarian, D. 63; Representative Gregg Amore, D. 65; Senator William J. Conley Jr., D. 18; Representative Helio Melo, D. 64	I-195 Interchange	Not in draft TIP			East Providence	Strong objection to not including the project in the draft TIP.	This project is curcial to the future success of East Providence.	Written	RIDOT	The Department and the City have engaged in discussions regarding public private partnership potential for this project, with potential for the City to take the lead and move the project forward. The Department is open to future discussions regarding ways to develop this project. At this time, the project was not included because of the emphasis on state of good repair in the current Ten Year Plan. Once strategic and targeted investments are made in existing structures to insure the viability of our transportation infrastructure into the future, additional projects with economic development significance must be considered.	
Senator Daniel DaPonte, D. 14; Representative Katherine Kazarian, D. 63; Representative Gregg Amore, D. 65; Senator William J. Conley Jr., D. 18; Representative Helio Melo, D. 64	Waterfront Drive	Not in draft TIP			East Providence	Strong objection to not including the project in the draft TIP.	This project is curcial to the future success of East Providence.	Written	RIDOT	At this time, the project was not included because of the emphasis on state of good repair in the current Ten Year Plan. Once strategic and targeted investments are made in existing structures to insure the viability of our transportation infrastructure into the future, additional projects with economic development significance must be considered.	

REQUESTED BY	PROJECT NAME	YEAR	TIP ID	TIP PROGRAM	MUNICIPALITY	REQUEST	COMMENTS	TYPE OF COMMENT	REVIEWING/ EDITING ENTITY	RESPONSE	CHANGE
Terry Duffy, Chairman of Bonnet Shores Land Trust	Bonnet Shores Causeway	Not in draft TIP				Reconsider Bonnet Shores Causeway - want to resubmit a "Plan B" for the project.	Reinforce Rep. McEntee's comments. Amended application removes some obstacles they had concerning the lesser reconstruction of the causeway. Stable construction plan. Window of 15-20 years. Not a long-term amelioration of the hazards - vehicular danger, particularly in the summer. 20 feet wide, no shoulder, pedestrians crossing, traffic in both directions. Serious hazard. Without dredging, the overtaxed and overloaded West Weig watershed will continue to flood. Only two roads in and out of BS, both subject to flooding with major rainfall.	Oral	RIDOT	RIDOT staff have reviewed this project, but it does not meet the asset management based criteria for TIP inclusion. The road is a Town road, and is not part of the National Highway System. In addition, there is concern that the revised estimate is low, given the scope and scale of the project.	

REQUESTED BY	PROJECT NAME	YEAR	TIP ID	TIP PROGRAM	MUNICIPALITY	REQUEST	COMMENTS	TYPE OF COMMENT	REVIEWING/ EDITING ENTITY	RESPONSE	CHANGE
onasquatucket iver Watershed ouncil	 	Not in draft TIP				Add this segment of the Woonasquatucket River Greenway to the 10-year TIP.	(1) For the first time in history, all the communities in the northwest part of the state are showing staunch support for extending the Greenway, as there are very few safe places to bike and walk in this quarter of RI. (2) RI has already invested significant funds on design and construction of this section of bike path. The WRWC and RIDOT completed major improvements to Cricket Firled in Johnston in 2015 using earmark funds for the Northwest Trail. RIDOT compelted and updated a preliminary design study for the next section of path using hundreds of thousands of dollars in earmark and state funding. (3) WRWC has in hand a proposal from an on-call design and engineering firm to move the project forward to the next step immediately. Other paths have been included in the TIP that both lack existing funds and preliminary desing. (4) Over 700 residents from Johnson signed a petition or wrote letters supporting the	Written	RIDOT	This project was not intended for inclusion in the FFY2016 amendment and was not incorporated into the FFY2017 to FFY2025 STIP: the project was not a high priority, as established by the TAC and its subcommittees. In addition, concerns remained regarding the level of support from all municipal partners. RIDOT and the TAC may reexamine this project as future annual updates to the TIP are undertaken.	

ATTACHMENT #1

FFY 2013-2016 STIP Amendment Requests:

- (1) Rhode Island Public Transit Authority
- (2) Rhode Island Department of Transportation



March 31, 2016

Jared Rhodes, Secretary State Planning Council One Capitol Hill Providence, RI 02908

Re: Request for TIP Amendment

Dear Mr. Rhodes:

I am writing on behalf of the Rhode Island Public Transit Authority to request a TIP Amendment adding two new categories to the FFY 2016 Transit program.

RIPTA seeks to amend the TIP to include the Downtown Providence Enhanced Transit Corridor project. This project will provide scheduled, frequent bus service through the heart of Downtown Providence along a 1.4-mile corridor, connecting some of Rhode Island's largest employment hubs and world-class institutions to the downtown core and adjacent neighborhoods. Service will be provided as frequently as every five minutes during peak hours.

Bus stops along the corridor will include a high level of passenger amenities including branding, bus shelters, seating, real time arrival information, increased signage, ticket vending machines for off-board fare payment, WiFi, and integrated bike-share amenities. New branding will make the route and the buses that serve it easily recognizable for passengers.

The total project cost is \$17 million, funded through a \$13 M federal TIGER grant and \$4 M in state RICAP and Highway Maintenance Account funds. It is anticipated that preliminary engineering work will begin in Fall 2016 and that the project will move to the final design phase in Spring 2017. Construction is anticipated to begin in Spring or Summer 2018.

The TIGER grant was awarded to the City of Providence with RIPTA named as the fiscal agent. Fiscal Constraint is maintained because local match for the project is identified from the RICAP program and Highway Maintenance Account. Note that although the funds will be granted in 2016 in accordance with Federal Transit Administration requirements, state match will be drawn down over several years as project costs are incurred.

In addition, RIPTA is requesting a one-time apportionment of \$54,066 of federal formula State of Good Repair High Intensity Bus program funding (Section 5337). These funds were generated from mileage associated with buses running through the East Side Bus Tunnel. Funds will be directed to repairs associated with programmed improvements

for the East Side Bus Tunnel. Fiscal constraint is maintained because RIPTA will use \$13,517 in operating budget funds for the required 20% match.

The Amendment is summarized as follows:

Line Item	TIP Category	Project	Activity	Old FY 2016 TIP Amount (Millions)	TIP		Cha	inge	Funding
Providence Enhanced Transit Corridor	Bus	Major Projects	Upgrades	N/A	\$	17.000	\$	17.000	Total
					\$	13.000	\$	13.000	TIGER
		7-			\$	4.000	\$	4.000	RICAP/HWM
East Side Bus Tunnel	Bus	Facilities, Passenger	Rehab/Ren ovation	N/A	\$	0.068	\$	0.068	Total
					\$	0.054	\$	0.054	FTA 5337 - HIB
				Α	\$	0.014	\$	0.014	RIPTA Operations

Please do not hesitate to contact me at 784-9500 x216 with any questions or concerns related to this proposed Amendment. Thank you for your continued assistance with the management of the TIP.

Sincerely,

Amy Pettine

Cinno

Executive Director, Planning



State of Rhode Island and Providence Plantations

Interoffice Memorandum

April 6, 2016

To:

Jared Rhodes, Chief

Rhode Island Statewide Planning Program

Department: Administration

From:

Meredith E. Brady

Acting Policy Directo

Department: Transportation

Subject:

Request for FFY2016 TIP Amendment

Background:

As part of the development of the RhodeWorks initiative and the shift to a ten-year State Transportation Improvement Program (STIP) from the current 4-year STIP, RIDOT developed a Ten Year Plan, which extended from FFY2016 through FFY2025. As a result, the first year of the Ten Year Plan overlapped with the last year of the current (FFY2013-FFY2016) STIP.

In order to align the Department's priorities and the integrated asset-management and performance-based focus that was used in developing the Ten Year Plan, RIDOT is requesting an amendment that replaces the former FFY2016 STIP program with a new FFY2016 STIP program. There are some items which carry forward into FFY2016, but comparing the two programs is particularly difficult for several reasons:

- Since the FFY2013-FFY2016 STIP was enacted, there have been TWO new federal transportation authorizations: MAP-21 (Moving Ahead for Progress in the 21st Century), which was passed just before the STIP was adopted, and the FAST (Fixing America's Surface Transportation) Act, which passed in December 2015. Both of these authorizations changed funding categories, developed performance and asset management requirements, and set specific national priorities. The proposed FFY2016 STIP amendment allows RIDOT to accurately portray the use of funds from specific pools and brings us closer to conforming to a range of federal requirements and goals.
- In addition to changing requirements, the FAST Act provided slightly less than a 3% average annual increase over the five years from FFY2016 through FFY2020, or approximately \$20

- million more per year. In FFY2016, the increase is only \$5 million, but the revised program accounts for both the increase in funding and new or redefined categories.
- At the state level, there were a number of changes since September 2012, not least of which was the creation of the Highway Maintenance Account (HMA) and its subsequent funding through license and registration fees; the indexing of the gas tax; a shift of gas tax to the Rhode Island Turnpike and Bridge Authority (RITBA); and other General Assembly initiatives geared toward providing a more sustainable funding source for transportation operations and infrastructure in Rhode Island.
- In February 2016, the General Assembly enacted the RhodeWorks initiative, which allows for tolling of tractor trailers to help pay for the reconstruction, replacement, and maintenance of specific bridges on high-volume corridors throughout the state. RhodeWorks will bring future toll revenue, which is shown in the FY2017-FY2025 proposed STIP, but the legislation also allowed for the refinancing of existing Grant Anticipation Revenue Vehicle (GARVEE) debt and the issuance of \$300 million in new GARVEE proceeds (backed by the increased federal revenue from the FAST Act). This FY2016 STIP amendment accounts for both the refinancing of the existing GARVEE debt (which reduces FY2016 debt service payments) and the issuance of the new GARVEE in FY2016.
- RIDOT has undertaken an unprecedented reorganization in 2015 and 2016: the new pipelines, or programs, coincide with organizational changes and a move toward a project management approach to delivering concrete results.
- RIDOT is now displaying all maintenance and operating costs as part of the STIP, along with all state funding sources, in order to be more transparent and provide more accurate information.

Fiscal Constraint:

The attached table shows the sources and uses and demonstrates fiscal constraint for FFY2016 as part of the proposed amendment. The current, adopted FFY2013-FFY2016 STIP shows a bottom line of \$304 million in revenues and expenditures for FFY2016 (including the December 2015 Travel Plaza amendment). The proposed FFY2016 amendment shows a bottom line of \$763 million in revenues and expenditures. The difference of \$459 million between the two programs is primarily driven by the changes in state transportation infrastructure and maintenance funding.

- 1. State funding sources increase from just \$41 million in the adopted FFY2013 to FFY2016 STIP to more than \$528 million, an increase of \$487 million.
- 2. Of this \$487 million state revenue increase, approximately \$130 million is allocated to operating and maintenance expenditures, and is derived from gas tax in combination with the Highway Maintenance Account (HMA). These expenditures have always been part of RIDOT's operating budget, but the proposed FFY2016 amendment would show them in the STIP for the first time.
- 3. Of the remaining \$357 million in increased state revenue, \$300 million comes from the new GARVEE bonds, which RIDOT expects to have issued in the late summer. Nearly \$200 million will be allocated to the Route 6/10 Interchange, although RIDOT does not expect immediate expenditure of the funds. The remaining \$100 million will allow the RhodeWorks program to advance repair, replacement, and preventative maintenance on bridges, saving nearly a billion dollars in the long-term.
- 4. The remaining increase in state sources includes the \$35 million transit hub bond, approved by the voters in November 2014; \$10 million in prior year project closeouts; More than \$6 million

in additional Rhode Island Capital Plan (RICAP) funds budgeted to RIDOT in FY2016 for capital projects; \$3 million in third party funds for the construction of the I-295 ramps in Johnston at Greenville Avenue; and \$3 million in unallocated bond funds, also allocated to the I-295 ramp project. [Note: unallocated bond funds are a limited source accrued through past accounting practices that fiscal staff in the General Assembly and budget office have determined is available for capital projects and should be spent down.]:

RIDOT hereby requests a major amendment to the FFY2013-2016 STIP to replace the current FFY2016 program with an updated FFY2016 program that reflects changes in state and federal funding, along with a realistic assessment of the way in which projects should be scheduled to meet asset management and performance-driven goals. None of the changes will reduce, nor otherwise impact, funds already committed as part of approved FFY2013-2016 STIP and total funding sources match total funding uses: fiscal constraint is maintained.

Please let us know if you require additional information regarding this request. Thank you for your assistance in this matter.

FFY2016 Funding Sources (in millions)

FFY2016 Funding Sources (in	millions)
Highway -State	FY2016
ISTF Fund	
Gas Tax	\$85.2
RICAP Funds	\$28.2
RI Highway Maintenance Account	\$53.1
RICAP For Projects	\$6.5
RICAP for Maintenance Facilities	\$4.5
Project Closeouts	\$10.0
IWAY Land Sales Proceeds	
GARVEE Bond Proceeds	\$300.0
Transit Hub Bond	\$35.0
Unallocated Bond Proceeds	\$3.0
Third Party Funding	\$3.0
Toll Bond Proceeds	
Toll Revenue	
Total RIDOT State Resources Available	\$528.5
	1
Highway - Federal	FY2016
Railway-Highway Crossings Program	
Highway Safety Improvement Program	\$17.5
Transportation Alternative Program	
National Highway Performance Program	\$123.2
CMAQ Program	\$10.7
Planning	\$6.4
Surface Transportation Block Grant Program	\$62.0
National Freight Program	\$6.4
TIGER Grant	\$9.0
Federal Budgetary Holdback	(\$6.2)
Total Federal Highway Funding Sources	\$229.0
Non-Highway Revenue	FY2016
NHTSA	\$3.0
FTA (Fixed Guideway)	\$2.8
Total Non-Highway Funding Sources	\$5.8
Total RIDOT Funding Sources	\$763.3

FFY2016 Funding Uses (in millions)	
Pipeline Summary	2016
Bridge Maintenance	11.7
Pavement Maintenance	8.7
Traffic Safety Maintenance	10.1
Drainage Maintenance	5.0
Maintenance Operations	40.8
Transit Operations - RIDOT	7.7
Toll Operations	0.0
Headquarters Operations	18.6
Subtotal	102,6
Debt Service	66.3
Passthroughs	7.9
Contingency - Inflation	1.7
Bridge Capital Program	184.4
Pavement Capital	56.0
Traffic Safety Capital Program	27.0
Drainage Capital Program	3.2
Transportation Alternatives	11.1
Planning - Program Development	14.7
Toll Capital	38.0
Maintenance Capital Program	4.5
Transit Capital Program - RIDOT	50.2
Subtotal	465.0
RT 6/10 Project	195.7
Subtotal	195.7
Total	763.3

ATTACHMENT #2

May 26, 2016 Public Hearing Notice:

- (1) English
- (2) Spanish

RHODE ISLAND STATE PLANNING COUNCIL One Capitol Hill Providence, RI 02908-5870

NOTICE OF PUBLIC HEARINGS

State of Rhode Island

FFY 2017-2025 Draft State Transportation Improvement Program and

Amendment #7 to the

FFY 2013-2016 State Transportation Improvement Program

The Rhode Island State Planning Council will conduct <u>two (2) public hearings</u>. These hearings will be held to accept comments on the FFY 2017-2025 Draft State Transportation Improvement Program (STIP) and Amendment #7 to the FFY 2013-2016 STIP.

Opportunity for Public Comment - FFY 2017 - 2025 Draft STIP

The State Planning Council is developing the State Transportation Improvement Program for federal fiscal years 2017-2025. The STIP is a nine-year program which includes Bridge Capital, Bridge Maintenance, Debt Service, Contingency-Inflation, Drainage Capital, Drainage Maintenance, Headquarters Operations, Maintenance Capital, Maintenance Operations, Pavement Capital, Pavement Maintenance, Planning - Program Development, Toll Operations, Traffic Safety Capital, Traffic Safety Maintenance, Transit Capital (RIPTA & RIDOT), Transit Operations (RIPTA & RIDOT), Other Transit Initiatives (RIPTA), Route 6/10, and Transportation Alternatives projects that are eligible to receive federal funding. The TIP must be updated at a minimum of every (4) years in accordance with federal requirements and the State Planning Council's Rules of Procedure and the first four years of the STIP (FFY 2017-FFY 2020) must be fiscally constrained. This STIP update included a full solicitation of new projects from Rhode Island state agencies, municipalities, organizations, and individuals. These projects were reviewed by subcommittees of the State Planning Council's Transportation Advisory Committee, Rhode Island Department of Transportation, and Rhode Island Public Transit Authority staff. Recommendations were incorporated into the full draft FFY 2017-2025 STIP document. A complete description of the STIP development process is outlined in the draft STIP document. The public comment period for this document begins on April 25, 2016, includes the two (2) public hearings outlined below, and closes on June 26, 2016. All comments on the draft FFY 2017-2025 STIP must be received by June 26, 2016.

The draft FFY 2017-2025 STIP is available for review online at http://www.planning.ri.gov/statewideplanning/transportation/tip.php or at the R.I. Statewide Planning Program, One Capitol Hill, 3rd floor, Providence, RI between 8:30 a.m. and 4:00 p.m., Monday through Friday.

Opportunity for Public Comment - Amendment #7 to the FFY 2013 - 2016 STIP

Amendment # 7 is being proposed to the FFY 2013-2016 STIP for the State of Rhode Island, as adopted by the State Planning Council on July 12, 2012. The amendment has been requested by the Rhode Island Department of Transportation and the Rhode Island Public Transit Authority. This proposed TIP amendment realigns the FFY 2016 projects of the STIP with additional available state and federal funding sources and with RIDOT's Ten Year Strategic Plan (FFY 2016 to FFY 2025). In addition, this amendment includes new transit and highway projects not included in the FFY 2013-2016 STIP. This amendment will affect all programs of the STIP. The public comment period for this amendment begins on April 25, 2016, includes the two (2) public hearings outlined below, and closes at the conclusion of the second public hearing on May 26, 2016. All comments on Amendment #7 to the FFY 2013-2016 STIP must be received by the close of the hearing on May 26, 2016.

The proposed amendment is available for review online at http://www.planning.ri.gov/statewideplanning/transportation/tip.php or at the R.I. Statewide Planning Program, One Capitol Hill, 3rd floor, Providence, RI between 8:30 a.m. and 4:00 p.m., Monday through Friday.

Informational presentations and formal public hearings for both FFY 2017 – 2025 Draft STIP and Amendment #7 to the FFY 2013 – 2016 STIP will be held:

Thursday, May 26, 2016 at 2:00 p.m.

Department of Administration William E. Powers Building Conference Room A, 2nd Floor One Capitol Hill, Providence, RI Thursday, May 26, 2016 at 6:30 p.m.

Department of Administration William E. Powers Building Conference Room A, 2nd Floor One Capitol Hill, Providence, RI

Each public hearing will include the same informational presentation. All persons may present their views on the draft FFY 2017-2025 STIP or Amendment #7 to the FFY 2013-2016 STIP documents in person, through a representative, or by filing a written statement with the Secretary of the State Planning Council. Written statements may be submitted at the hearings noted above or mailed to Jared L. Rhodes, Secretary (Acting), Rhode Island State Planning Council, One Capitol Hill, Providence, RI 02908.

This meeting place is accessible to individuals with disabilities. Any individual requiring a reasonable accommodation in order to participate in this meeting should contact Thomas Mannock, Ph.D at 401-222-6377 (voice) or #711 (R.I. Relay) 5 business days in advance of the meeting. Any individual requiring the services of an interpreter to participate in this meeting should contact Michael Moan at 222-1236 (voice) at least five (5) business days prior to the meeting. Any individual requiring the services of a spoken language interpreter to participate in this meeting should contact Michael Moan at (401) 222-1236 (voice) at least five (5) business days prior to the meeting. Public transit schedule information for the public hearings is available from RIPTA at (401)781-9400 or www.ripta.com.

(signed) Jared L. Rhodes

Secretary (Acting), State Planning Council

CONSEJO DE PLANIFICACIÓN ESTATAL DE RHODE ISLAND One Capitol Hill Providence, RI 02908-5870

NOTIFICACIÓN DE AUDIENCIAS PÚBLICAS

Estado de Rhode Island.

FFY 2017-2025 Boceto del Programa de Mejora del Transporte Estatal

y

Enmienda #7 al

FFY 2013-2016 Programa de Mejora del Transporte Estatal

El Consejo de Planificación Estatal de Rhode Island realizará dos (2) audiencias públicas. Estas audiencias tendrán lugar con el fin de aceptar comentarios al FFY 2017-2025 Boceto del Programa de Mejora del Transporte Estatal (STIP, por sus siglas en inglés) y a la Enmienda #7 al FFY 2013-2016 STIP.

Oportunidad para comentarios del público - FFY 2017 – 2025 Boceto del STIP

El Consejo de Planificación Estatal está en proceso de desarrollar el Programa de Mejora del Transporte Estatal para los años fiscales 2017 a 2025. El STIP es un programa de nueve años que incluye capital para puentes, mantenimiento de puentes, servicio de deudas, contingencia - inflación, capital para drenaje, mantenimiento del sistema de drenaje, operaciones de la oficina central, capital para mantenimiento, operaciones de mantenimiento, capital para el pavimento, mantenimiento del pavimento, planificación - desarrollo de programas, operaciones de peaje, capital para la seguridad del tráfico, mantenimiento de la seguridad del tráfico, capital para el tránsito (RIPTA y RIDOT), operaciones de tránsito (RIPTA y RIDOT), otras iniciativas de tránsito (RIPTA), Ruta 6/10 y, proyectos de alternativas de transporte que cumplen con los requisitos necesarios para recibir financiamiento federal. Cada cuatro (4) años, como mínimo, se debe actualizar el TIP, de acuerdo a los requisitos federales y las Normas de Procedimiento del Consejo de Planificación Estatal, y los primeros cuatro años del STIP (FFY 2017 - FFY 2020) deben ser fiscalmente restringidos. La actualización al STIP incluyó una solicitud completa de proyectos nuevos a las agencias estatales, municipalidades, organizaciones e individuos de Rhode Island. Subcomités del Comité Consultivo del Transporte del Consejo de Planificación Estatal, el Departamento de Transporte de Rhode Island y personal de la Autoridad del Tránsito Público de Rhode Island. revisaron estos proyectos. Se incorporaron recomendaciones al documento de boceto completo FFY 2017-2025 STIP. El boceto del STIP resume una descripción completa del proceso de desarrollo del STIP. El período de comentarios del público sobre este documento comienza el 25 de abril de 2016, incluye las dos (2) audiencias públicas especificadas a continuación, y concluye el 26 de junio de 2016. Se deben recibir todos los comentarios al boceto FFY 2017-2025 STIP antes del 26 de junio de 2016.

El boceto FFY 2017-2025 STIP está disponible para su revisión en línea en http://www.planning.ri.gov/statewideplanning/transportation/tip.php o en el Programa de Planificación Estatal de R.I., One Capitol Hill, 3er piso, Providence, RI, entre las 8:30 a.m. y las 4:00 p.m. de lunes a viernes.

Oportunidad para comentarios del público - Enmienda #7 al FFY 2013 — 2016 STIP

Se propone la Enmienda #7 al FFY 2013 — 2016 STIP para el Estado de Rhode Island, tal y como la adoptó el Consejo de Planificación Estatal el 12 de julio de 2012. El Departamento de Transporte de Rhode Island y la

Autoridad del Transporte Público de Rhode Island solicitaron la enmienda. Esta enmienda propuesta al TIP realinea los proyectos FFY 2016 del STIP con fuentes de financiamiento estatales y federales adicionales disponibles y con el Plan Estratégico de Diez Años del RIDOT (FFY 2016 al FFY 2025). Adicionalmente, esta enmienda incluye nuevos proyectos de tránsito y autopistas que no estaban incluidas en el FFY 2013 – 2016 STIP. Esta enmienda afectará todos los programas del STIP. El período de comentarios del público sobre esta enmienda comienza el 25 de abril de 2016, incluye las dos (2) audiencias públicas especificadas a continuación, y concluye al culminar la segunda audiencia pública el 26 de mayo de 2016. Se deben recibir todos los comentarios sobre la Enmienda #7 al FFY 2013 – 2016 STIP al concluir la audiencia el 26 de mayo de 2016.

La enmienda propuesta está disponible para su revisión en línea en http://www.planning.ri.gov/statewideplanning/transportation/tip.php o en el Programa de Planificación Estatal de R.I., One Capitol Hill, 3rd floor, Providence, RI, entre las 8:30 a.m. y las 4:00 p.m. de lunes a viernes.

Las presentaciones informativas y las audiencias públicas formales tanto para el Boceto de STIP FFY 2017 – 2025 y la Enmienda #7 al FFY 2013 – 2016 STIP tendrán lugar el:

Jueves, 26 de mayo de 2016 a las 2:00 p.m.

Department of Administration William E. Powers Building Sala de Conferencias A, 2^{do} piso One Capitol Hill, Providence, RI Jueves, 26 de mayo de 2016 a las 6:30 p.m.

Department of Administration William E. Powers Building Sala de Conferencias A, 2^{do} piso One Capitol Hill, Providence, RI

Cada audiencia pública incluirá la misma presentación informativa. Todas las personas pueden presentar sus opiniones sobre el boceto al FFY 2017-2025 STIP o la Enmienda #7 FFY 2013-2016 STIP en persona, mediante un representante o mediante documento escrito presentado al Secretario del Consejo de Planificación Estatal. Se podrán presentar declaraciones escritas durante las audiencias antes mencionadas o se pueden enviar por correo a Jared L. Rhodes, Secretary (Acting), Rhode Island State Planning Council, One Capitol Hill, Providence, RI 02908.

Individuos con discapacidades pueden acceder el lugar de las audiencias. Cualquier individuo que necesite adaptación de acceso razonable para poder participar en esta reunión, deberá contactar a Thomas Mannock, Ph.D al -222-6377 (voz) o #711 (Relevo de R.I.) cinco días hábiles antes de la reunión. Cualquier individuo que requiera los servicios de intérprete para participar en esta reunión, debe contactar a Michael Moan al 222-1236 (voz) al menos cinco (5) días hábiles antes de la reunión. Cualquier individuo que requiera los servicios de intérprete de un idioma hablado para participar en esta reunión, debe contactar a Michael Moan al (401) 222-1236 (voz) al menos cinco (5) días hábiles antes de la reunión. La información sobre el horario del transporte público para acudir a las audiencias públicas se puede obtener de RIPTA llamando al (401) 781-9400 o en www.ripta.com.

(firmado) Jared L. Rhodes

Secretario (Interino), Consejo de Planificación Estatal

ATTACHMENT #3

7.1. T. G. T. W. Z. Z. T. W. Z.	
Written comments related to Amendment #7 to the FFY 2013-2016 STIP.	



A Citizen Advisory Group on Transportation Issues

> Karen Salvatore Founder & Consultant

> > Winston Stadig Co-Founder

Prarag Argawal, Associate Director Rhode Island State Planning Council One Capital Hill Providence, Rhode Island 02908

Dear Mr. Argawal,

May 23, 2016

Our organization takes this opportunity to compliment all involved in the arduous task to prepare the 580 page Transportation Improvement Plan. Certainly, a compliment to the municipalities and citizens who have had to decipher this document. Several concerns, which we describe as omissions, include the following.

If read correctly, there is no reference for commuter rail being extended in South County to Kingstown and Westerly. If our state participates in the national effort to reduce the dependency on petroleum, which involves the automobile, we must continue to extend our commuter rail. The attached letter which we have sent to our South County legislators as well as the South County Tourism Council Director, Myrna George, who also sent a letter to the Governor soliciting their leadership to achieve this goal. Meanwhile, Connecticut is working to extend their Shore Line Train to Rhode Island, and a third rail is presently being installed at the Kingston Station to assist in maintaining Acela efficiency. LETS NOT BE THE STATE THAT DROPS THE BALL TO ACHIEVE A NETWORK OF COMMUTER RAIL FROM NEW YORK TO BOSTON.

We understand the national concern for restoration of infrastructure. Economic development is also a powerful voice being heard in our state's planning objectives. Unfortunately building bike paths, a major contributor to our tourism industry is being ignored in this TIP document. Meanwhile Connecticut is soon to award a bike path contract which will bring the East Coast Greenway to our state line. Lets complete the Trestle Trail, our link to Connecticut. I have included an article which recently appeared in the Providence Journal regarding the national economic success of building bike and pedestrian paths.

Supposedly the defense of this omission of bike paths is lack of funding. Meanwhile, the \$17m Federal Tiger grant for the light rail project in Providence is now being reconfigured for a bus route. It is difficult to grasp how all of this money would be spent to construct only a "bus route". It would appear that major consultant contracts would be awarded to expedite this expenditure of dollars which seems to contradict the recent Providence Journal article about RIDOT's excessive consultant spending? Prioritizing infrastructure is understandable. Waste of money is no excuse for lack of dollars to build bike paths.

Please help Governor Raimondo work toward achieving her goals to expand a unique quality of life in our wonderful state. This is what attracts business to achieve job growth and also encourages our young people to stay in our state and become leaders in making Rhode Island a major player in the north-east.

Sincerely,

Bob Votava, Executive Director

DOT Watch, Inc.

Dot-Watch 481 Post Road Wakefield, Ri 02879 (401) 783-8886 CC:

Jack Reed, Senator
Sheldon Whitehouse, Senator
David Cicilline, Congressman
James Langevin, Congressman
Gina Raimondo, Governor
Peter Alviti, RIDOT Director
Janet Coit, RIDEM Director
Ed Achorn, Providence Journal



A Citizen Advisory Group on Transportation Issues

> Karen Salvatore Founder & Consultant

> > Winston Stadig Co-Founder

Dear South County State Senators, Representatives, and Town Managers,

Now that RIDOT has prepared their ten year transportation plan (approximately 480 pages), we have noticed that South County towns have not requested expanding commuter rail in this part of the state. However, there is a request for a Pawtucket train station.

In terms of priority, over the past decades, there has been movement to bring commuter rail south. First, the new airport station in Warwick, then the new Wickford station, and supposedly Kingstown and Westerly are next. Certainly are organization as well as Myrna George at the South County Tourism Council have contacted the Governor to bring the train south. However, with the re-birth of Pawtucket, they have campaigned for a stop in their city, unfortunately they don't have a building or funding for the project. This means many years before service could be in place.

Both Kingstown and Westerly have a station and are ready to accept service. Meanwhile, Connecticut is thinking about bringing the Shore Line Train up to the Rhode Island line. This would complete a network of commuter rail from Boston to New York City. In Kingstown, a third track is being constructed to allow the Acela to move more efficiently. Meanwhile there is important investment taking place in Westerly which is generating a loud drumbeat. Help bring commuter rail south to Kingstown and Westerly. Please contact the Governor and voice your concern, and have this put on the ten year plan.

Thank you.

Bob Votava, Executive Director

CC: Jack Reed, Senator
Sheldon Whitehouse, Senator
James Langevin, Congressman
David Cicilline, Congressman
Ed Achorn, Providence Journal

DOT Watch, Inc.

Dot-Watch 481 Post Road Wakefield, RI 02879 (401) 783-8886

Bike paths pay off for Rhode Island

conomic development is a top priority for most towns and cities. Though communities might like to attract a large company, they have discovered that bike and pedestrian paths are important economic generators for tourist dollars. In addition, these paths pay dividends by promoting exercise, good health, beautification and appreciation of the landscape.

One example is the former Flagler Rail Line, which once connected Miami to Key West, Fla. It was built to take people to the Key West ferry to Cuba. Hurricane damage ended the rail use and it was converted to an auto route. After new traffic bridges were built, some sections of the rail bridge sat abandoned until about a decade ago, when local officials recognized their potential for a bike path that would stimulate economic development. It is now in construction and will be the last south-bound leg of the East Coast Greenway, which starts in Calais, Maine, and connects major seaboard cities, including Providence.

Closer to home is Poughkeepsie, N.Y., where a two-track abandoned rail bridge over the Hudson River now serves pedestrians and cyclists. The bridge is called "Walk Across the Hudson," and it has boosted tourism. Philadelphia used a federal grant to build a \$17 million bike boardwalk over the Schuylkill River as part of the Schuylkill Banks River Trail. London is considering a multimillion-dollar floating walkway in the Thames.

Everybody, it seems, has heard of the High Line in New York City, an abandoned elevated freight rail viaduct that stood abandoned for many decades. Former Mayor Rudy Giuliani wanted to tear it down. Thanks to the wisdom of citizens, it was saved and jurned into a park. with Mayor Michael Bloomberg's support. It mimics an elevated train line in Paris that was converted into a park several decades ago, called the Promenade Plantee, which goes from the new opera house out to the Park Vincennes. It is a major tourist draw to a beautiful Parisian neighborhood.

Given the success of the High Line, a fourth section is now being completed that will take people to the Convention Center on 34th Street. This project has become

the second-highest tourist draw in the city. In addition, New York has just completed the \$61.8 million reconstruction of the elevated High Bridge, which once supported an aqueduct between Manhattan and the Bronx. This architectural gem sat abandoned for over four decades before local officials recognized that it could serve as a major economic generator as a pedestrian bike path connecting communities.

Here in Rhode Island, the William O'Neill South County Bike Path, which connects the Kingston Amtrak station to Wakefield (and soon the beaches in Narragansett). is a major economic development success story. In 1995, the project was suggested by state Sen. William O'Neill on the abandoned Narragansett Pier rail easement, and the state Department of Transportation used federal funds to build it. It is the town's most heavily used park and a major tourist draw.

Thanks to the leadership of former Gov. Lincoln Chafee and former DOT Director Michael Lewis, the old masonry Washington Bridge on Route 195 between Providence and East Providence has been restored and converted into a pedestrian bike path called the George Redman Linear Park. It was recently dedicated by Gov. Gina Raimondo and Janet Coit, director of the Department of Environmental Management, and named for a longtime environmental activist. Construction on the Providence Bike Pedestrian Bridge is scheduled to begin soon. That will be another success story for Rhode Island.

As state legislators fine-tune the recently unveiled 10-year transportation plan, they should prioritize bike path and pedestrian projects. Transportation dollars can generate economic development. Since Governor Raimondo is a cyclist, I hope she will take note of this economic generator that can improve the quality of life here in Rhode Island by building on our state's incredible

 Bob Votava (bobvotava@mac. com) is a retired architect who worked in the New York mayor's Office of Development. He is chairman of the Friends of the William C. O'Neill South County Bike Path.



Her Excellency the Governor of Rhode Island Gina Raimondo State House, Room 224, 82 Smith Street Providence, Rhode Island 02903

Dear Governor Raimondo,

June 19, 2015

South County Tourism Council writes to encourage the expansion of a strong commuter rail service to Kingston and Westerly be included in the planning process as Rhode Island works to develop a ten year transportation plan. We assume that this is in the draft presently being reviewed since the third track design is moving forward which we are told includes a section in Kingston.

Passenger rail service on the eastern seaboard is the main economic generator for Amtrak. One reason for success is ensuring the frequency of trains. Hopefully, the MBTA being reviewed in Boston will bring opportunity of increased frequency to Rhode Island. Rail passenger service historically, has not been a profitable operation. Many would say, neither are roads which service the trucking industry at no charge even though trucks are the main generator of wear and tear on the roads. Neither South County visitors nor residents can enjoy an evening in Providence or Boston using rail service because trains are not running either frequently or late enough.

Wickford station was a major victory in reducing our dependency on our overburdened highways and byways throughout our state but more importantly, particularly, in South County.

The happy consequence of restoration at Kingston Station has provided 180,000 people use of the historic train station. The southern end of our state continues to grow and greet visitors. I implore you to prepare for the next twenty years of growth both to residents and visitors – view it as an imperative – we simply must provide alternative modes of transportation to our southern region. One former RI DOT Director opined: "There will be no more taking of land for new roads in South County."

Passenger rail use is increasing worldwide with the installation of new infrastructure. Let us seize the opportunity to unite our state from our northern border to southern border. Let us be forward thinking and take bold action in planning now. After all, it is up to us to write with vision and veracity our ten year transportation plan.

Thank you.

Sincerely,

Myrna George President & CEO

CC: DOT Director Alviti, Jr.
Senator Jack Reed
Senator Sheldon Whitehouse
Congressman James Langevin
Congressman David Cicilline

Charlestown

Coventry

East Greenwich

Exeter

Hopkinton

Narragansett

North Kingstown

Richmond

South Kingstown

West Greenwich

Westerly

From: Ellen Waxman, Town Councilor, North Kingstown

From: Five Main <fivemain@verizon.net>

Subject:

Date: May 26, 2016 5:47:43 PM EDT



As a member of the North Kingstown Town Council, I'm here to bring attention to Wickford Junction, one of Rhode Island's most significant transportation assets. Wickford Junction opened four years ago, and there is still no service on weekends.

on page 32 of this TIP draft

Summer Service

The state is anticipating the further development of limited season bus/rail/ferry services connecting major tourist attractions, recreational facilities and summer events along Narragansett Bay. Specific service locations include but are not limited to Wickford Junction and (list other locations). It is anticipated that initial start-up service would be limited at select locations but could be expanded based on demand and usage.

on page 309 funding tables

ID 7109 SUMMER SERVICE DESCRIPTION

This line item involves the start-up operations and further development of limited seasonal bus/rail/ferry services connecting major tourist attractions and recreational facilities along Narragansett Bay. Specific service locations include but are not limited to Wickford Junction and (list other locations). It is anticipated that the initial service in FY16 will be limited to weekends during the summer season at select locations, and depending upon usage and demand, could be expanded with additional locations and operations in subsequent years.

on page 308 funding tables

ID 7108 T-LINK BUS SERVICE

Proposed RIPTA bus service connecting RI's three commuter rail stations, Wickford Junction and (list other locations) that would supplement MBTA service gaps, in addition to possible linkages to connect other regions of the state to commuter rail, including but not limited to major tourist attractions, recreational facilities and summer events along Narragansett Bay, with an emphasis on weekend bus service to test the commuter rail market.

Summer is the time of year when people want to get out of the city and come to the seashore to relax and cool off. While visiting they will eat, shop and contribute to our economy. Let's act now and make it easy for people to visit Beautiful Southern Rhode Island!

Improve access to southern Rhode Island Improve access to Boston Improve access to TF Green Airport Improve access to South County Beaches Improve access to art and culture Add options for shopping Add options for dining out Reduce traffic congestion Reduce parking congestion Reduce pollution Preserve the environment

Improve health
Improve safety
Attract students
Attract seniors
Attract cyclists
Attract businesses
Generate jobs
Increase property values

The 2014 Rhode Island State Rail Plan that was published in December of 2013

6.1.1 SOUTH COUNTY COMMUTER RAIL PHASE I

The commuter rail station at Wickford Junction opened with MBTA commuter rail service in April 2012.

one of the goals of the overall transportation system in the State is to create an intermodal system with seamless transitions between modes with aligned schedules to reduce congestion and emissions along the State's highways.

add system capacity without expanding the road network, and attract economic development.

The current service to the InterLink and Wickford Junction does not operate on weekends and provides less frequent weekday service than MBTA service to Providence or within Massachusetts. Limited rail service between the two stations and Providence is provided on the weekdays, with two inbound trips and three outbound trips provided to and from Providence. Additional service is under consideration to fill the service gaps; however, any added service needs to be examined for coordination with Amtrak and freight operations, as capacity on the NEC is an issue.

May 24, 2016

Mr. Jared L. Rhodes Secretary (Acting) Rhode Island State Planning Council One Capitol Hill Providence, RI 02908

Dear Mr. Rhodes:

Re: Public Comment on ID 5089 SOUTH COUNTY BIKE PATH EXTENSION

This letter is in response to State of Rhode Island Transportation Improvement Program FY 2017-2025 Public Review Draft - April 25, 2016 as posted on the http://www.planning.ri.gov/ for public review and comment.

On behalf of the Friends of the William C. O'Neill South County Bike Path, we are commenting on:

ID 5089 SOUTH COUNTY BIKE PATH EXTENSION

on page 316 under Transportation Alternatives Program.

On January 7, 2016, we submitted a New Project Application for the FY2017-2025 Transportation Improvement Plan titled *Completion of the South County Bike via Canonchet Farm, Narragansett, R.I.* A similar application, though described with less detail, was included in the Town of Narragansett TIP submission as a High Priority. These two submissions followed a R.I. Department of Transportation presentation before the Narragansett Town Council on December 7, 2015 of:

FEASIBILITY STUDY
SOUTH COUNTY BIKE PATH - PHASE 4
CANONCHET FARM EXTENSION
NARRAGANSETT/SOUTH KINGSTOWN BICYCLE FACILITY
RHODE ISLAND CONTRACT NO. 89111

The study provided a thorough review of seven possible routes (both off-road and on-road) to complete the bike path. (A similar study was done in 2000.)

In its regular meeting immediately following the presentation the Narragansett Town Council voted to maintain its earlier recommendation that the bike path be completed using an off-road route through Canonchet Farm.

We are pleased to see that the work on the path completion is in the Highway Maintenance Account in the first four years of the plan.

However, the description of the project as "evaluation of on-road and off-road alternatives for the final segment of the William C. O'Neill (South County Bike Path) to Narragansett Town Beach" is not acceptable. The alternatives already been evaluated. Twice. The description creates an opening for another round of study and delay.

The \$1.62 million allocated for FY2017 and FY2018 should be used for design and permitting of the off-road route through Canonchet Farm. The project should be described accordingly to remove any ambiguity:

Design and construction of the final segment of the William C. O'Neill (South County Bike Path) to Narragansett Town Beach using an off-road route through Canonchet Farm.

Such a description would communicate readiness and commitment and be helpful in securing funding from other public and private sources.

We also recommend that the title of the project be changed to "South County Bike Path Completion," as the project is not to extend an already completed bike path, but to finish development of this valuable state transportation and recreation asset.

We realize that the title and project description may be holdovers from previous TIPs carried forward for convenience, but they should not stand.

Thank you for your consideration of these comments.

Sincerely,

Mossemary Smith

24 Castle Road

Narragansett, RI 02882

401 783-5344

dsmithmark@cox.net

Copies:

Bob Votava, Friends of the William C. O'Neill South County Bike Path

R.I. Legislators

Sen. Mark Gee, R.I. Senate District 35

Rep. Carol Hagan McEntee, R.I. House District 33

Sen. James Sheehan, R.I. Senate District 36

Sen. Susan Sosnowski, R.I. Senate District 37

Rep. Teresa Tanzi, R.I. House District 33

Town of Narragansett

Town Council

Jeffry Ceasrine, Acting Town Manager

Michael DeLuca, Director of Community Development

TOWN OF WARREN

TRANSPORTATION IMPROVEMENT PROGRAM: 2017-2025 / STATUS OF TOWN'S PRIORITY LIST

WARREN'S PRIORITY	PROJECT DESCRIPTION	TIMEFRAME DRAFT TIP	COMMENTS
1	Water Street Sidewalks & Streetscape	n/a	Included in 2016 – Thank you!
2	Main Street Curbs and Sidewalks	2023 & 2024	TIP description: Main St (Warren Bridge to Child) Resurfacing / Limited Sidewalk Replacement / Limited Handicapped Ramp Installation
		2019 & 2020	TIP description: Bristol (Washington St to Dyer Ave) includes Warren portion – Town line to Dyer – replace sidewalks
3	Market Street Curbs and Sidewalks	2023 & 2024	TIP description: Route 136, Market St, Kickemuit St, Metacom (Bristol Town Line to Mass. State Line) – Resurfacing / Limited Sidewalk Replacement / Limited Sidewalk Extension & Handicapped Ramp Installation
4	Belcher's Cove Bridge at Market St	2017-2025	Included in Bridge Group #15
5	East Bay Bike Path Extension	Split	Safe Routes to School Infrastructure for Hugh Cole and KMS (2016) Safe Route to School Final Design and Implementation (2017-2021) East Bay Bike Path Extension – Including "Broken Bridge" (2022)
6	Intersection Safety Improvements for Main St. at Market / Miller	2017	TIP description: Curbing / Signal Improvements / Geometric Improvements
7	Intersection Improvements to Metacom	Split 2016 & 2017	TIP description: Signal Upgrades & Left Turn Lanes
8	Resurfacing Vernon Street	2024 & 2025	TIP description: Vernon St from Rt. 114 to Rt. 136
9	South Warren Bridge at South Main St	2017-2025	Included in Bridge Group #15
10	Kickemuit River Bridge at Child St	2017-2025	Included in Bridge Group #15
11	Resurfacing Rt. 114, Warren Bridge to Child Street	See item #2 2023 & 2024	Incorporated with Sidewalks and Curbs
12	Resurfacing Rt. 136	See Item #3 2023 & 2024	Incorporated with Sidewalks and Curbs
13	Resurfacing Birch Swamp Road & Schoolhouse Road (Market to Long Ln)	2024 & 2025	



TIPID 1300 - MAIN STREET CURBS AND SIDEWALKS RT 114 / WARREN TOWN LINE TO DYER STREET (COMBINED WITH BRISTOL) FUNDED IN FY 2019-2020



- Located within SPG area for aging households
- Located within an area with a high concentration of disabled residents
- Many areas are not passable for those with disabilities
- Vital connection to the center of Town / services
- Sidewalk condition forces pedestrians into the street
- Sidewalks were programmed for completion with repaving that was completed several years ago
- Project has been in planning stages for a decade.





May, 2016 photos

MAIN STREET - BRISTOL TOWN LINE TO DYER ST



N

WARREN CONTACTS

Jan H. Reitsma
Interim Town Manager
jreitsma@townofwarren-ri.gov
401.245.7554

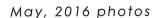


Kate Michaud
Town Planner
kmichaud@townofwarren-ri.gov
401.245.2469



TIPID 5269 - MAIN STREET CURBS AND SIDEWALKS RT 114 / WARREN BRIDGE TO CHILD STREET FUNDED IN FY 2023

- Located within Census Tract 305 / majority low and moderate income households
- Located within SPG area for Carless Households and Environmental Justice
- Within the SPG area containing a high percentage of disabled residents
- Non-ADA compliant crossings (curbs) and sidewalks
- Area of extreme importance for economic development
- Walkability and quality of experience is the key to the area's economic recovery
- High traffic area, well used RIPTA route, many pedestrians
- Area contains the Corliss Institute, churches and the American Tourister Mill redevelopment.
- Critical infrastructure need.





MAIN STREET - WARREN BRIDGE TO CHILD STREET




WARREN CONTACTS

Jan H. Reitsma
Interim Town Manager
jreitsma@townofwarren-ri.gov
401.245.7554





Kate Michaud
Town Planner
kmichaud@townofwarren-ri.gov
401.245.2469

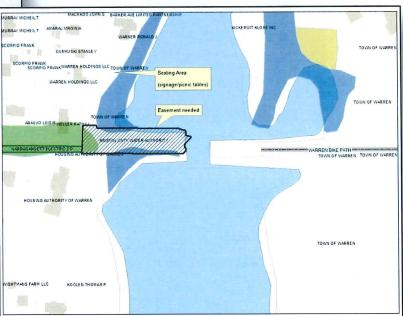


TIPID 5271 - WARREN BIKE PATH EXTENSION EAST BAY BIKE PATH TO KICKEMUIT RIVER BRIDGE (INCLUDES KICKEMUIT RIVER PEDESTRIAN / BIKE BRIDGE) FUNDED IN FY 2022

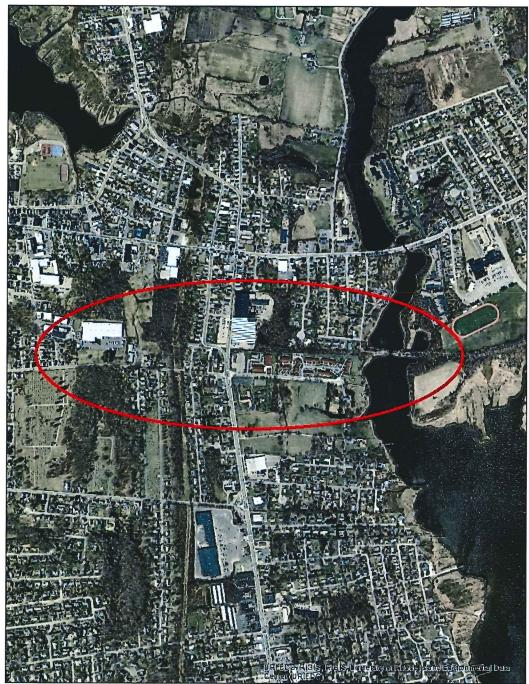
- First submitted by the Town as a project in 1993.
- Feasibility study completed in 1997.
- First segment construction completed in July, 2009.
- Completion will connect KMS and Hugh Cole School to the most densely populated areas of Town.
- Will connect eastern Warren to the East Bay Bike Path
 / Providence to Provincetown Bikeway
- Will divert bicycle traffic off of Child St / Route 103,
 which is not suitable for bike traffic.
- Study recently completed by RWU now is the time to act and move forward.







WARREN BIKE PATH EXTENSION




N

WARREN CONTACTS

Jan H. Reitsma
Interim Town Manager
jreitsma@townofwarren-ri.gov
401.245.7554



Kate Michaud
Town Planner
kmichaud@townofwarren-ri.gov
401.245.2469



TIPID 1409 - ROUTE 136, MARKET ST / KICKEMUIT ST /
METACOM AVE (BRISTOL T/L TO MASSACHUSETTS T/L)
ALSO, MARKET ST FROM RT 114 TO RT 136
FUNDED IN FY 2023-2025

- Identified by Statewide Planning in 2003 as an area in need of improvements.
- Metacom Ave Corridor Plan completed in 2012.
- Difficult to comment on a TIP project with such a large scope.
- The Town has received multiple complaints
 regarding safety and the lack of ADA compliance.
- Opportunity exists to work collaboratively with the
 Town to expedite and facilitate improvements.





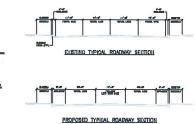
Metacom Avenue Corridor Plan

Warren, Rhode Island 2012













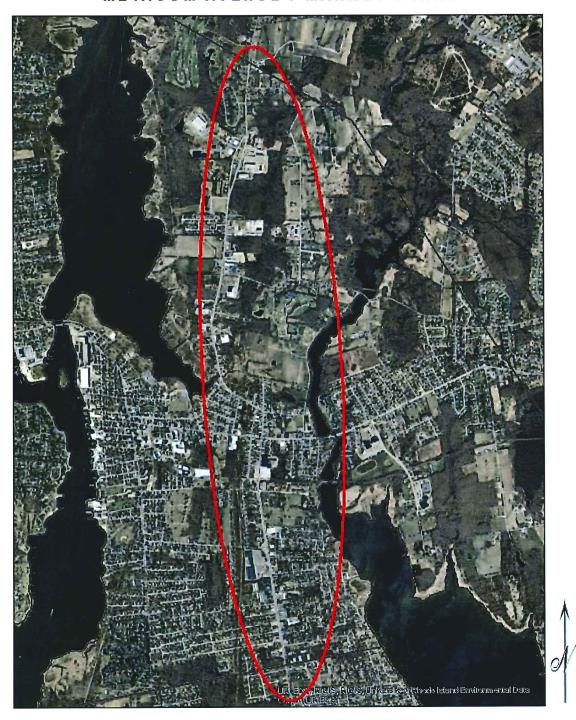
PROPOSED CONCEPT



METACOM AVENUE TWO-WAY LEFT TURN LANE CONCEPT WARREN, RHODE ISLAND

JANUARY 2011

METACOM AVENUE / MARKET STREET



WARREN CONTACTS

Jan H. Reitsma
Interim Town Manager
jreitsma@townofwarren-ri.gov
401.245.7554



Kate Michaud
Town Planner
kmichaud@townofwarren-ri.gov
401.245.2469

Southeast Lighthouse Foundation 122 Mohegan Trail PO Box 949 Block Island, RI 02807

May 26, 2016

Jared Rhodes, Secretary (Acting) Rhode Island Statewide Planning Council One Capital Hill Providence, RI 02908

Re: FFY2016 STIP Amendment #7

Dear Mr. Rhodes,

I am writing on behalf of the Block Island Southeast Lighthouse Foundation in support of the obligation of funding for the Southeast Lighthouse Museum Rehabilitation project in FY 2016 as provided for in Amendment #7 to the 2013-2016 State Transportation Improvement Program.

As requested by the RI Department of Transportation, the re-alignment of priorities and funding in this amendment will ensure that shovel-ready projects like the Southeast Lighthouse Rehabilitation will proceed in a timely and cost-effective manner.

We thank the Transportation Advisory Subcommittee members for our project's inclusion into Amendment #7 and strongly urge the Transportation Advisory Council to recommend its adoption to the RI State Planning Council at its upcoming meeting in June.

Sincerely,

Chia 7 Z

Lisa D Nolan

Executive Director



May 23, 2016

Jared L. Rhodes, Secretary RI State Planning Council One Capitol Hill Providence, RI 02908

RE: 2017 Transportation Improvement Program

Dear Mr. Rhodes:

I am writing to thank the State Planning Council's TIP Review Subcommittee for acknowledging the need for roadway infrastructure improvement in Narragansett by placing nine (9) projects on its draft 2017 - 2025 STIP list. The roads, bridges and bike path projected in your list are all worthy projects and notably in need of attention.

We are, however, dismayed at the omission of our two Ocean Road enhancement projects, Mettatuxet Road reconstruction and the Bonnet Point Road causeway replacement from the list. The relatively low-cost enhancements projected for the Ocean Road segment near the Town Beach would have had enormous bang-for-the-buck benefits in this primary tourist area for hundreds of thousands of visitors Narragansett receives annually from out of state. We ask that you reconsider these two requests.

The causeway reconstruction project would have the effect of ensuring the safety of over 600 households to evacuate the Bonnet Shores neighborhood in the event of a natural disaster. On this submittal we acknowledge that the high cost estimate makes it difficult to justify a complete removal and reconstruction. In response we have drafted a lower cost alternative that we hope the State Planning Council will consider as a short/medium term improvement. That application is attached to this letter and we ask that you review and consider placing the new Bonnet Point Road Causeway project request on the 2017 TIP program.

On behalf of the Town of Narragansett, I thank you for your consideration of our transportation needs. Please contact Michael DeLuca, Community Development Director at 782-0602, or via email at mdeluca@narragansettri.gov, should you or your staff need additional information.

Sincerely,

Jeffry Ceasrine

Acting Town Manager

New Project Application

Transportation Improvement Program



Contact Information Agency/Organization Town of Narragansett Contact Person Michael DeLuca Title Community Development Director Mailling Address 25 Fifth Avenue City Narragansett, RI _____ Zip Code ______2882 Phone <u>401-7</u>82-0602 _____ Email <u>mdeluca@</u>narragansettri.gov **Type of Project** select all that apply ☐ Bridge **✓** Pavement **V** Drainage Planning Transit **V** Bicycle ✓ Pedestrian Traffic ✓ Other Evacuation Route Transportation Enhancement **Project Description** Project Title Bonnet Point Road Causeway Rehabilitation - AMENDED APPLICATION Location by Street Name Bonnet Point Road Project Limits - From Allagash Trail To Dunes Road Please include an 8.5" x 11" map of the site, indicating project limits. Provide a brief description of the proposed project: PROJECT INFORMATION This section of road, a Federal Aid highway, is prone to periodic flooding and associated closures. Reclaiming and repaying of 1,850+/- feet of Bonnet Point Road between Allagash Trail and Dunes Road. Total reconstruction of an elevated structure has been eliminated for a limited repair and resurfacing project. This revised project will include planning, design, permitting, and the physical repair of the causeway road surface including installation of permeable geotextile and polypropylene geogrid base reinforcement over the subgrade, reclaimed granular subbase material, and four (4) inches of hot asphalt applied in two 2-inch layers. It will not increase the elevation or width of the roadway. The proposed funding will cover the estimated cost of design, permitting, and repair for the 0.35 mile section of Bonnet Point Road and associated dredging of the southeastern corner of Wesquage Pond that will serve to lower the water level and extend the life span of the new roadway surface. The element of the project to fund dredging of the sand delta in the southeast corner of Wesquage Pond is necessary to ensure the viability of this project. Successful dredging will result in a lowering of the pond elevation by 2-3 feet. The Bonnet Shores Fire District currently has a permit to dredge a channel of 300 feet into the pond to achieve this result. The cost of this dredging project is in the \$150,000 - \$200,000 range and is incorporated within the cost estimate shown on page 3. The Town requests this cost be considered as a part of the TIP project.

	Describe need for proposed project:
	This project is needed due to the age and condition of the existing causeway which was built in the early 20th century. Documents available through the Bonnet Shores Fire District indicate the original causeway was constructed of several thousand yards of unconsolidated fill. The make-up of that fill is unknown. This causeway provides one of only 2 roadways for access and egress of the Bonnet Shores neighborhood. Severe rain events in the recent past have resulted in numerous incidences of Wesquage Pond over-topping the roadway with flood waters. Town DPW has closed the causeway in numerous winters when the pond water has flooded over and frozen on the roadway surface making it unsafe for vehicular travel. This condition limits access to and from a large portion of Bonnet Shores serving upwards of 600 households. A re-constructed road will provide for improved regular and emergency access for this densely-populated neighborhood. The cost and effectiveness of adding fill to raise the causeway or build an elevated structure 4-6 feet higher has been determined to be cost prohibitive. This alternative proposal seeks funding to repair and repave the causeway to ensure its continued use for the next 10 - 20 years.
	Describe anticipated municipal or state transportation network or economic development benefits:
PROJECT INFORM	Over 600 of the 900+ households in Bonnet Shores rely on this road as their primary route to and from Boston Neck Road. As such it also serves as a primary evacuation route in the event of a hurricane. Added to this is the reliance placed on the causeway by the Bonnet Shores Beach Club, (BSBC). The BSBC has 930 cabanas in addition to a restaurant and other facilities that attract 2,000 - 3,000 visitors on a typical summer day. This facility is in the process of pursuing local and state permits to install a sewer force main to replace its current on-site sewerage treatment system. This commitment of funds along with the site's appraised value in excess of \$70 million for its tangible assets alone make the BSBC one of the major commercial entities in the Town.
	Is the project consistent with the local Comprehensive Plan? Ves No
	Is the project on the Federal Aid System? Ves No
	Is the project on the National Highway System? 🔲 Yes 🔽 No

a.
~
ш
\vdash

Evaluation Criteria

Please address the following topics as they relate to the project. Refer to "An Overview of TIP Guiding Principles" for more information. Submission **must not exceed** 2 pages, single-spaced, 12-point font.

- 1. Mobility Benefits
- 2. Cost Effectiveness
- 3. Economic Development

Chief Executive Officer's Signature

4. Environmental Impact

- 5. Supports Local and State Goals
- 6. Safety and Security
- 7. Equity

Project Estimates					
	ROW	Study	Design	Construction	Total
Estimated Project Costs	-0-	-0-	\$63,100	\$725,600	\$788,700
				Total Cost	\$788,700
		Amount	Requested thro	ugh TIP Process	\$788,700
Is there funding from othe	er sources comm	nitted to this pro	oject? 🗹 Yes	☐ No	
Source				是一种人	Amount
Town					TBD
Bonnet Shores Beach Cl	ub, Bonnet Shor	es Fire District		Ý.	TBD
				Total	TBD
Estimated date of constru	ction <u>2018</u>		1		
	()		lay 24, 2016	curate.	
	Is there funding from other Source Town Bonnet Shores Beach Classical Construction Applicant Certification	Is there funding from other sources communication Source Town Bonnet Shores Beach Club, Bonnet Shores Estimated date of construction 2018 Applicant Certification	Amount Is there funding from other sources committed to this pro Source Town Bonnet Shores Beach Club, Bonnet Shores Fire District Estimated date of construction 2018 Applicant Certification Journal of the Information provided on this application in the Information provided on the Informati	Estimated Project Costs -0- Amount Requested through Is there funding from other sources committed to this project? Yes Source Town Bonnet Shores Beach Club, Bonnet Shores Fire District Estimated date of construction 2018 Applicant Certification	Estimated Project Costs -0-

Date

NARRAGANSETT TIP PROJECT DESCRIPTIONS – EVALUATION CRITERIA

HIGH PRIORITY - BONNET POINT ROAD - CAUSEWAY REPAIR

Mobility Criteria

- Travelers served Bonnet Point Road serves as a minor arterial roadway carrying traffic between the outer Bonnet Shores Peninsula and Route 1A. While no traffic counts are available through RIDOT, Town staff estimates between 1,600 – 3,200 vehicle trips per day are generated by properties located in this area. This figure more than doubles in the summer when the Bonnet Shores Beach Club (BSBC) is open to its 900+ cabana owners.
- Planning staff estimates the ambient ADT to be 2,500 and the summer ADT to be 5,000.
- Modes This road carries a great deal of vehicular traffic. It also serves as a favorite bicycling and pedestrian route and should accommodate a wider multi-use curb lane.
- Transit mobility This area of Town supports a high percentage of elderly residents which create significant demand for special service buses (i.e., RIPTA/Flex).
- Walkability / Bikeability This roadway is currently less than 20 feet wide with no sidewalk or useable shoulder. A modest widening of the lane width would significantly improve conditions for bicycling. Addition of a sidewalk on at least one side of the road would enhance the pedestrian users safety and comfort significantly.
- Activity Centers With its 930 cabanas, in-ground pool and restaurant, the BSBC attracts thousands of people on a hot summer day. Without this improvement these beach goers and the 600+ households on the outer Bonnet peninsula would be relegated to a single access corridor on nearby Bonnet Shores Road.
- Connectivity This road segment is a key piece in the primary road loop road that serves Bonnet Shores'
 2,000 + residents.

Cost Effectiveness

- Capital Cost –Staff estimates 5,000 trips per day of summer traffic would directly benefit from this project. Using the figures noted above and estimating the lifespan of the causeway to be at least 15 years, the cost per person benefitted is very low; about \$10/ user. This figure does not address tourists and their guests renting in Bonnet Shores in the summer. It would be lowered even more when this population is calculated into the result.
- o Budget The project budget anticipates removal and replacement of the paved surface over a stabilized sub-base. This \$590,000 budget is considered efficient when the safety benefits are factored into the equation.
- o *Infrastructure efficiency* This roadway has served as a primary route to Bonnet Shores since the 1920's. The road base has deteriorated over time and would be exceedingly expensive to expand and elevate to address current standards and sea level rise.
- Complements other projects Construction of the elevated roadway would allow for placement of a sewer
 pipe within the structure to serve the BSBC, which is currently engaged in design and permitting for said
 facility.
- o Resiliency -

- Economic Development Impact

- Employment Centers & Opportunities Rebuilding the causeway will ensure ease of access to the BSBC which seasonally employs 100+ individuals.
- Movement of Goods Reconstruction of this road will significantly enhance the movement of goods. Along with Bonnet Shores Road, this road is an essential component of the primary roadway network serving Bonnet Shores

- Tourism This project will vastly improve tourist access to the BSBC and the Bonnet Shores neighborhood beach on Dunes Road along with the access trail to Bonnet Point which is a CRMC-designated right-of-way to the water.
- Urban Services Boundary This road is located within the USB.

- Environmental Impact

- Air Quality & Energy Conservation

 – Improved conditions will enhance use of this roadway by pedestrians
 and bikers, which will translate into a small reduction in vehicle miles travelled.
- Water Quality Dredging of the outlet channel in the SE corner of the pond will allow for more frequent flushing of the pond water therefore, reducing eutrophication and stagnation.
- Protect Natural Resources /Greenways This road will protect Wesquage Pond by eliminating the intrusion caused by the current causeway and including updated stormwater management components.

- Support to Local and State Goals

Priority –High (1 of 4)

- Comprehensive Plan This project will respond to the goal of improving and maintaining a safe convenient traffic circulation system and the goal to correct road deficiencies and improve traffic safety. (See Comprehensive Plan at page 90).
- State Transportation Plan This project addresses and implements the following goals and policies from Transportation 2035: B.2.d, B.3.a, D.1.b, D.1.d, D.2.a, D.2.d, D.2.f, ED.1.a, ED.2.h, ER.1.a, ER.2.f, ER.3.b, EN.1.b, En.2.d, EN.2.e, EN.2.f, EQ.1.a, EQ.2.b, H.1.b, H.2.b, LU.1.c, PE. 1.b, PE. 2.a, PE.2.c, PE.3.j, PL.2.g, S.1.b, S.1.c, S.2.c, S.3.q, S.4.h.
- Public Support This project was heard on December 7, 2015 and was supported by the public and the Town Council.

- Safety, Security & Tech

- Enhances Safety Project will replace a roadway that is past its useful life with a new stabilized road surface that will enhance safety for drivers, bikers and pedestrians.
- Public Safety & Emergency Response This roadway serves as one of only two immediate and direct routes for emergency response vehicles into and out of the Bonnet Shores district. Fire, EMS, & Police response is often diverted around this flooded-closed causeway resulting in delayed on scene emergency services and extended EMS patient transports to the hospital.
- Improves Evacuation Route In its current unreliable condition due to over-flooding, and/or ice coverage, there are many times when the road is closed to vehicular traffic. As a result, this roadway cannot be designated as a local evacuation route. Its replacement and associated channel dredging will improve public safety and dramatically enhance the evacuation routes for the Bonnet Shores residents and BSBC.
- Passenger safety This will improve safety for vehicle passengers and walkers by replacing the narrow, deteriorated surface with a new facility designed to 21st century standards. Biking safety will vastly improve.

Equity

Elderly and Disabled - This replaced roadway will enhance access to the transportation network for persons aged 65 and older and those with disabilities by ensuring that a safe, secure and well-constructed roadway is in place to serve daily and emergency travel needs.



MEMORANDUM

Date:

May 23, 2016

Job No.: 4511-2

To:

Michael DeLuca

lo:

Narragansett Director of Community Development

Cc:

From:

BETA Group, Inc.

Subject:

Bonnet Causeway – Reconstruction/Reinforcement Conceptual Plan & Cost Estimate

Project Summary Statement

In the spring of 2016, the Town of Narragansett submitted an application to the Rhode Island Department of Transportation (RIDOT) for Transportation Improvement Program (TIP) funding for the replacement of the Bonnet Shores Causeway, which carries Bonnet Point Road across and between two sections of Wesquage Pond. The initial approach contemplated by the Town was to convert the existing fill-supported causeway and roadway with an elevated bridge causeway between Allagash Trail to the north and the entrance to the Bonnet Shores Beach Club to the south. The initial comprehensive cost estimate for this project (design, permitting and construction) was \$15M; the funding request for that amount was rejected.

RIDOT, however, did indicate to the Town that it would be eligible to receive some level of TIP funding to be applied to a less comprehensive shorter-term project involving the roadway over the causeway. To that end, the Office of Community Development requested that the Department of Public Works, in conjunction with BETA, develop a conceptual plan and construction cost estimate for reconstructing and reinforcing the causeway section of Bonnet Shores Road.

Existing Conditions

The Bonnet Shores Causeway was constructed in the early 1920's over dumped/placed fill material across Wesquage Pond. It runs for \approx 1,850 feet between the Bonnet Shores Beach Club (BSBC) driveway to the south and Allagash Trail to the north, and carries Bonnet Point Road, an existing \approx 21-foot wide bituminous concrete roadway that provides access to the Bonnet Shores Beach Club and the Point section of Bonnet Shores further to the east. Bonnet Point Road is one of only two designated emergency evaluation routes from the Bonnet Shores neighborhood, and is therefore a critical element of the Town's road system.

The pavement structure of the roadway consists of approximately four (4) inches of bituminous concrete pavement over a variable-thickness sandy/gravelly granular base material; the subgrade consists of the original fill material used to construct the causeway. The causeway has two concrete culverts that connect the eastern and western sections of Wesquage Pond; they are intended to equalize the water elevations between both sections of the pond.

Wesquage Pond is a tidal pond, connected to Narragansett Bay by a natural breachway just east of the BSBC. There is an elevation control structure at the outlet from the breachway that is intended in part to maintain the levels of Wesquage Pond below the elevation of the causeway; however, in recent years the pond side of the breachway and the outlet control structure have been filled/buried by a significant volume of sediment, mostly from deposition of sand carried by tidal movement through the breachway. As a result, during even moderate storm events, water levels in the pond rise high enough to overtop and submerge the causeway, resulting in road closures and accelerated deterioration of the roadway structure.

Michael DeLuca Narragansett Director of Community Development May 23, 2016 Page 2 of 2

Proposed Project

The goal of the prospective reconstruction/reinforcement project is to "harden" the roadway across the causeway to be less susceptible to structural damage when the pond water surface elevations rise to or close to the roadway subgrade/subbase. This will be achieved by reclaiming the existing roadway pavement structure and reconstructing the road with permeable geotextile and polypropylene geogrid base reinforcement over the subgrade, reclaimed granular subbase material, and four inches of hot-mix asphalt (two inches base and two inches surface). The reconstruction shall not increase the footprint (width) of the roadway or causeway, nor shall it increase the elevation of the roadway or causeway.

It is anticipated that a separate comprehensive breachway maintenance project shall also be undertaken to alleviate, or at least moderate, the frequency and severity of Wesquage Pond surcharging and causeway flooding. The combination of the breachway maintenance project and hardening the causeway roadway will enhance the durability and life cycle of the road, which is a critical element of the Town's road system.

BSBC Participation

The BSBC is in the process of designing and permitting the installation of a seasonal sanitary sewer force main in the causeway from its property to the Town's Allagash Trail sanitary sewer pump station; this project was going to include full-width resurfacing of Bonnet Point Road along the sewer service installation area. However, in light of the potential causeway reconstruction project, the BSBC has agreed in principle to assist the Town with its project by providing the funds that would have been allocated for the resurfacing to the Town for use in the reconstruction/reinforcement project.

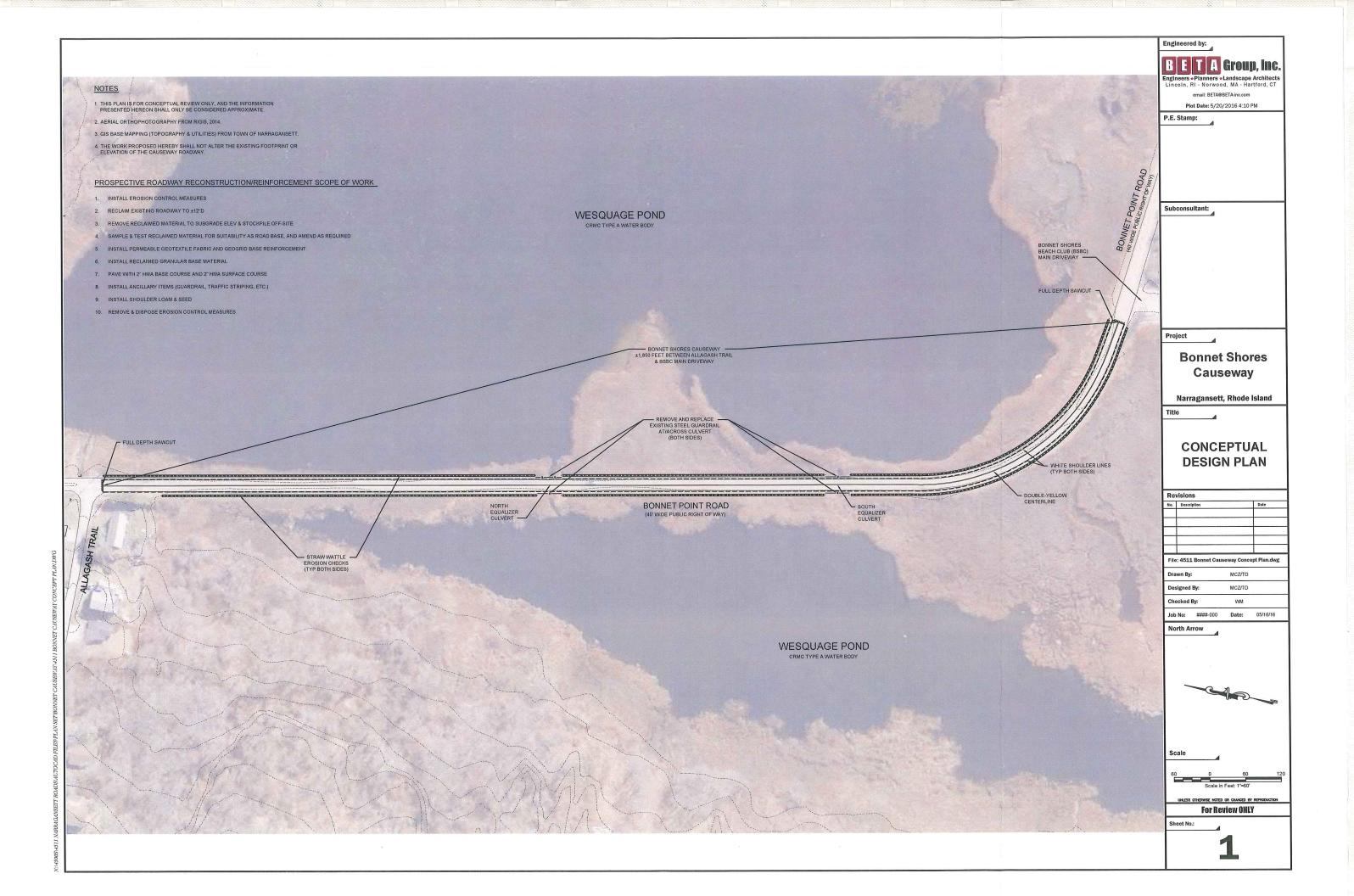
Budgetary Cost Estimate

A budgetary cost estimate for the proposed reconstruction of the causeway was prepared, based on existing information gathered from various sources. The estimate is attached hereto; the total project cost (including soft costs and construction costs) is approximately \$590,000.



BONNET SHORES CAUSEWAY RECONSTRUCTION & REINFORCEMENT Conceptual Budgetary Cost Estimate Sheet
VAY RECONSTRUCTION Budgetary Cost Estimat

Item #	RIDOT	RIDOT Item Code	Item Description	Unit	Quantity	Price	Item Cost
-	932	932.0200	Full-Depth Sawcut of Bituminous Pavement	되	50	\$3.00	\$150.00
	204	204 0100	Trimmina & Fine Gradina	SY	9,800	\$4.50	\$44,100.00
4 6	208	206.0201	Raled Hay Frosion Check Std. 9.1.0	47	3,380	\$6.00	\$20,280.00
0 4	406	406.0100		λS	4,300	\$2.00	\$8,600.00
4	202	202 0100	Unclassified / Earth Excavation	ζ	1,800	\$15.00	\$27,000.00
٥	A/N	A/N	Polypropylene Triaxial Geogrid Base Reinforcement	SΥ	4,250	\$6.00	\$25,500.00
	K/N	N/A	Non-Woven Permeable Geotextile Filter Fabric	SΥ	4,250	\$3.00	\$12,750.00
. 00	√×	N/N		Շ	1,000	\$15.00	\$15,000.00
6	401	401,2000	Class 12.5 HMA Base/Surface Course	TON	500	\$130.00	\$65,000.00
0	401	401 3000	Class 9.5 HMA Surface Course	TON	500	\$130.00	\$65,000.00
1	901	901.0101	Guardrail Steel Beam Single Face - Earth & Asphalt	H	164	\$50.00	\$8,200.00
12	101	1010104		λS	1,220	\$5.00	\$6,100.00
16	102	102 0102	Residential Seeding (Type 2)	λS	1,220	\$2.00	\$2,440.00
14	T20	T20 2006	6" Fnoxy Resin Traffic Markings - White	ᅬ	3,650	\$3.00	\$10,950.00
15	T20	i	16" Fooxy Resin Traffic Markings - Yellow	4	3,650	\$3.00	\$10,950.00
2 4		Ī	Water Quality BMP	EA	~	\$60,000.00	\$60,000.00
	N/A	N/A	Traffic Protection/Traffic Control	ALL	_	\$8,000.00	\$8,000.00
18	¥N ∀N	N/A	Testing of Materials and Methods	ALL	1	\$8,000.00	\$8,000.00
			Rounded Subtotal				\$398,100.00
			Mobilization (10%)				\$39,900.00
20			Subtotal w/Mobilization				\$438,000.00
			Contingency (20%)				\$87,600.00
			Rounded Total Construction Cost				\$525,600.00
			Soft Costs (Design & Permitting, 12%)				\$63,100.00
			Rounded Total Project Cost				\$588,700.00





May 26, 2016

To: Members of the Rhode Island Transportation Advisory Committee

From: Alex Krogh-Grabbe

Executive Director, Rhode Island Bicycle Coalition

Dear members of the TAC:

The RI Bicycle Coalition has been paying close attention as the 2017-2025 Transportation Improvement Plan has been in development, and we would like to provide comment as you consider the approval of the draft plan today.

The Bike Coalition was supportive of the RhodeWorks proposal because the resulting increase in funding for the Transportation Alternatives Program (TAP) was significant. However, this increase has still only resulted in *four* bike projects that are scheduled to be constructed in the next ten years: Blackstone River Bikeway Segments 8A, 8C, and 8B-1 (all in Woonsocket), and the two bridges (not even the paving) of the final section of the Trestle Trail in Coventry.

Furthermore, this plan's funding of bike and pedestrian infrastructure is even more out of step with usage than the national average. Nationally, 11.4% of all trips are taken by bike or by foot, 14.9% of all roadway fatalities are pedestrians & bicyclists, but only 2.1% of transportation funding goes to projects designed for these users. In our four-year TIP, only 1.9% of funding goes to TAP. We must increase that number if we want to reverse the financially and environmentally unsustainable dependence on motor vehicle transportation.

One reason the Bike Coalition nonetheless found it palatable to support RhodeWorks was that we expected that all of the bridge & paving projects

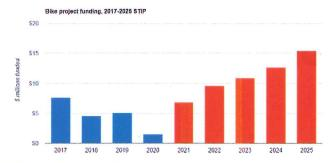
Disparity of Pedestrian and Bicycle Mode Share, Fatalities, and Funding

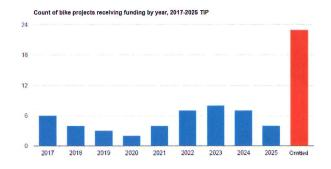


Sources: NHTS 2009, FARS 2009–2011, FHWA FMIS 2009–201

consuming the bulk of the funding would be constructed with complete streets in mind. If you're not familiar with the term, "complete streets" means streets that are built to be safe and comfortable for all road users, with the inclusion of sidewalks, bike lanes, and real transit accommodation in addition to basic motor vehicle striping. However, it is concerning to us that the phrase "complete streets" only appears twice in the draft TIP. If we want to build a transportation network in our state that makes people and jobs want to locate here, we cannot continue dismissing vulnerable road users as an aberration when we design our streets.

While the most obvious shovel-ready bike projects around the state, as well as several vital bike improvements in the City of Providence and on Aquidneck Island are present in the draft plan, beyond that we are disappointed with how statewide bike priorities were included or not included. Eight bike projects included in the previous TIP were completely omitted from this draft plan, and a critical segment of the Blackstone River Bikeway through Central Falls prioritized as "high" in our submission is also absent.





A few final notes about process:

- I know the Bike Coalition is not alone in frustration about the timetable forced on municipal and other
 submitters by the late release of RIDOT's recommendations last fall. That imbalance was too much like
 the historical practice of back-room decisions and token public meetings that RIDOT is known for. If the
 new RIDOT administration truly seeks to change those perceptions of the agency, that timetable must be
 more collaborative in the future.
- In this transition year to a ten-year TIP, there were a few confusions that are worth mentioning here. First, in subcommittees, a "low" prioritization was interpreted more like "do not recommend" than like an overflow "medium" prioritization. Had that interpretation been clearer before submissions were due, we would have submitted many more projects with "low" priority and upgraded all our "lows" to "mediums".
- In general, the subcommittee decision-making process could be made much more objective. In meetings I attended, prioritization was often made merely by members' statement of their personal priority, which usually met with no comment or at least unfamiliarity from other members. Perhaps greater education about the universe of potential projects before the decision-making meetings would help.

In sum, if we wish to increase the proportion of Rhode Islanders who get around by bike, we must stop treating this mode choice as an "alternative" and instead consider it an equally valid transportation decision. As Rhode Island is particularly vulnerable to climate change, it is our responsibility to change the conversation to encourage more sustainable transportation decisions such as bicycling. In the Transportation 2035 plan, we articulated a multimodal vision for the state. This TIP does not put us adequately on track for that vision, and we encourage future updates of the TIP to include a more fair funding allocation.

Thank you,

Alex Krogh-Grabbe

Executive Director, Rhode Island Bicycle Coalition.

					FFY 2016				
PTSID	TIP ID#	# Project	Pipeline	Year	Funding	Original	Add(Subtract)	Revised	Reason
0165X	2007	Rt 108, Kingston Rd & High St	Pavement	2016	NHPP	\$1.80	\$0.40	\$2.20	Revised Project Estimate.
0078U	2002	Improvements to Downtown Providence C-3	Pavement	2016	NHPP	\$1.90	(\$0.80)	\$1.10	Revised Project Estimate.
00796	1269	I-95 (US- 1 To Eddy St)	Pavement	2016	NHPP	\$0.05	\$0.13	\$0.18	Revised Project Estimate.
0173N	1277	US-1 Commodore Perry HWY	Pavement	2016	NHPP	\$0.07	\$0.03	\$0.10	Revised Project Estimate.
0081R	1286	Rt 24 (Rt 114 To Hummocks Ave)	Pavement	2016	NHPP	\$0.07	\$0.03	\$0.10	Revised Project Estimate.
0061A	1330	US 44 and Rt 100 Intersection	Pavement	2016	NHPP	\$0.30	\$0.04	\$0.34	Revised Project Estimate.
0173X	1393	_	, Pavement	2016	NHPP	\$0.20	\$0.09	\$0.29	Revised Project Estimate.
0076N	2006	Rt 107, Main St (Rt 100 to Union Ave)	Pavement	2016	NHPP	\$2.40	(\$0.0\$)	\$2.32	Revised Project Estimate.
0007C	2009	Rt 138, East Main Rd & Park Ave	Pavement	2016	NHPP	\$0.09	\$0.05	\$0.14	Revised Project Estimate.
0081W	2010	Rt 146 (I-95 to 6 Miles South of Serman Ave)	Pavement	2016	NHPP	\$0.19	\$0.07	\$0.26	Revised Project Estimate.
0007F	1356	Two Mile Corner	Pavement	2016	NHPP	\$3.50	(\$0.10)	\$3.40	Revised Project Estimate.
	New	Main St. in East Greenwich (First Ave to Division St)	Pavement	2016	NHPP	\$0.00	\$0.05	\$0.05	New Proposed Project.
	1264	Projects Currently Under Construction	Pavement	2016	NHPP	\$5.44	\$0.09	\$5.53	Revised Project Estimate.
0172Y	2002	Rt 102, Victory Hwy (Harkney Hill Rd to Old Plainfield Pk)	Pavement	2016	Gas Tax	\$0.50	(\$0.50)	\$0.00	Project has been completed. All funds previously authorized.
	1264	Projects Currently Under Construction	Pavement	2016	Gas Tax	\$0.00	\$0.07	\$0.07	Revised Project Estimate.
0172Y	2005	Rt 102, Victory Hwy (Harkney Hill Rd to Old Plainfield Pk)	Pavement	2016	RICAP (HIP)	\$5.60	(\$5.60)	\$0.00	Project has been completed. All funds previously authorized.
0172B	2014	Woonasquatucket Ave (Fruit Hill Rd to US Rt 44)	Pavement	2016	RICAP (HIP)	\$4.50	(\$0.20)	\$4.30	Revised Project Estimate.
Annual Land Control Control	1264	Projects Currently Under Construction	Pavement	2016	RICAP (HIP)	\$0.00	\$5.97	\$5.97	Revised Project Estimate. Switching Between Available Funding Sources.
		Total Pavement Pipeline				\$56.01	(\$0.26)	\$55.75	
	9610	State Traffic Commission - Dad and Inter Safety Imny	Traffic	2016	SGES	¢1 60	(\$1.10)	60.42	Cuitechine Debuses Cunding Courses
	0 0 0		T.266.	2010		00.00	(71.10)	7 7 7	Switching between ranging sources.
	OTOS		Iramic	9107	KIHIVIA	\$0.00	\$1.18	\$1.18	Switching Between Funding Sources.
		Total Traffic Safety Pipeline				\$27.00	\$0.00	\$27.00	
	5011	Pawtucket/Central Falls Train Station	Transit Capital	2016	FTA	\$2.80	\$0.50	\$3.30	Revised Project Estimate and Funding Schedule.
	5011	Pawtucket/Central Falls Train Station	Transit Capital	2016	Gas Tax	\$0.00	\$0.43	\$0.43	Revised Project Estimate and Funding Schedule.
		Total Transit Capital Pipeline				\$50.20	\$0.93	\$51.13	
	9001	Trestle Trail - West Section -2 Bridges	TAP	2016	RICAP (Projects)	\$1.56	(\$0.17)	\$1.39	Switching Between Available Funding Sources.
	9001	Trestle Trail - West Section -2 Bridges	TAP	2016	Earmark	\$0.00	\$0.17	\$0.17	Switching Between Available Funding Sources.
									Switching Between Available Funding Sources. Use of STPG Setaside Funds
	5320	Blackstone River Bikeway - Segment 8C	TAP	2016	STPG	\$0.00	\$1.18	\$1.18	(Formerly TAP funds). Switching Between Available Funding Sources. Use of STPG Setaside Funds
	5320	Blackstone River Bikeway - Segment 8C	TAP	2016	RIHMA	\$1.39	(\$1.18)	\$0.21	(Formerly TAP funds).
		Total TAP Pipeline				\$11.09	\$0.00	\$11.09	
				Total FFY	otal FFY 2016 Changes	\$144.30	\$0.67	\$144.97	
					0				

_	•
Ę	2
5	2
5	7
5	7
5	7
5	Y 20
e C	Y 20
e C	-Y 20
e C	FY 20
ne Ch	FY 20
me Ch	FFY 20
me Ch	FFY 2016
ame Ch	FFY 20
ame Ch	FFY 20
ame Ch	FFY 20
lame Ch	FFY 20
Name Ch	FFY 20
Name Ch	FFY 20
Name Ch	FFY 20
: Name Ch	FFY 20
t Name Ch	FFY 20
t Name Ch	FFY 20
ct Name Ch	FFY 20
ct Name Ch	FFY 20
ect Name Ch	FFY 20
ect Name Ch	FFY 20
ect Name Ch	FFY 20
Ject Name Ch	FFY 20
yect Name Ch	FFY 20
oject Name Ch	FFY 20
oject Name Ch	FFY 20
roject Name Ch	FFY 20
roject Name Ch	FFY 20
roject Name Ch	FFY 20
Project Name Ch	FFY 20
Project Name Changes to STIP	FFY 20
Project Name Ch	FFY 20

Pawtucket/Central Falls Transit Center	Transit	5011 Pawtucket/Central Falls Train Station
FFY Z016 Pipeline Project Name Revision	Pipeline	PTSID TIP ID#

				FFY 2016	
Funding Source	Year	Original	Original Add(Subtract) Revised	Revised	Reason
FTA (Fixed Guideway)	2016	\$3.43	\$0.50	\$3.93	\$3.93 Error: FY 2016 Did not receive the correct amount of FTA Funding available to RI.
Total FTA Funding		\$3.43	\$0.50	\$3.93	
SAFETEA-LU High Priority Projects 3677-5173	2016	\$0.00	\$0.17	\$0.17	\$0.17 Available Earmark Funds for Trestle Trail Project.
Total Earmark Funding		\$0.00	\$0.17	\$0.17	
Total FFY 2016 Funding Changes		\$3.43	\$0.67	\$0.67 \$4.10	

State of Rhode Island and Providence Plantations



Robert V. Russo Councilman District 4

Town of Johnston

May 23, 2016

2017-2025

Amendment #7 to the FFY 2013-2016 STIP



Tel: (401) 233-9099

Jared L. Rhodes
Secretary (Acting)
Rhode Island State Planning Council
One Capitol Hill
Providence, RI 02908

Dear Mr. Rhodes:

I am writing to show my support for the extension of the Woonasquatucket River Greenway through the Town of Johnston. Mayor Polisena asked that the Woonasquatucket River Watershed Council meet with a small group of residents at the end of Lyman Avenue and the Tyler Avenue area who were opposed to having the bike path go behind their homes on land that is owned by National Grid or go on road in front of their homes on Lyman Avenue due to various issues.

The WRWC reached a compromise with the residents where we will focus on completing the bike path off road from Cricket Field to Allendale Avenue and will continue on road in North Providence connecting Lyman Avenue with a *bridge* over the Woonasquatucket River. This *compromise* will provide access to the residents in North Providence and to commuters from RI College to downtown Providence.

Over 700 Johnston residents have written letters or signed a petition indicating that they are excited and support the continuation of the bike path into Smithfield. The Northwestern part of the state is lacking safe routes to bike, jog and walk. For the first time in history, there is support from all of the in the Northwestern towns to design the expansion of the Northwest Bike Path through the towns of Johnston, Smithfield, North Smithfield and Burrillville.

Earmark funding of 1.5 million dollars has been allocated to this effort to design this next phase. We are strongly requesting that the funding that is designated for this purpose, not be reallocated to another RIDOT project and that we move forward with the project as the money was intended.

Thank you for the consideration.

Very truly yours,

Robert V. Russo

President - Johnston Town Council



State of Chode Island and Providence Plantations General Assembly

May 26, 2016

VIA HAND DELIVERY

Rhode Island State Planning Council One Capitol Hill Providence, RI 02908-5870

To the Rhode Island State Planning Council:

It is with great frustration and disappointment that we hereby submit for the hearing record this letter strongly objecting to the FFY 2017-2025 Draft State Transportation Improvement Program (TIP), which is scheduled for public hearing today, Thursday, May 26, 2016.

The timeline set forth in the TIP for addressing projects we consider crucial to the future success of East Providence—such as Waterfront Drive, the I-195 Interchange, and the Extension of the Ten Mile River Greenway—is simply unsatisfactory to us and to the residents of East Providence whom we're honored to represent.

Even worse, the repaving of Pawtucket Avenue—a state managed roadway about which we've previously written to urge a priority status (see enclosure)—is not scheduled to occur for many years to come. Given this dreadful determination, we must ask with all sincerity: <u>Does the Draft TIP even</u> attempt to address the immediate and ongoing safety/vehicular concerns we've continued to raise to RIDOT and others, both in public and in private? It would seem that the answer is a resounding, "NO."

Kindly ensure this letter and enclosures are included as part of the formal hearing record today, Thursday, May 26th, <u>the scheduled timing of which is disappointing to all of us, as well as to our constituents—the vast majority of whom work for a living, and in any case should not be compelled to take time out of their busy schedules in order to voice their objection to such a blatantly flawed plan.</u>

As taxpayers, we all deserve better than this.

Sincerely,

Sen. Daniel Da Ponte

D. 14 (E. Providence)

Rep. Katherine S. Kazarian

D. 63 (E. Providence)

Rep. Gregg Amore D. 65 (E. Providence)

Sen. William J. Conley, Jr.

D. 18 (E. Providence, Pawtucket)

Rep. Helio Melo

D. 64 (E. Providence)

Encl. November 2, 2015 letter to DOT Director Alviti

December 18, 2015 response letter from DOT Director Alviti



State of Rhode Island and Providence Plantations General Assembly

November 2, 2015

Peter Alviti, Jr. P.E. Director, RI Department of Transportation Two Capitol Hill Providence, RI 02903

Dear Director Alviti.

As you are aware, the districts we represent cover substantial portions of East Providence. In recent months, each of us has been inundated with complaints regarding the deplorable condition of Pawtucket Avenue—a state managed roadway and the primary thoroughfare which residents must traverse to get from Point A- to-Point B in the City. In short, Pawtucket Ave. might otherwise be referred to as "Townie Highway."

In order to be responsive to our constituents' safety and vehicular concerns, we are writing to jointly and respectfully request that the Department provide us with a detailed update on RIDOT's plans for repairing and resurfacing Pawtucket Avenue in East Providence.

As state legislators, we certainly appreciate the overwhelming demand for improvement of our state's roadways. However, we must insist that a priority status for Pawtucket Ave, is truly warranted, due to the level of deterioration that both we and many, many city residents see and "feel" on a daily basis.

Thank you in advance for your timely consideration of this request. Please know that we will make ourselves available to further discuss this matter if you should have any concerns.

Sincerely Yours,

Senator Daniel Da Ponte D. 14 - East Providence

Representative Gregg Amore D. 65 - East Providence

Representative Katherine Kazarian

D. 63 - East Providence



OFFICE OF THE DIRECTOR

Department of Transportation Two Capitol Hill Providence, RI 02903

Office 401-222-2481 Fax 401-222-2086 www.dot.ri.gov

December 18, 2015

Senator Daniel DaPonte District 14 - East Providence State House Providence, Rhode Island 02903

Subject: Pavement Condition of Pawtucket Avenue (Route 103, Rout 114 and Route 1A)

From Willett Avenue (Route 103) to City of Pawtucket Schedule for Upcoming Repairs to Pawtucket Avenue

Honorable Senator DaPonte.

Thank you for the November 2, 2015 letter bringing attention to the pavement condition of Pawtucket Avenue in the City of East Providence. As you know, Pawtucket Avenue begins as Route 103 at the intersection with Willett Avenue and extends north to the border with the City of Pawtucket becoming partions of Route 114 and Route 1A along the way.

Using an asset management approach and with current funding levels, the Department has developed a 10 Year Paving Pipeline that utilizes an objective method (pavement condition, surface type and traffic volumes) to plan and schedule future resurfacing projects. Based on anticipated funding, the following table shows various sections of Pawtucket Avenue that are included in Roadworks program for resurfacing:

<u> Pegin</u>	End	Year to be Paved
Newport Ave (Rt 1A)	Beverage Hill Ave	2016
Warren Ave (US-6)	Taunton Ave (US-44)	2023
Bullocks Paint Ave	Wampangag Tr (Pt 114)	2024

The proposed 10 Year Plan can be accessed on our website. Comments on the proposed 10 Year Paving Pipeline may be submitted through the Division of Planning (www.planning.ri.gov), as this is the process for approval of all Federal funds. The condition of all State roads will be evaluated every year and the 10 Year Paving Pipeline will be updated as well. Should you have any questions or require additional information please contact me.

Peler V. Alviti, Jr., P.E.

Director

Rhode Island Department of Transportation



WOONASQUATUCKET RIVER WATERSHED COUNCIL

45 Eagle Street, Suite 202 • Providence RI 02909 (401) 861-9046 • FAX (401) 861-9038 www.wrwc.org

May 23, 2016

Roy Najecki President Glocester

John P. Hake Vice President

Christopher Riely Treasurer Johnston

Louis Lariviere Secretary North Providence

Ayana Bass Providence

Donald T. Burns Smithfield

Scott Geller Smithfield

Jack A. Gold Providence

Timothy O'Connor North Providence

Laureen Ratti Fidelity, Smithfield

Doug StephensJohnston

Alicia J. Lehrer Executive Director

Lisa AurecchiaDirector of Projects

Den DeMarinis, Jr.
Director of
Development

Jared L. Rhodes Secretary (Acting) Rhode Island State Planning Council One Capitol Hill Providence, RI 02908

Re: FFY 2017-2025 Draft State Transportation Improvement Program

Dear Mr. Rhodes:

The Woonasquatucket River Watershed Council (WRWC) is extremely disappointed and concerned that Johnston Extension of the Woonasquatucket Greenway/Northwest Trail from Cricket Field to Allendale Avenue was not included in the RI's new 10-Year TIP. It seems like an opportunity for which the time has arrived.

For the first time in history, all the communities in the northwest part of the state are showing staunch support for extending the Woonasquatucket Greenway/Northwest Trail to connect the historic mill towns along this former rail corridor. Currently, there are very few safe places to bike and walk in this quarter of RI.

In addition, the state of RI has invested significant funds already on design and construction for this section of bike path. The WRWC and RIDOT completed major improvements to Cricket Field in Johnston in 2015 using earmark funds for the Northwest Trail, specifically to create a destination for the future bike path. In addition, RIDOT completed and updated a preliminary design study for the next section of path using hundreds of thousands of dollars in earmark and state funding. We have in hand a proposal from an on-call design and engineering firm to move the project forward to the next step immediately.

There is also local support from Johnston for this project and earmark funds ready for use. Over 700 residents from neighborhood in Johnston where the bike path will be constructed signed a petition or wrote letters supporting the expansion of the bike path into Smithfield.

It seems unusual, and certainly sparks our dismay, that the TAC prioritized other paths in the 10 year TIP that lack both existing funds and preliminary designs.

Waiting 10 years to continue work that is already underway would be the same as wasting funds already spent on feasibility and design. We encourage you to rethink your decision and add this segment to the 10 year TIP to embrace the momentum that we currently see with the present town administrations.

Sincerely,

Alicia J. Lehrer Executive Director

ATTACHMENT #4

Transcript of May 26, 2016 Public Hearings

FY 16 TIP PROGRAM ALLOCATION SUMMARY

RIDOT TIP PROGRAMS	FY 2016	
6/10 PROJECT	\$195.70	
BRIDGE CAPITAL PROGRAM	\$184.40	
BRIDGE PRESERVATION	\$11.70	
CONTINGENCY - INFLATION	\$1.66	
DEBT SERVICE	\$66.28	
DRAINAGE CAPITAL PROGRAM	\$3.23	
DRAINAGE MAINTENANCE	\$5.00	
HEADQUARTERS OPERATIONS	\$18.59	
MAINTENANCE CAPITAL PROGRAM	\$4.50	
MAINTENANCE OPERATIONS	\$40.76	
PAVEMENT CAPITAL PROGRAM	\$55.35	
PAVEMENT MAINTENANCE	\$8.71	
PLANNING - PROGRAM DEVELOPMENT	\$16.41	
TOLL CAPITAL PROGRAM	\$38.00	
TRAFFIC SAFETY	\$10.05	
TRAFFIC SAFETY CAPITAL PROGRAM	\$30.00	
TRANSIT CAPITAL PROGRAM - RIDOT	\$47.93	
TRANSIT OPERATIONS - RIDOT	\$7.73	
TRANSPORTATION ALTERNATIVES PROGRAM	\$11.09	
RIDOT SUBTOTAL	\$757.09	
RIPTA TIP PROGRAMS	FY 2016	
OTHER TRANSIT INITIATIVES - RIPTA	\$20.80	
TRANSIT CAPITAL PROGRAM - RIPTA	\$36.57	
TRANSIT OPERATIONS - RIPTA	\$8.55	
RIPTA SUBTOTAL	\$65.92	
TOTAL	\$823.01	

6/10 PROJECT ID 9500 6/10 PROJECT **DESCRIPTION: MUNICIPALITIES:** Providence This line item involves the non-Federal Transit Administration funding used for the construction of the 6/10 Interchange and associated bridges to bring this section of roadway into a state of good repair. RICAP INDIRECT RICAP **RICAP** Transit **TIGER** Unallocate GARVEE NHTSA FTA 5337 Hub Bond (HIP) (facilities) Grant d Bonds (projects) GAS TAX RIHMA HSIP STBG PLANNING TOTAL YEAR NHPP CMAO 2016 \$195.70 \$195.70 BRIDGES WITHIN 6/10 PROJECT **BRIDGE ID MUNICIPALITY** STRUCTURE NAME **FACILITY FEATURE INTERSECTED** 050101 Providence Plainfield Street **US 6 OLNEYVLLE EXP PLAINFIELD ST** 050401 Providence Huntington Ave Viaduct **US 6 OLNEYVLLE EXP** WESTMINSTER, TROY, AMTRAK 050501 Providence Westminster St UP I **WESTMINSTER ST OLNEYVILLE EXP LANE H** 050601 Providence Westminster St UP 2 **WESTMINSTER ST OLNEYVILLE EXPWY** 050701 Providence **Broadway Overpass US 6 OLNEYVLLE EXP BROADWAY** 050801 Providence **Broadway Underpass BROADWAY OLNEYVILLE EXPWY LANE B** 050901 Providence **Broadway Ramp Overpass** US 6 RAMP BD US 6, AMTRAK & P&W RR 051001 Providence Harris Ave RR US 6 LANES A & B HARRIS AV, AMTRAK, P&W 060201 Hartford Ave East Providence US 6 EB & WB **US 6A HARTFORD AV TOTAL ALLOCATION:** 6/10 PROJECT RICAP **INDIRECT** RICAP **RICAP** Transit TIGER Unallocate (HIP) (projects) (facilities) **GARVEE** Hub Bond Grant d Bonds YEAR GAS TAX RIHMA HSIP STBG NHPP CMAQ PLANNING NHTSA FTA 5337 TOTAL \$195.70 \$195.70 2016

BRII	OGE C	API	TAL F	PROGR	RAM															
ID 80	I IM	MED	DIATE	ACTIO	N															
MUNI	CIPALITIE	ES:							DESCRIP This line it		s the unplai	nned repair	rehabilitation	of bridges fou	nd necessar	y through in	spection.			
YEAR 2016	GAS TA	X F	RIHMA	RICAP (HIP) \$8.00	RICAP (projects)	RICAP (facilities)	INDIRECT GARVEE	PROJECT CLOSEOUTS	HSIP	STBG	NHPP	CMAQ	PLANNING	NATIONAL FREIGHT	NHTSA	FTA 5337	Transit Hub Bond	TIGER Grant	Unallocate d Bonds	TOTAL \$8.00
ID 80	2 PR	OJE	CTS C	URREN	TLY UN	DER CC	ONSTRU	CTION												
MUNI	CIPALITIE	ES:							DESCRIP This line it		s funding th	e continuin	g costs of proj	ects currently	under cons	struction.				
YEAR 2016	GAS TA	X F	RIHMA	RICAP (HIP)	RICAP (projects)	RICAP (facilities)	INDIRECT GARVEE	PROJECT CLOSEOUTS \$10.00	HSIP	STBG	NHPP	CMAQ	PLANNING	NATIONAL FREIGHT	NHTSA	FTA 5337	Transit Hub Bond	TIGER Grant	Unallocate d Bonds	TOTAL \$10.00
ID 88	3 BR	IDG	E GRC	OUP 027	Т															
MUNI Provide	CIPALITIE	ES:							washing, z	on - work tone painting	g, deck repa	airs, minimu	rvice life of the im to moderat er incidentals.		-	-	-	-		
YEAR 2016	GAS TA	X F	RIHMA	RICAP (HIP)	RICAP (projects)	RICAP (facilities)	INDIRECT GARVEE \$0.50	PROJECT CLOSEOUTS	HSIP	STBG	NHPP	CMAQ	PLANNING	NATIONAL FREIGHT	NHTSA	FTA 5337	Transit Hub Bond	TIGER Grant	Unallocate d Bonds	TOTAL \$0.50

BRIDGE ID MUNICIPALITY STRUCTURE NAME FACILITY FEATURE INTERSECTED

065301 Providence Oxford Street I-95 N&S & RAMP WS OXFORD ST

ID 817 BRIDGE GROUP 05

MUNICIPALITIES:

E. Greenwich, W. Greenwich, Exeter, Warwick

DESCRIPTION:

Preservation - work to extend the useful service life of the structure, which may include joint replacement, bridge washing, zone painting, deck repairs, minimum to moderate conrete or steel superstructure repairs, moderate substructure repairs, culvert repairs and other incidentals.

YEAR	GAS TAX	RIHMA	RICAP (HIP)	RICAP (facilities)	PROJECT CLOSEOUTS	HSIP	STBG	NHPP	CMAQ	PLANNING	NATIONAL FREIGHT	NHTSA	FTA 5337	Transit Hub Bond	TIGER Grant	Unallocate d Bonds	TOTAL
2016											\$3.63						\$3.63

BRIDGE ID	MUNICIPALITY	STRUCTURE NAME	FACILITY	FEATURE INTERSECTED
051601	East Greenwich	Shippeetown Road	SHIPPEETOWN RD	I-95 NB & SB
059001	Exeter	Austin Farm Road	AUSTIN FARM RD	I-95 NB & SB
068101	Warwick	Greenwich Ave	RI 5 GREENWICH AV	I-95 NB & SB
071901	Warwick	Knight	I-295 NB	I-95 SOUTHBOUND
101080	Warwick	Box Culvert	I-95 NB & SB	Maskerchugg River
080201	Warwick	Box Culvert	I-95 NB & RI 4 rmp	Maskerchugg River
080501	Warwick	Box Culvert	I-95 SB	Maskerchugg River
108080	Warwick	Hardig Brook Culvert 3	I-95 NB & SB	HARDIG BROOK
051701	West Greenwich	Hopkins Hill Road	I-95 NB & SB	HOPKINS HILL RD
051901	West Greenwich	New London Turnpike	NEW LONDON TRNPK	I-95 NB & SB
052101	West Greenwich	Hungry Hill	I-95 NB & SB	BIG RIVER
058701	West Greenwich	Nooseneck River	I-95 NB & SB	Nooseneck River

ID 885 BRIDGE GROUP 05TB	
MUNICIPALITIES: Richmond	DESCRIPTION: Preservation - work to extend the useful service life of the structure, which may include joint replacement, bridge washing, zone painting, deck repairs, minimum to moderate conrete or steel superstructure repairs, moderate substructure repairs, culvert repairs and other incidentals.
RICAP RICAP RICAP INDIRECT PROJECT YEAR GAS TAX RIHMA (HIP) (projects) (facilities) GARVEE CLOSEOUTS 2016 \$0.60	NATIONAL Transit TIGER Unallocate HSIP STBG NHPP CMAQ PLANNING FREIGHT NHTSA FTA 5337 Hub Bond Grant d Bonds TOTAL \$0.60
BRIDGES WITHIN BRIDGE GROUP 05TB	
BRIDGE ID MUNICIPALITY STRUCTURE NAME 059301 Richmond Baker Pines	FACILITY FEATURE INTERSECTED I-95 NB & SB ROUTE 3
ID 886 BRIDGE GROUP 05TC	
MUNICIPALITIES: Warwick	DESCRIPTION: Preservation - work to extend the useful service life of the structure, which may include joint replacement, bridge washing, zone painting, deck repairs, minimum to moderate conrete or steel superstructure repairs, moderate substructure repairs, culvert repairs and other incidentals.
RICAP RICAP RICAP INDIRECT PROJECT YEAR GAS TAX RIHMA (HIP) (projects) (facilities) GARVEE CLOSEOUTS	NATIONAL Transit TIGER Unallocate HSIP STBG NHPP CMAQ PLANNING FREIGHT NHTSA FTA 5337 Hub Bond Grant d Bonds TOTAL
2016 \$7.60	\$7.60
BRIDGES WITHIN BRIDGE GROUP 05TC	
BRIDGE ID MUNICIPALITY STRUCTURE NAME	FACILITY FEATURE INTERSECTED

RI 115 Toll Gate Road

RI 117 CENTERVILLE RD

Tollgate Road

Centerville Road

068301

068401

Warwick

Warwick

I-95 NB & SB

I-95 NB & SB

ID 887	BRII	OGE GR	OUP 07	Т																
MUNIC	IPALITIES	:						washing, zo	on - work tone painting	g, deck rep	airs, minimu		e structure, wh	•	•	•	•			
YEAR 2016	GAS TAX	RIHMA	RICAP (HIP)	RICAP (projects)	RICAP (facilities)	INDIRECT GARVEE \$2.80	PROJECT CLOSEOUTS	HSIP	STBG	NHPP	CMAQ	PLANNING	NATIONAL FREIGHT	NHTSA	FTA 5337	Transit Hub Bond	TIGER Grant	Unallocate d Bonds	TOTAL \$2.80	
BRIDGES	MITHIW 3	I BRIDGE	GROUP	07T																
BRIDGE 040401		UNICIPAI	LITY		ICTURE N			FACILIT I-95 NB &				E INTERSEC								
ID 821	BRII	OGE GR	OUP 09																	
MUNICIPALITIES: Johnston, Cranston DESCRIPTION: Preservation - work to extend the useful service life of the structure, which may include joint replacement, bridge washing, zone painting, deck repairs, minimum to moderate conrete or steel superstructure repairs, moderate substructure repairs, culvert repairs and other incidentals.												_								
YEAR 2016	GAS TAX	RIHMA	RICAP (HIP)	RICAP (projects)	RICAP (facilities)	INDIRECT GARVEE	PROJECT CLOSEOUTS	HSIP	STBG \$0.07	NHPP \$0.16	CMAQ	PLANNING	NATIONAL FREIGHT	NHTSA	FTA 5337	Transit Hub Bond	TIGER Grant	Unallocate d Bonds	TOTAL \$0.22	
BRIDGES	MIHTIW 3	I BRIDGE	GROUP	09																
BRIDGE	ID M	UNICIPAI	LITY	STRU	ICTURE N	NAME		FACILIT	Υ		FEATUR	E INTERSEC	CTED							
062001	Cı	anston		Crans	ton Park R	amp		RAMP E-N	1		I-295 SB									

DIVIDGE ID	MONICII ALITT	STROCTORE NAME	TACILITI	TEATORE INTERSECTED
062001	Cranston	Cranston Park Ramp	RAMP E-N	I-295 SB
072921	Cranston	Phenix Ave WB	RI 51 PHENIX AV	I-295 SB
081221	Cranston	Meshanticut Brk Clvt 2 S	I-295 SB	Meshanticut Brook
081401	Cranston	Meshanticut Brook Culvert 4 NB	I-295 NB	MESHANTICUT BROOK
032401	Johnston	Dry Brook	Central Av & I-295	Dry Brook
073301	Johnston	Simmons Brook	I-295 NB & SB	Simmons Brook
073401	Johnston	Scituate Ave NB	SCITUATE AV	I-295 NB
073421	Johnston	Scituate Ave SB	SCITUATE AV	I-295 SB
073501	Johnston	Central Ave NB	I-295 NB	CENTRAL PIKE
073521	Johnston	Central Ave SB	I-295 SB	CENTRAL PIKE

ID 888 BRIDGE GROUP 09TG		
MUNICIPALITIES: Cranston	washing, zone paint	N: work to extend the useful service life of the structure, which may include joint replacement, bridge painting, deck repairs, minimum to moderate conrete or steel superstructure repairs, moderate epairs, culvert repairs and other incidentals.
YEAR GAS TAX RIHMA (HIP) (projects) (facilities) G. 2016	DIRECT PROJECT ARVEE CLOSEOUTS HSIP STBG \$2.40	NATIONAL Transit TIGER Unallocate FREIGHT NHTSA FTA 5337 Hub Bond Grant d Bonds TOTAL \$2.40
BRIDGES WITHIN BRIDGE GROUP 09TG		
BRIDGE ID MUNICIPALITY STRUCTURE NAM	ME FACILITY	FEATURE INTERSECTED
073021 Cranston Aqueduct SB	I-295 SB	WATER SUPPLY AQUADUCT
073201 Cranston Plainfield Pike NB	I-295 NB	RI 14 PLAINFIELD PIKE
073221 Cranston Plainfield Pike SB	I-295 SB	RI 14 PLAINFIELD PIKE
ID 889 BRIDGE GROUP 09TH		
MUNICIPALITIES: Johnston	washing, zone paint	N: work to extend the useful service life of the structure, which may include joint replacement, bridge painting, deck repairs, minimum to moderate conrete or steel superstructure repairs, moderate epairs, culvert repairs and other incidentals.
YEAR GAS TAX RIHMA (HIP) (projects) (facilities) G	DIRECT PROJECT ARVEE CLOSEOUTS HSIP STBG \$4.30	NATIONAL Transit TIGER Unallocate BG NHPP CMAQ PLANNING FREIGHT NHTSA FTA 5337 Hub Bond Grant d Bonds TOTAL \$4.30
BRIDGES WITHIN BRIDGE GROUP 09TH	¥ 1.55	Ψ 1.30
BRIDGE ID MUNICIPALITY STRUCTURE NAM	ME FACILITY	FEATURE INTERSECTED

RAMP 6 E-N

RAMP 6 E-N

RI 5 GREENVILLE AV

US 6A HARTFORD PIKE

US 6A HARTFORD PIKE

US 6

I-295 NB

I-295 SB

I-295 SB

I-295 NB

I-295 NB

I-295 SB

Ramp Bridge North

Ramp Bridge South

Greenville Ave NB

Hartford Pike NB

Hartford Pike SB

US 6 South

073601

073621

073721

074001

075701

075721

Johnston

Johnston

Johnston

Johnston

Johnston

Johnston

MUNICIPALITIES: Cranston, Warwick DESCRIPTION: Preservation - work to extend the useful service life of the structure, which may include joint replacement, bridge washing, zone painting, deck repairs, minimum to moderate conrete or steel superstructure repairs, moderate substructure repairs, culvert repairs and other incidentals.

YEAR	GAS TAX	RIHMA	RICAP (HIP)	RICAP (projects)	INDIRECT GARVEE	PROJECT CLOSEOUTS	HSIP	STBG	NHPP	CMAQ	PLANNING	NATIONAL FREIGHT	NHTSA	FTA 5337	Transit Hub Bond	TIGER Grant	Unallocate d Bonds	TOTAL
2016								\$0.33	\$2.30									\$2.63

BRIDGE ID	MUNICIPALITY	STRUCTURE NAME	FACILITY	FEATURE INTERSECTED
061601	Cranston	Glenhills Drive	GLENHILLS DRIVE	RI 37 EB & WB
083101	Cranston	Cranston Street Ramp	RI 37 RAMP	CRANSTON ST
063001	Warwick	Lincoln Park Ramp South	RI 37 EB	RAMP A
063101	Warwick	Lincoln Park Ramp North	RI 37 WB	RAMP B
063501	Warwick	Jefferson Blvd North	RI 37 WB	JEFFERSON BLVD
063601	Warwick	Hillsgrove RR South	RI 37 EB	AMTRAK
063701	Warwick	Hillsgrove RR North	RI 37 WB	AMTRAK
063801	Warwick	Boston Post Road	RI 37 EB & WB	US I POST RD

ID 824 BRIDGE GROUP 12

MUNICIPALITIES:

Richmond, Cranston, Warwick, W. Warwick, Westerly, Coventry, Hopkinton, Charlestown, W. Greenwich, E. Greenwich

DESCRIPTION:

Preservation - work to extend the useful service life of the structure, which may include joint replacement, bridge washing, zone painting, deck repairs, minimum to moderate conrete or steel superstructure repairs, moderate substructure repairs, culvert repairs and other incidentals.

YEAR	GAS TAX	RIHMA	RICAP (HIP)		PROJECT CLOSEOUTS	HSIP	STBG	NHPP	CMAQ	PLANNING	NATIONAL FREIGHT	NHTSA	FTA 5337	Transit Hub Bond	TIGER Grant	Unallocate d Bonds	TOTAL
2016							\$0.76	\$3.30									\$4.06

BRIDGE ID	MUNICIPALITY	STRUCTURE NAME	FACILITY	FEATURE INTERSECTED
027101	Charlestown	Wawaloam	RI 2 SO COUNTY TR	PAWCATUCK RIVER
003301	Coventry	Spring Lake	RI 3 Nsnck Hill Rd	Mishnock River
007001	Coventry	Town Farm Culvert	RI 117 Flat Rvr Rd	Flat River
007501	Coventry	Green Bridge	RI 117 Flat Rvr Rd	Bucks Horn Brook
025701	Coventry	Sandy Bottom	RI 33 SDY BTTM RD	PAWTUXET RIVER
025801	Coventry	Tiogue Lake Bridge	RI 3 Tiogue Rd	Dyer Brook
002401	Cranston	Moons Cut	RI 33 PROVIDNCE ST	MESHANTICUT BROOK
002501	Cranston	Moons Cut RR	RI 33 PROVIDNCE ST	WASH SEC BIKE PATH
015001	Cranston	Warwick Ave	RI 117 WARWICK AV	PAWTUXET RIVER
042101	Cranston	Reservoir Ave	RI 2 NEWLONDONAVE	MESH INTERCHANGE LANE B
042201	Cranston	Meshanticut	RI 2 MESH INT	RI 5 OAKLAWN AV
042301	Cranston	Meshanticut Viaduct	RI 2 MESH INT	RI 5 OAKLAWN AV & LANE C
042401	Cranston	New London Ave	LANE H	MESH INTERCHANGE LANE A
045501	Cranston	Mashapaug	RI 2 RESERVOIR AV	RI 10 HUNTINGTON EXPRESS
023901	East Greenwich	Great River	RI 2 Quaker Lane	Great River
004701	Hopkinton	Canonchet Brook	RI 3 Nsnck Hill Rd	Canonchet Brook
019901	Hopkinton	Meeting House	RI 3 MAIN ST	PAWCATUCK RIVER
026901	Richmond	Heaton Orchard	RI 2 SO COUNTY TR	USQUEPAUG RIVER
027001	Richmond	Miantonomi	RI 2 SO COUNTY TR	AMTRAK
002601	Warwick	Natick	RI 33 PROVIDNCE ST	PAWTUXET RIVER
013601	Warwick	Carpenters Corner	RI 117 Cntrvlle Rd	Tuscatucket River
013801	Warwick	Apponaug Mill	RI 117 Cntrvlle Rd	Apponaug River
016101	Warwick	Buckeye Brook	RI 117 W Shore Rd	Buckeye Brook

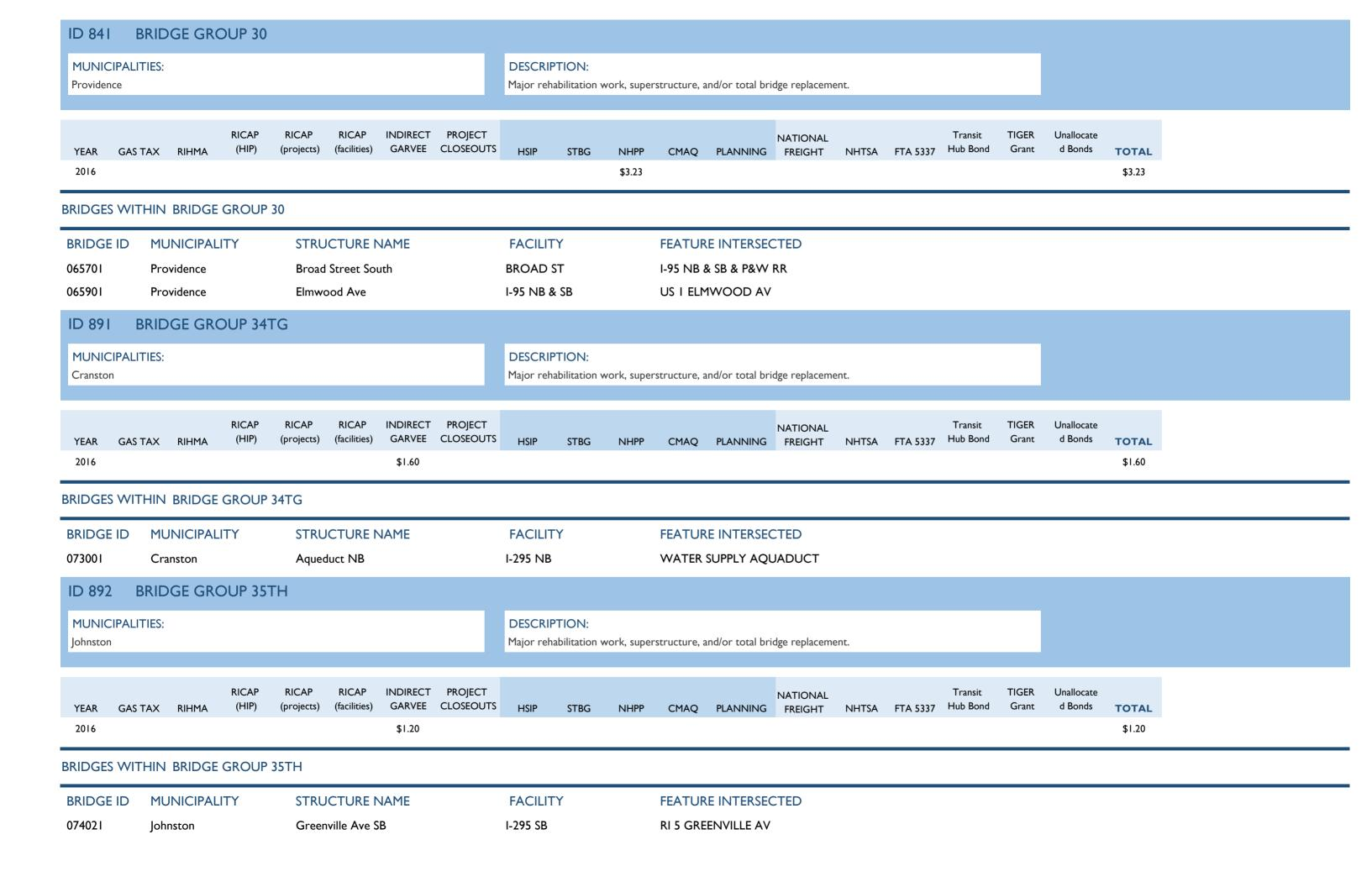
BRIDGE GROUP 12 ID 824 **DESCRIPTION: MUNICIPALITIES:** Richmond, Cranston, Warwick, W. Warwick, Westerly, Coventry, Hopkinton, Preservation - work to extend the useful service life of the structure, which may include joint replacement, bridge Charlestown, W. Greenwich, E. Greenwich washing, zone painting, deck repairs, minimum to moderate conrete or steel superstructure repairs, moderate substructure repairs, culvert repairs and other incidentals. 022501 Warwick Cottage Home RI 117A Warwick Av **Buckeye Brook** 080301 Warwick Box Culvert RI 2 Maskerchugg River RI 2 Quaker Lane 080701 Warwick Hardig Brook Culvert 2 RI 117 CNTRVLLE RD HARDIG BROOK West Greenwich Nooseneck Hollow **NOOSENECK RIVER** 003601 RI 3 NSNCK HILL RD 002701 West Warwick Royal Mills **RI 33 PROVIDNCE ST** PAWTUXET RIVER 002801 West Warwick Centerville PAWTUXET RIVER RI 117 MAIN STREET 003001 West Warwick Quidnick RR RI 117 CNTRVLLE RD WASH SEC BIKE PATH 085401 Granite Quarry RI 78 WEST BY-PASS RI 3 ASHAWAY RD Westerly 092001 High Street RR RI 3 HIGH ST **AMTRAK** Westerly **BRIDGE GROUP 16T** ID 890 **DESCRIPTION: MUNICIPALITIES:** Providence Preservation - work to extend the useful service life of the structure, which may include joint replacement, bridge

			RICAP	RICAP	RICAP	INDIRECT	PROJECT						NATIONAL			Transit	TIGER	Unallocate		
YEAR	GAS TAX	RIHMA	(HIP)	(projects)	(facilities)	GARVEE	CLOSEOUTS	HSIP	STBG	NHPP	CMAQ	PLANNING		NHTSA	FTA 5337	Hub Bond	Grant	d Bonds	TOTAL	
2016						\$1.20													\$1.20	

substructure repairs, culvert repairs and other incidentals.

washing, zone painting, deck repairs, minimum to moderate conrete or steel superstructure repairs, moderate

BRIDGE ID	MUNICIPALITY	STRUCTURE NAME	FACILITY	FEATURE INTERSECTED
060401	Providence	Woonasquatucket River	US 6 EB & WB	WOONASQUATUCKET RIVER



BRIDGE GROUP 37T ID 893 **MUNICIPALITIES: DESCRIPTION:** Cumberland Major rehabilitation work, superstructure, and/or total bridge replacement. RICAP RICAP RICAP INDIRECT PROJECT TIGER Unallocate Transit NATIONAL (HIP) (facilities) GARVEE CLOSEOUTS NHTSA FTA 5337 Hub Bond Grant d Bonds (projects) TOTAL YEAR GAS TAX RIHMA HSIP STBG NHPP CMAO PLANNING FREIGHT 2016 \$2.50 \$2.50 **BRIDGES WITHIN BRIDGE GROUP 37T BRIDGE ID** MUNICIPALITY STRUCTURE NAME **FACILITY FEATURE INTERSECTED** Scott Road NB I-295 NB SCOTT RD 075201 Cumberland 075221 Cumberland Scott Road SB I-295 SB SCOTT RD Leigh Road NB 075301 Cumberland I-295 NB LEIGH RD Leigh Road SB 075321 Cumberland LEIGH RD I-295 SB **BRIDGE GROUP 38** ID 849 **MUNICIPALITIES: DESCRIPTION:** N. Smithfield, Providence, Exeter Major rehabilitation work, superstructure, and/or total bridge replacement. RICAP RICAP INDIRECT PROJECT Unallocate RICAP Transit TIGER NATIONAL GARVEE CLOSEOUTS (HIP) (facilities) CMAQ PLANNING FREIGHT NHTSA FTA 5337 Hub Bond Grant d Bonds GAS TAX RIHMA (projects) HSIP TOTAL STBG NHPP 2016 \$1.62 \$1.62

BRIDGE ID	MUNICIPALITY	STRUCTURE NAME	FACILITY	FEATURE INTERSECTED
078701	Exeter	Frosty Hollow Road	FROSTY HOLLOW RD	BREAKHEART BROOK
078801	Exeter	Midway	BARBER TRAIL	FALLS RIVER
010801	North Smithfield	Branch River	RI 146A GREAT RD	BRANCH RIVER
044201	North Smithfield	Woonsocket Hill Road	WOONSOCKET HILL RD	RI 146 N SMITHFIELD EXP
044301	North Smithfield	Pound Hill Road	RI 146 N SMFLD EXP	POUND HILL RD
097701	Providence	Geneva Pond	RI 7 DOUGLAS AV	WEST RIVER

ID 894 **BRIDGE GROUP 38T MUNICIPALITIES: DESCRIPTION:** N. Smithfield Major rehabilitation work, superstructure, and/or total bridge replacement. RICAP RICAP RICAP INDIRECT PROJECT TIGER Unallocate Transit NATIONAL GARVEE CLOSEOUTS (facilities) NHTSA FTA 5337 Hub Bond Grant d Bonds (HIP) (projects) YEAR GAS TAX RIHMA HSIP STBG NHPP CMAO PLANNING FREIGHT TOTAL 2016 \$1.30 \$1.30 **BRIDGES WITHIN BRIDGE GROUP 38T** MUNICIPALITY **FACILITY BRIDGE ID** STRUCTURE NAME **FEATURE INTERSECTED** 044101 North Smithfield Farnum Pike NB RI 146 NB **RI 104 FARNUM PIKE** 044121 North Smithfield Farnum Pike SB RI 146 SB **RI 104 FARNUM PIKE** ID 862 **BRIDGE GROUP 51 MUNICIPALITIES: DESCRIPTION:** Cranston, Warwick Major rehabilitation work, superstructure, and/or total bridge replacement. RICAP RICAP RICAP INDIRECT PROJECT TIGER Unallocate Transit NATIONAL CMAQ PLANNING FREIGHT NHTSA FTA 5337 Hub Bond (projects) (facilities) GARVEE CLOSEOUTS (HIP) Grant d Bonds YEAR GAS TAX RIHMA HSIP STBG NHPP TOTAL 2016 \$11.83 \$3.40 \$15.23 **BRIDGES WITHIN BRIDGE GROUP 51** STRUCTURE NAME **FACILITY** BRIDGE ID MUNICIPALITY FEATURE INITERSECTED

BRIDGE ID	MUNICIPALITY	STRUCTURE NAME	FACILITY	FEATURE INTERSECTED
062101	Cranston	Cranston Street	RI 37 EB & WB	CRANSTON ST
062201	Cranston	Cranston Park RR	RI 37 EB & WB	Wash Sec Bike Path
062301	Cranston	Oaklawn Ave	RI 37 EB & WB	RI 5 OAKLAWN AV
062401	Cranston	New London Ave	RI 37 EB & WB	RI 2 NEW LONDON AV
062501	Cranston	Howard	RI 37 EB & WB	POWER ROAD
062701	Cranston	Pontiac Ave	RI 37 EB & WB	PONTIAC AV
062801	Cranston	Pawtuxet River South	RI 37 EB	PAWTUXET RIVER
072801	Cranston	Cranston Park East	RI 37 EB & WB	I-295 NB
072821	Cranston	Cranston Park West	RI 37 EB & WB	I-295 SB
063401	Warwick	Jefferson Blvd South	RI 37 EB	JEFFERSON BLVD

MUNICIPALI								DESCRIP												
Cranston, Wai	rwick							Major reha	abilitation w	ork, super	structure, ai	nd/or total br	idge replacem	ent.						
YEAR GAS	TAX R	AIHMA	RICAP (HIP)	RICAP (projects)	RICAP (facilities)	INDIRECT GARVEE	PROJECT CLOSEOUTS	HSIP	STBG	NHPP	CMAQ	PLANNING	NATIONAL FREIGHT	NHTSA	FTA 5337	Transit Hub Bond	TIGER Grant	Unallocate d Bonds	TOTAL	
2016										\$0.80									\$0.80	
BRIDGES WIT	thin be	RIDGE (GROUP !	52																
BRIDGE ID	MUNI	ICIPALIT	ΓΥ	STRU	CTURE N	IAME		FACILIT	Υ		FEATUR	E INTERSE	CTED							
062601	Cranst	ton		Pontia	c Branch R	.R		RI 37 EB 8	& WB		PONTIAC	C BRANCH	RR							
ID 914 I	BRIDGI	E GRO	UP 52A	A																
MUNICIPALI	ITIES:							DESCRIP	TION:											
										ork, super	structure, a	nd/or total br	idge replacem	ent.						
																Transit	TIGER	Unallocate		
YEAR GAS	TAX R		RICAP (HIP)	RICAP (projects)	RICAP (facilities)	INDIRECT GARVEE	PROJECT CLOSEOUTS	HSIP	STBG	NHPP	CMAO	PLANNING	NATIONAL FREIGHT	NHTSA	FTA 5337	Hub Bond	Grant	d Bonds	TOTAL	
YEAR GAS	TAX R			RICAP (projects)			-	HSIP	STBG	NHPP \$1.00	CMAQ	PLANNING	NATIONAL FREIGHT	NHTSA	FTA 5337				TOTAL \$1.00	
2016		RIHMA	(HIP)	(projects)			-	HSIP	STBG		CMAQ	PLANNING		NHTSA	FTA 5337					
		RIHMA	(HIP)	(projects)	(facilities)	GARVEE	-	HSIP	STBG		CMAQ	PLANNING		NHTSA	FTA 5337					
2016 BRIDGES WIT BRIDGE ID	thin be Muni	RIDGE ((HIP)	(projects) 52A STRU	(facilities)	GARVEE	-	FACILIT			FEATURI	e interse	FREIGHT	NHTSA	FTA 5337					
2016	thin be	RIDGE ((HIP)	(projects) 52A STRU	(facilities)	GARVEE	-				FEATURI		FREIGHT	NHTSA	FTA 5337					
2016 BRIDGES WIT BRIDGE ID 068601	thin be Muni	RIDGE (ICIPALIT	(HIP) GROUP !	(projects) 52A STRU South	(facilities)	GARVEE	-	FACILIT			FEATURI	e interse	FREIGHT	NHTSA	FTA 5337					
2016 BRIDGES WIT BRIDGE ID 068601	THIN BE MUNI Warwi	RIDGE (ICIPALIT	(HIP) GROUP !	(projects) 52A STRU South	(facilities)	GARVEE	-	FACILIT	Υ		FEATURI	e interse	FREIGHT	NHTSA	FTA 5337					
BRIDGES WIT BRIDGE ID 068601 ID 895	THIN BE MUNI Warwi	RIDGE (ICIPALIT	(HIP) GROUP !	(projects) 52A STRU South	(facilities)	GARVEE	-	FACILIT I-95 NB	Y TION:	\$1.00	FEATURI RI 4 SOU	e interse	CTED WY RAMP		FTA 5337					
2016 BRIDGES WIT BRIDGE ID 068601 ID 895 MUNICIPALI	THIN BE MUNI Warwi	RIDGE (ICIPALIT	(HIP) GROUP! TY UP 52E	(projects) 52A STRU South	(facilities) CTURE N County Fr	IAME eeway	CLOSEOUTS	FACILIT I-95 NB	Y TION:	\$1.00	FEATURI RI 4 SOU	E INTERSEO	CTED WY RAMP		FTA 5337	Hub Bond	Grant	d Bonds		
BRIDGES WIT BRIDGE ID 06860 I ID 895 I MUNICIPALI Cranston	THIN BE MUNI Warwi	RIDGE O	(HIP) GROUP !	(projects) 52A STRU South	(facilities)	IAME eeway	-	FACILIT I-95 NB DESCRIP Major reha	Y TION:	\$1.00	FEATURI RI 4 SOU	E INTERSEO	CTED WY RAMP							
BRIDGES WIT BRIDGE ID 06860 I ID 895 I MUNICIPALI Cranston	THIN BE MUNI Warwi BRIDGI ITIES:	RIDGE O	(HIP) GROUP! TY UP 52E	(projects) 52A STRU South	(facilities) CTURE N County Fr	IAME eeway	PROJECT	FACILIT I-95 NB DESCRIP Major reha	Y TION: abilitation w	\$1.00	FEATURI RI 4 SOU	E INTERSEO	CTED WY RAMP	ent.		Hub Bond Transit	Grant	d Bonds Unallocate	\$1.00	
2016 BRIDGES WITH BRIDGE ID 068601 ID 895 MUNICIPALI Cranston	THIN BE MUNI Warwi	RIDGE CICIPALITICK E GRO	(HIP) GROUP! TY UP 52E RICAP (HIP)	(projects) 52A STRU South RICAP (projects)	(facilities) CTURE N County Fr	IAME eeway	PROJECT	FACILIT I-95 NB DESCRIP Major reha	Y TION: abilitation w	\$1.00 vork, super	FEATURI RI 4 SOU	E INTERSEO	CTED WY RAMP	ent.		Hub Bond Transit	Grant	d Bonds Unallocate	\$1.00 TOTAL	
2016 BRIDGES WITH BRIDGE ID 068601 ID 895 MUNICIPALI Cranston YEAR GAS 2016	THIN BE MUNI Warwi BRIDGI ITIES:	RIDGE CICIPALITICK E GRO	(HIP) GROUP! TY UP 52E RICAP (HIP)	(projects) 52A STRU South RICAP (projects)	(facilities) CTURE N County Fr	IAME eeway	PROJECT	FACILIT I-95 NB DESCRIP Major reha	Y TION: abilitation w	\$1.00 vork, super	FEATURI RI 4 SOU	E INTERSEO	FREIGHT CTED WY RAMP idge replacement	ent.		Hub Bond Transit	Grant	d Bonds Unallocate	\$1.00 TOTAL	

ID 864	BRIDGE GRO	OUP 53																	
MUNICIPAL	LITIES:						DESCRIP	TION:											
N. Smithfield									work, super	structure, a	ınd/or total bri	dge replaceme	ent.						
									•										
V515 016	C TAX	RICAP (HIP)	RICAP (projects)	RICAP (facilities)	INDIRECT	PROJECT CLOSEOUTS	LIGID	CTD C		6144.6	DI 45 IN III IO	NATIONAL	. 	FT 4 5337	Transit Hub Bond	TIGER Grant	Unallocate d Bonds		
	S TAX RIHMA	(1111)	(projects)	(lacilities)	GARVEL	CLOSLOOTS	HSIP	STBG	NHPP	CMAQ	PLANNING	FREIGHT	NHTSA	FTA 5337	Tiub Bolid	Grant	d Bollds	TOTAL	
2016								\$0.76										\$0.76	
DDIDCES \A/I	THIN BRIDGE		F 2																
סעוטפט ۱۸۱	TITHIN DRIDGE	GROUP	<u> </u>																
BRIDGE ID	MUNICIPALI	TY	STRU	CTURE N	NAME		FACILIT	Υ		FEATUR	E INTERSEC	CTED							
010701	North Smithfie	eld	Union	Village RR			RI 146A C	GREAT RE)	SLATERS	VILLE SEC R	₹							
ID 896	BRIDGE GRO	OUP 53E	3																
MUNICIDAL	ITIEC.						DESCRIP	TION											
MUNICIPAL Pawtucket	-I I IE3:						DESCRIP		work super	etructuro o	ınd/or total bri	dao roplacom	nnt.						
Fawtucket							Major rena	adilitation v	work, super	structure, a	ind/or total bri	uge replaceme	211L.						
		RICAP	RICAP	RICAP	INDIRECT	PROJECT						NATIONAL			Transit	TIGER	Unallocate		
YEAR GAS	S TAX RIHMA	(HIP)	(projects)	(facilities)	GARVEE	CLOSEOUTS	HSIP	STBG	NHPP	CMAQ	PLANNING	FREIGHT	NHTSA	FTA 5337	Hub Bond	Grant	d Bonds	TOTAL	
2016								\$1.50										\$1.50	
BRIDGES WI	THIN BRIDGE	GROUP	53B																
BRIDGE ID	MUNICIPALI	TY	STRU	CTURE N	NAME		FACILIT	Υ		FEATUR	E INTERSEC	CTED							
055001	Pawtucket		Pawtu	cket			I-95			TAFT ST	& PAWTUC	KET RVR							
096501	Pawtucket		Divisio	on Street			DIVISION	I ST		SEEKON	K RVR &	; TAFT S							

ID 865	BRI	DGE GR	OUP 54																	
	CIPALITIES nd, S. Kings							DESCRIP Major reha		work, super	rstructure, a	and/or total br	idge replaceme	ent.						
YEAR 2016	GAS TAX	RIHMA	RICAP (HIP)	RICAP (projects)	RICAP (facilities)	INDIRECT GARVEE	PROJECT CLOSEOUTS	HSIP	STBG \$1.30	NHPP \$1.30	CMAQ	PLANNING	NATIONAL FREIGHT	NHTSA	FTA 5337	Transit Hub Bond	TIGER Grant	Unallocate d Bonds	TOTAL \$2.60	
BRIDGES	S WITHII	N BRIDGE	GROUP	54																
BRIDGE	ID M	IUNICIPAI	LITY	STRU	CTURE 1	NAME		FACILIT	Υ		FEATUR	RE INTERSE	CTED							
040301	R	ichmond		Kingst	on Road			I-95 NB &	SB		RI 138 K	INGSTOWN	I RD							
037201	S	outh Kingsto	own	Kingst	on Station	RR		RI 138 KN	NGSTOW	/N RD	AMTRAK	« & ACCESS	RD							
ID 915	BRI	DGE GR	OUP 56	A																
MUNIC	CIPALITIES	S:						DESCRIP Major reha		work, supei	rstructure, a	and/or total br	idge replaceme	ent.						
YEAR	GAS TAX	RIHMA	RICAP (HIP)	RICAP (projects)	RICAP (facilities)	INDIRECT GARVEE	PROJECT CLOSEOUTS	HSIP	STBG	NHPP	CMAQ	PLANNING	NATIONAL FREIGHT	АРТИИ	FTA 5337	Transit Hub Bond	TIGER Grant	Unallocate d Bonds	TOTAL	
2016	GAS TAX	KII II IZA	` '	u , ,	,			11511	\$0.38	TVI II I	CHAQ	1 DAIMING	TREIGITI	THI TOPA	117/3337				\$0.38	
BRIDGES	S WITHII	N BRIDGE	GROUP	56A																
BRIDGE	ID M	IUNICIPAI	LITY	STRU	CTURE 1	NAME		FACILIT	Υ		FEATUR	RE INTERSE	CTED							
108301	Р	ovidence		Ramp	EI			I-195 Ram	ıp El		I-195 Rar	mp SME								

ID 916	BRID	GE GRO	OUP 56	3															
MUNIC	CIPALITIES:							DESCRIP Major reha		work, supe	rstructure, a	ınd/or total br	idge replaceme	ent.					
YEAR 2016	GAS TAX	RIHMA	RICAP (HIP)	RICAP (projects)	RICAP (facilities)	INDIRECT GARVEE	PROJECT CLOSEOUTS	HSIP	STBG \$1.39	NHPP	CMAQ	PLANNING	NATIONAL FREIGHT	NHTSA	FTA 5337	Transit Hub Bond	TIGER Grant	Unallocate d Bonds	TOTAL \$1.39
BRIDGES	WITHIN	BRIDGE	GROUP	56B															
BRIDGE	ID MU	JNICIPAL	.ITY	STRU	CTURE 1	NAME		FACILIT	Υ		FEATUR	E INTERSE	CTED						
108001	Pro	ovidence		Cliffor	d Street B	ridge		Clifford St	t		Ramp SE,	I-95,Ramp Pl	٧						
108201	Pro	ovidence		South	Main Stre	et Bridge		I-195 EB 8	& WB		South Ma	in Street							
ID 897	BRID	GE GRO	OUP 560	C															
MUNIC Lincoln	IPALITIES:							DESCRIP Major reha		work, supe	rstructure, a	ınd/or total br	idge replaceme	ent.					
			RICAP	RICAP	RICAP	INDIRECT	PROJECT						NATIONAL			Transit	TIGER	Unallocate	
YEAR	GAS TAX	RIHMA	(HIP)	(projects)	(facilities)	GARVEE	CLOSEOUTS	HSIP	STBG	NHPP	CMAQ	PLANNING	FREIGHT	NHTSA	FTA 5337	Hub Bond	Grant	d Bonds	TOTAL
2016									\$0.50										\$0.50
3RIDGES	WITHIN	BRIDGE	GROUP	56C															
BRIDGE	ID MU	JNICIPAL	.ITY	STRU	CTURE N	NAME		FACILIT	Υ		FEATUR	E INTERSE	CTED						
038001	l in	coln		Musse	v Brook S	tone Arch (Culvert	RI 126 OI	d RiverRd		Mussev R	rook							

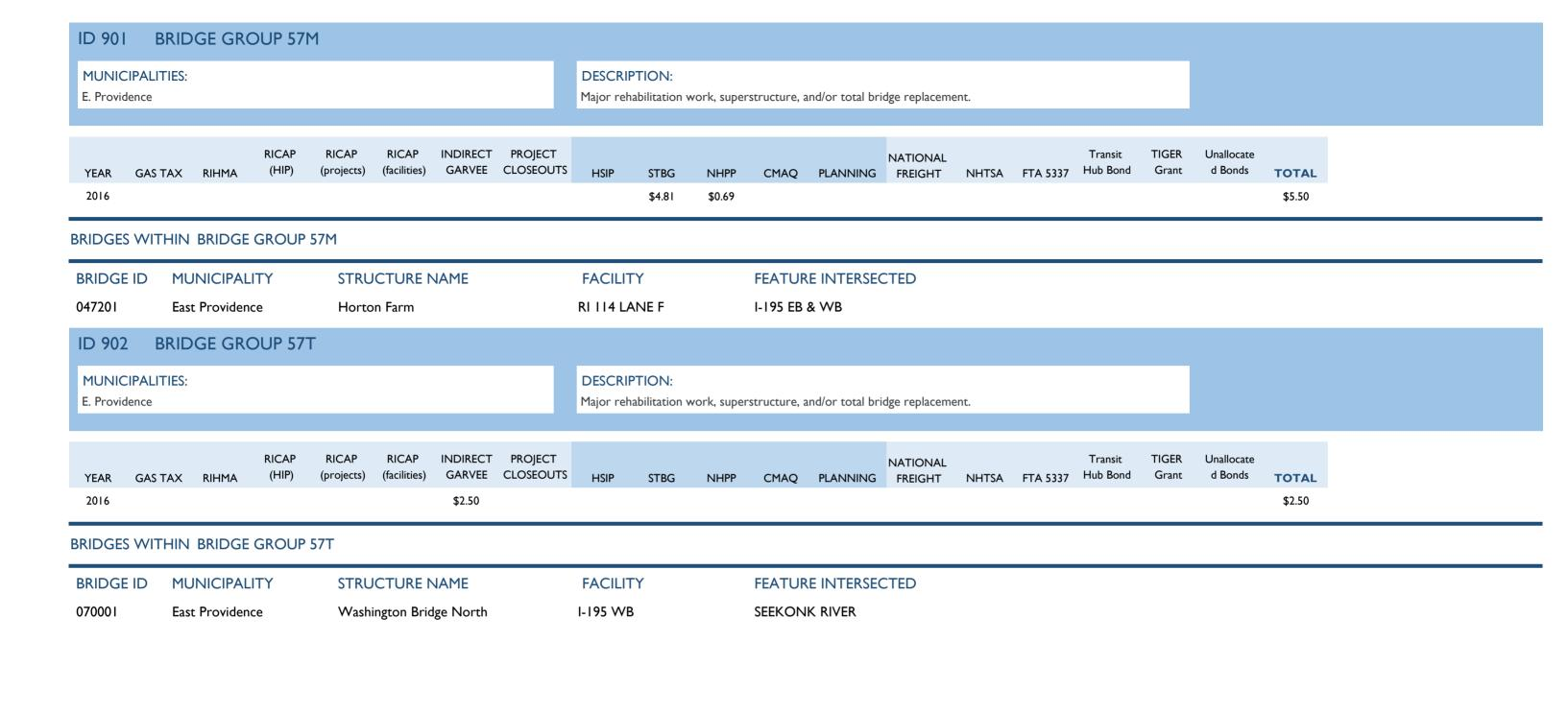
038001 Lincoln Mussey Brook Stone Arch Culvert RI 126 Old RiverRd Mussey Brook

ID 917	BRID	GE GRO	OUP 561	D																
MUNICIPA	ALITIES:							DESCRIF Major reh		vork, supe	rstructure, a	and/or total br	idge replaceme	ent.						
YEAR GA	SAS TAX	RIHMA	RICAP (HIP)	RICAP (projects)	RICAP (facilities)	INDIRECT GARVEE	PROJECT CLOSEOUTS	HSIP	STBG \$1.50	NHPP	CMAQ	PLANNING	NATIONAL FREIGHT	NHTSA	FTA 5337	Transit Hub Bond	TIGER Grant	Unallocate d Bonds	TOTAL \$1.50	
BRIDGES W	VITHIN	BRIDGE	GROUP	56D																
BRIDGE ID) MU	NICIPALI	ITY	STRU	CTURE 1	NAME		FACILIT	Υ		FEATUR	RE INTERSE	CTED		<u> </u>				<u> </u>	
091601	Paw	tucket		Barto	n Street			BARTON	ST		AMTRA	C & P&W RR								
093601	Paw	tucket		Broad	Street RR			RI I I 4 BR	OAD ST		AMTRA	C & P&W RR								
ID 868	BRID	GE GRC	OUP 57																	
MUNICIPA								DESCRIP												
Exeter, Prov	vidence, V	V. Greenwid	ch					Major reh	abilitation v	vork, supe	rstructure, a	and/or total br	idge replaceme	ent.						
YEAR G	AS TAX	RIHMA	RICAP (HIP)	RICAP (projects)	RICAP (facilities)	INDIRECT GARVEE	•	HSIP	STBG	NHPP	CMAQ	PLANNING	NATIONAL FREIGHT	NHTSA	FTA 5337	Transit Hub Bond	TIGER Grant	Unallocate d Bonds	TOTAL	
						\$10.41				\$1.99									\$12.40	
2016						•														
	VITHIN	BRIDGE	GROUP	57																

003801	Exeter	Browning Mill	ARCADIA RD	ROARING BROOK
013101	Providence	Harbor Junction	US I ELMWOOD AV	HAR JUNC BR LINE P&W RR
003401	West Greenwich	Big River	RI 3 NSNCK HILL RD	BIG RIVER

ID 898	B BI	RIDO	GE GRO	OUP 57	С																
MUNIC	CIPALIT	IES:							DESCRIP	TION:											
Johnstor	า								Major reha	abilitation v	vork, supe	rstructure, a	and/or total bri	dge replaceme	ent.						
				RICAP	RICAP	RICAP	INDIRECT	PROJECT						NATIONAL			Transit	TIGER	Unallocate		
YEAR	GAS T	AX	RIHMA	(HIP)	(projects)	(facilities)	GARVEE	CLOSEOUTS	HSIP	STBG	NHPP	CMAQ	PLANNING		NHTSA	FTA 5337	Hub Bond	Grant	d Bonds	TOTAL	
2016										\$0.09	\$0.01									\$0.10	
BRIDGES	S WITH	HIN I	BRIDGE	GROUP	57C																
BRIDGE	E ID	MUN	NICIPAL	.ITY	STRI	JCTURE 1	VAME		FACILIT	Υ		FEATUR	RE INTERSEC	CTED							
032601		Johns	iton		Simm	onsville			SIMMONS	SVILLE AV	/	SIMMON	IS BROOK								
ID 899) BI	RIDO	GE GRO	OUP 57	D																
MUNIC	CIPALIT	IES:							DESCRIP	TION:											
E. Provid	dence								Major reha	abilitation v	vork, supe	rstructure, a	and/or total bri	dge replaceme	ent.						
				RICAP	RICAP	RICAP	INDIRECT	•						NATIONAL			Transit	TIGER	Unallocate		
YEAR	GAS T	AX	RIHMA	(HIP)	(projects)	(facilities)	GARVEE	CLOSEOUTS	HSIP	STBG	NHPP	CMAQ	PLANNING	FREIGHT	NHTSA	FTA 5337	Hub Bond	Grant	d Bonds	TOTAL	
2016										\$0.88	\$0.13									\$1.00	
BRIDGES	S WITH	HIN I	BRIDGE	GROUP	57D																
BRIDGE	E ID	MUN	NICIPAL	.ITY	STR	JCTURE 1	NAME		FACILIT	Υ		FEATUR	RE INTERSEC	CTED							
022401		East	Providen	ce	New	man Ave			RI 152 NE	WMAN A	٩V	TEN MIL	E RIVER								

ID 900	BRID	OGE GRO	OUP 57F																	
MUNICI Richmond	PALITIES:							DESCRIF Major reh		vork, supe	rstructure, a	and/or total bri	dge replacem	ent.						
	GAS TAX	RIHMA	RICAP (HIP)	RICAP (projects)	RICAP (facilities)	INDIRECT GARVEE	PROJECT CLOSEOUTS	HSIP	STBG	NHPP	CMAQ	PLANNING	NATIONAL FREIGHT	NHTSA	FTA 5337	Transit Hub Bond	TIGER Grant	Unallocate d Bonds	TOTAL	
2016									\$2.63	\$0.38									\$3.00	
BRIDGES	WITHIN	I BRIDGE	GROUP	57F																
BRIDGE	ID MU	UNICIPAL	ITY	STRU	CTURE N	NAME		FACILIT	ΓΥ		FEATUR	RE INTERSEC	CTED							
005401	Ric	chmond		First C	Carolina N	orth		RI 112 C	AROLINA		MILL CA	NAL								
005501	Ric	chmond		Second	d Carolina			RI 112 C	AROLINA		MILL CA	NAL								
005601	Ric	chmond		Third	Carolina S	outh		RI 112 C	AROLINA		PAWCA	TUCK RIVER								
ID 918	BRID	OGE GRO	OUP 57L	-																
MUNICI	PALITIES:							DESCRIF	PTION:											
								Major reh	abilitation w	vork, supe	rstructure, a	and/or total bri	dge replacem	ent.						
YEAR	GAS TAX	RIHMA	RICAP (HIP)	RICAP (projects)	RICAP (facilities)	INDIRECT GARVEE	PROJECT CLOSEOUTS	HSIP	STBG	NHPP	CMAQ	PLANNING	NATIONAL FREIGHT	NHTSA	FTA 5337	Transit Hub Bond	TIGER Grant	Unallocate d Bonds	TOTAL	
2016	G/10 17 0 C	Tur II IV	,	u , ,	,			11011	\$0.88	\$0.13	CiviQ	12	TREIGITI	1411137	11/(333/				\$1.00	
DIDOES	\A/IT! !!\	I DDIDGE	CDCLID	F 71																
SKIDGES	WITHIN	I BRIDGE	GROUP	5/L																
BRIDGE	ID MI	UNICIPAL	ITY	STRU	CTURE N	NAME		FACILIT	ΓΥ		FEATUR	RE INTERSEC	CTED							
084101	W	arwick		Gorto	n RR NB			US I NB	BY-PASS		AMTRAK	<								



ID 869 BRIDGE GROUP 58

MUNICIPALITIES:

Coventry, Cranston, E. Greenwich, Hopkinton, Warwick, Burrillville, E. Providence

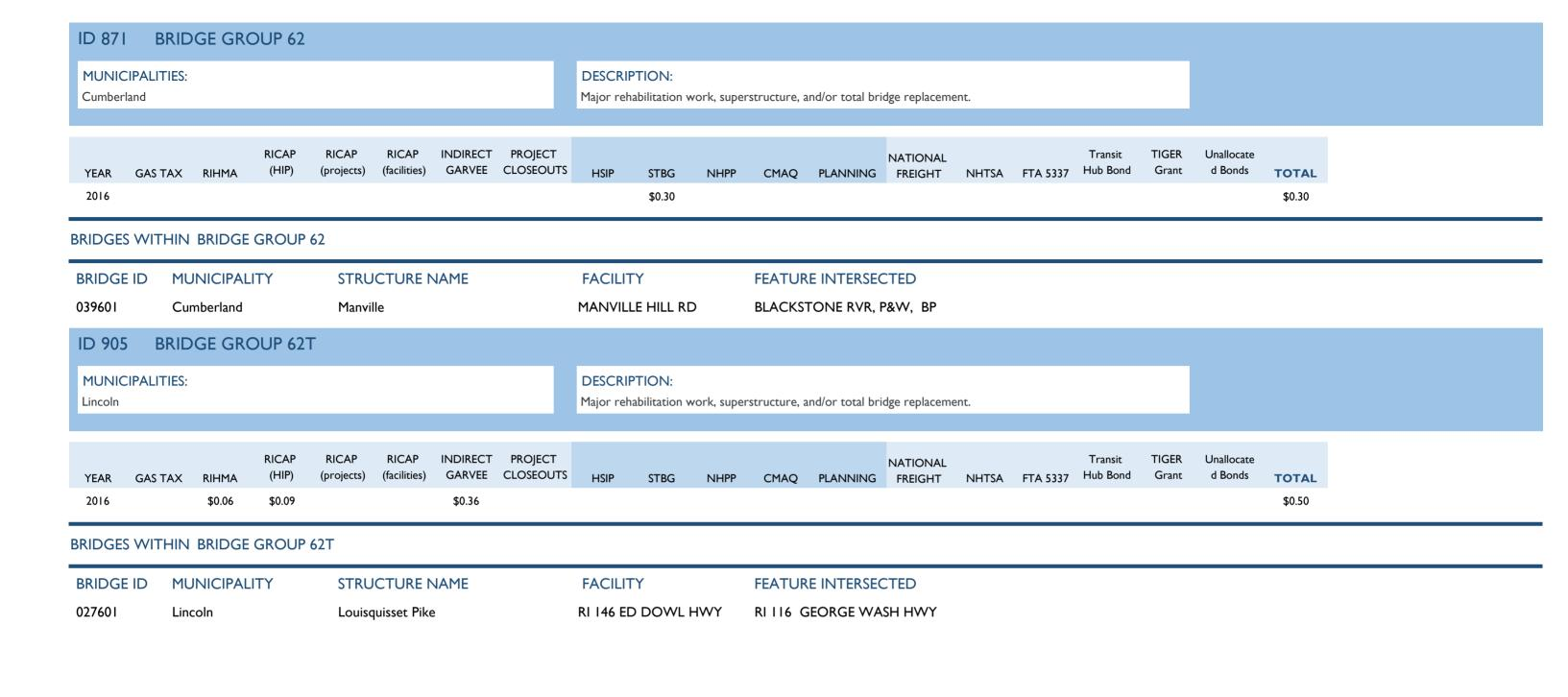
DESCRIPTION:

Major rehabilitation work, superstructure, and/or total bridge replacement.

YEAR	GAS TAX	RIHMA	RICAP (HIP)		PROJECT CLOSEOUTS	HSIP	STBG	NHPP	CMAQ	PLANNING	NATIONAL FREIGHT	NHTSA	FTA 5337	Transit Hub Bond	TIGER Grant	Unallocate d Bonds	TOTAL
2016							\$6.35	\$9.75									\$16.10

BRIDGE ID	MUNICIPALITY	STRUCTURE NAME	FACILITY	FEATURE INTERSECTED
035401	Burrillville	Railroad Ave	RAILROAD AVE	PASCOAG RIVER
084401	Coventry	Barbs Hill Road	BARBS HILL RD	MOOSUP RIVER
067601	Cranston	Park Ave	RI 12 PARK AV	I-95 NB & SB
067701	Cranston	Laurens Street	LAURENS ST	I-95 NB & SB
067801	Cranston	Milford Street	MILFORD ST	I-95 NB & SB
076001	East Greenwich	Division	RI 401 DIVISION ST	RI 4
047101	East Providence	Pawtucket Ave	RI 114 PAWTUCKT AV	I-195 EB & WB
026101	Hopkinton	Wood River	RI 91 CHURCH ST	WOOD RIVER
026201	Hopkinton	Holburton Bridge	RI 91 Altn Brad Rd	Holburton Brook
061801	Warwick	Hillsgrove	SERVICE AV	I-95 NB & SB
063201	Warwick	Lincoln Park South	RI 37 EB	I-95 NB & SB
063301	Warwick	Lincoln Park North	RI 37 WB	I-95 NB & SB
063901	Warwick	Airport Interchange	AIRPORT CONNECTOR	I-95 NB & SB
068201	Warwick	East Ave	RI II3 EAST AV	I-95 NB & SB
068501	Warwick	Cowesett Road	COWESETT RD	I-95 NB & SB

ID 870	BRID	GE GR	OUP 59																	
MUNICI	ΡΔΙ ΙΤΙΕς.							DESCRIP	TION											
Cranston	ALITICS.									vork super	estructure a	and/or total bri	dga raplacam	ant						
Cranston								T lajor Terra	abilicación v	voi k, supei	structure, a	and/or total bill	age replacem							
			RICAP	RICAP	RICAP	INDIRECT	PROJECT						NATIONAL			Transit	TIGER	Unallocate		
YEAR	GAS TAX	RIHMA	(HIP)	(projects)	(facilities)	GARVEE	CLOSEOUTS	HSIP	STBG	NHPP	CMAQ	PLANNING	FREIGHT	NHTSA	FTA 5337	Hub Bond	Grant	d Bonds	TOTAL	
2016										\$0.85									\$0.85	
BRIDGES	WITHIN	BRIDGE	GROUP	59																
BRIDGE	ID MU	JNICIPAL	JTY	STRU	JCTURE I	NAME		FACILIT	Υ		FEATUR	RE INTERSEC	CTED							
092201	Cr	anston		Park /	Ave RR			RI 12 PAR	RK AV		AMTRAK	(
ID 903	BRID	GE GR	OUP 59	В																
MUNICU	DALITIES.							DESCRIP	TION											
MUNICI	PALITIES:							DESCRIP				نيما الممدد المست	dl							
Warwick								Major rena	adilitation w	vork, super	structure, a	and/or total bri	age replacem	ent.						
			RICAP	RICAP	RICAP	INDIRECT	PROJECT						NATIONAL			Transit	TIGER	Unallocate		
YEAR	GAS TAX	RIHMA	(HIP)	(projects)	(facilities)		CLOSEOUTS	HSIP	STBG	NHPP	CMAQ	PLANNING	FREIGHT	NHTSA	FTA 5337	Hub Bond	Grant	d Bonds	TOTAL	
2016										\$1.00									\$1.00	
BRIDGES	WITHIN	BRIDGE	GROUP	59B																
BRIDGE	ID MU	JNICIPAL	JITY	STRU	JCTURE I	NAME		FACILIT	Υ		FEATUR	RE INTERSEC	CTED							
042501	\ \ /-	arwick		Contr	erville Road	d		RI I I 7 CN	NTRVI I E	B.D.	RI 2 RAI	D HILL RD								
042301	***	ai WICK		Cente	er ville ixoax	u		Idi 117 Ci	VIIVALLE	ND	IXI Z DAL	D TILL ND								
ID 904	BRID	GE GR	OUP 59	С																
MUNICI	PALITIES:							DESCRIP												
Providenc	e							Major reha	abilitation w	vork, super	rstructure, a	and/or total bri	dge replacem	ent.						
			DICAD	DICAD	DICAD	INDIRECT	DDOLECT									T	TICER	I lasllasses		
YEAR	GAS TAX	RIHMA	RICAP (HIP)	RICAP (projects)	RICAP (facilities)	INDIRECT GARVEE	PROJECT CLOSEOUTS	HSIP	STBG	NHPP	CMAQ	PLANNING	NATIONAL FREIGHT	NHTSA	FTA 5337	Transit Hub Bond	TIGER Grant	Unallocate d Bonds	TOTAL	
	GAS TAX	KILIFIA	()	(1-1)	(,			1 1311	3100		CHAQ	ILAMMING	FREIGHT	MITISA	117 3337					
2016										\$0.10									\$0.10	
BRIDGES	WITHIN	BRIDGE	GROUP	59C																
BRIDGE	ID MI	JNICIPAL	JTY	STRL	JCTURE I	NAME		FACILIT	Υ		FEATUR	RE INTERSEC	CTED							
										.,			-							
032701	Pro	ovidence		Keser	voir Ave R	VIV.		RI 2 RESE	KVUIK AV	V	AITIKAK	C & P&W RR								



ID 873 BRIDGE GROUP 66

MUNICIPALITIES:

DESCRIPTION:

E. Providence

Major rehabilitation work, superstructure, and/or total bridge replacement.

YEAR	GAS TAX	RIHMA	RICAP (HIP)	RICAP (facilities)	INDIRECT GARVEE	PROJECT CLOSEOUTS	HSIP	STBG	NHPP	CMAQ	PLANNING	NATIONAL FREIGHT	NHTSA	FTA 5337	Transit Hub Bond	Unallocate d Bonds	TOTAL
2016									\$0.45								\$0.45

BRIDGE ID	MUNICIPALITY	STRUCTURE NAME	FACILITY	FEATURE INTERSECTED
072701	Cranston	Wilbur Ave NB	I-295 NB	WILBUR AV
072721	Cranston	Wilbur Ave SB	I-295 SB	WILBUR AV
013401	East Providence	Coles	USIA&RIII4PWTCKTAV	TEN MILE RIVER
064201	Portsmouth	Boyd Lane NB	RI 24 NB	BOYDS LANE
064221	Portsmouth	Boyd Lane SB	RI 24 SB	BOYDS LANE
064501	Portsmouth	Turnpike Ave NB	RI 24 NB	TURNPIKE AV
064521	Portsmouth	Turnpike Ave SB	RI 24 SB	TURNPIKE AV
108101	Providence	Providence River Bridge	I-195 EB & WB	ProvRiver,SoMain&SoWater
064921	Tiverton	Eight Rod Way-Fish Rd SB	RI 24 SB	EIGHT ROD WAY-FISH RD
072201	Warwick	Bald Hill Road NB	I-295 NB	RI 2 BALD HILL RD
081101	Warwick	Meshanticut Brook Culvert I	I-295 NB & SB	MESHANTICUT BROOK

ID 874 BRIDGE	GROUP 67															
MUNICIPALITIES: Warwick					DESCRIPT Major rehal		ork, super	structure, a	nd/or total bri	dge replaceme	nt.					
YEAR GAS TAX RIF 2016	RICAP HMA (HIP)	RICAP RICAP (projects) (facilities		PROJECT CLOSEOUTS	HSIP	STBG	NHPP \$8.78	CMAQ	PLANNING	NATIONAL FREIGHT	NHTSA	FTA 5337	Transit Hub Bond	TIGER Grant	Unallocate d Bonds	TOTAL \$8.78
BRIDGES WITHIN BR	IDGE GROUP 6	7														
024501 Warwick 024601 Warwick 049001 Warwick 049101 Warwick 077001 Warwick 077101 Warwick 077301 Warwick	ck ck ck ck	Pawtuxet Rive Pawtuxet Rive Pawtuxet Rive Pawtuxet Rive Westcott Jefferson Bould Airport	er East er West er So. East er So. West		RI 2 SB BL RI 2 SB BL RI 2 NB BI RI 2 NB BI METRO C AIRPORT AIRPORT DESCRIPT Major rehal	D HLL RE D HLL RE LD HLL R ENTER D CONNEC	D .D .D ORIVE CTOR CTOR	PAWTUX PAWTUX PAWTUX AIRPORT JEFFERSO US I POS		OR	nt.					
YEAR GAS TAX RIF	RICAP HMA (HIP)	RICAP RICAP (projects) (facilities		PROJECT CLOSEOUTS	HSIP	STBG	NHPP \$0.40	CMAQ	PLANNING	NATIONAL FREIGHT	NHTSA	FTA 5337	Transit Hub Bond	TIGER Grant	Unallocate d Bonds	TOTAL \$0.40
BRIDGES WITHIN BR	IDGE GROUP 6	7B														
BRIDGE ID MUNIO 077201 Warwio	CIPALITY	STRUCTURE Collingwood F			FACILITY AIRPORT		CTOR	FEATURI AMTRAK	E INTERSEC	CTED						

ID 908 **BRIDGE GROUP 67T MUNICIPALITIES: DESCRIPTION:** Exeter Major rehabilitation work, superstructure, and/or total bridge replacement. RICAP RICAP RICAP INDIRECT PROJECT TIGER Unallocate Transit NATIONAL (HIP) (facilities) GARVEE CLOSEOUTS NHTSA FTA 5337 Hub Bond Grant d Bonds (projects) YEAR GAS TAX RIHMA HSIP STBG NHPP CMAO PLANNING FREIGHT TOTAL 2016 \$7.00 \$7.00 BRIDGES WITHIN BRIDGE GROUP 67T MUNICIPALITY **FACILITY BRIDGE ID** STRUCTURE NAME **FEATURE INTERSECTED** 059201 Tefft Hill Trail NB I-95 NB TEFFT HILL TRAIL Exeter 059221 Exeter Tefft Hill Trail SB I-95 SB TEFFT HILL TRAIL ID 876 **BRIDGE GROUP 69 MUNICIPALITIES: DESCRIPTION:** N. Kingstown, Cranston, Westerly, Providence, Foster, E. Providence, Coventry, Major rehabilitation work, superstructure, and/or total bridge replacement. Hopkinton, Richmond RICAP INDIRECT PROJECT Unallocate RICAP RICAP Transit TIGER NATIONAL (projects) (facilities) GARVEE CLOSEOUTS GAS TAX RIHMA (HIP) HSIP STBG CMAQ PLANNING FREIGHT NHTSA FTA 5337 Hub Bond Grant d Bonds TOTAL YEAR NHPP 2016 \$1.50 \$3.50 \$5.00 **BRIDGES WITHIN BRIDGE GROUP 69**

BRIDGE ID	MUNICIPALITY	STRUCTURE NAME	FACILITY	FEATURE INTERSECTED
030701	Burrillville	Shippee	RI 98 SHRMN FRM RD	NIPMUC RIVER
076601	East Greenwich	South County Trail	RI 2 SO COUNTY TR	RI 4
001101	North Kingstown	C.L. Hussey Memorial	US IA BSTN NCK RD	WICKFORD COVE
034801	Providence	Glenbridge Ave	GLENBRIDGE AV	WOONASQT RVR & BIKE PATH
066001	Providence	West Elmwood RR	I-95 NB & SB	AMTRAK
097801	Providence	Smith Street	US 44 SMITH ST	MOSHASSUCK RIVER
084001	Warwick	Main Street	RI II3 MAIN AV	US I POST RD
050001	Woonsocket	Hamlet Avenue	RI 122 HAMLET AVE	BLACKSTONE RIVER

ID 924	BRID	GE GRO	OUP 69	A																
MUNICIPA									CRIPTION: r rehabilitation work, superstructure, and/or total bridge replacement.											
YEAR GA 2016	AS TAX	RIHMA	RICAP (HIP)	RICAP (projects)	RICAP (facilities)	INDIRECT GARVEE	PROJECT CLOSEOUTS	HSIP	STBG \$0.17	NHPP \$0.40	CMAQ	PLANNING	NATIONAL FREIGHT	NHTSA	FTA 5337	Transit Hub Bond	TIGER Grant	Unallocate d Bonds	TOTAL \$0.58	
BRIDGES W	BRIDGES WITHIN BRIDGE GROUP 69A																			
BRIDGE ID 085201 085601	Wes	VICIPAL terly terly	ITY	Variet	OCTURE November 19	d		FACILIT RI 78 WE RI 78 WE	ST BY-PAS		CANAL	RE INTERSE STREET DFRD RD &								
ID 926		GE GRO	OUP 69	D				D ES CO UD	TION											
MUNICIPA							DESCRIP Major reha		vork, supe	rstructure, and/or total bridge replacement.										
YEAR GA 2016	AS TAX	RIHMA	RICAP (HIP)	RICAP (projects)	RICAP (facilities)	INDIRECT GARVEE	PROJECT CLOSEOUTS	HSIP	STBG	NHPP \$0.56	CMAQ	PLANNING	NATIONAL FREIGHT \$0.24	NHTSA	FTA 5337	Transit Hub Bond	TIGER Grant	Unallocate d Bonds	TOTAL \$0.80	
BRIDGES W	BRIDGES WITHIN BRIDGE GROUP 69D																			
BRIDGE ID	MUI	MUNICIPALITY STRUCTURE NAME			FACILITY			FEATURE INTERSECTED												
007101		·						FLAT RIVER RESERVOIR												
008001 020801		entry Providen	ce	Hopki Hunts	ins Hollow Mills	,		Hopkins F			Roaring E									

HEMLOCK BROOK

BRUSHY BROOK

WOOD RIVER

RI 94 FOSTER CTRRD

RI 3&138 NSNCKHLRD

RI 3&138 NSNCKHLRD

021301

004601

004501

Foster

Hopkinton

Richmond

Spears

Hope Valley

Wyoming

BRIDGE GROUP 69TH ID 920 **MUNICIPALITIES: DESCRIPTION:** Providence Major rehabilitation work, superstructure, and/or total bridge replacement. RICAP RICAP RICAP INDIRECT PROJECT TIGER Unallocate Transit NATIONAL (HIP) (facilities) GARVEE CLOSEOUTS CMAQ PLANNING FREIGHT NHTSA FTA 5337 Hub Bond Grant d Bonds (projects) TOTAL YEAR GAS TAX RIHMA HSIP STBG NHPP 2016 \$2.20 \$2.20 BRIDGES WITHIN BRIDGE GROUP 69TH MUNICIPALITY STRUCTURE NAME **FACILITY BRIDGE ID FEATURE INTERSECTED** US 6 North I-295 NB US 6 073701 Johnston ID 877 **BRIDGE GROUP 70 MUNICIPALITIES: DESCRIPTION:** E. Providence, S. Kingstown, Narragansett Major rehabilitation work, superstructure, and/or total bridge replacement. RICAP INDIRECT PROJECT Unallocate RICAP RICAP TIGER NATIONAL Transit (projects) (facilities) GARVEE CLOSEOUTS CMAQ PLANNING FREIGHT NHTSA FTA 5337 Hub Bond (HIP) Grant d Bonds GAS TAX RIHMA STBG NHPP TOTAL YEAR 2016 \$2.65 \$3.08 \$5.73 **BRIDGES WITHIN BRIDGE GROUP 70** BRIDGE ID MUNICIPALITY STRUCTURE NAME **FACILITY FEATURE INTERSECTED**

DIVID OF 1D	TIOTALCII / LETT I	STRUCTURETARILE	TACILITY	TE/ (TORE II VI ERSECTED
047501	East Providence	East Shore Expressway	I-195 LANE E	US 6 WARREN AV
047601	East Providence	McCormick Quarry	RI 114 E SHORE EXP	US 6 WARREN AV
048301	Narragansett	Woodruff Ave	WOODRUFF AV	US I POST RD
077701	Providence	Pleasant Valley Parkway	DEAN ST	WOONASQUATUCKET RIVER
048401	South Kingstown	Salt Pond Road NB	US I POST RD NB	SALT POND RD
048421	South Kingstown	Salt Pond Road SB	US I POST RD SB	SALT POND RD
048501	South Kingstown	Silver Spring Cove NB	US I NB POST RD	SILVER SPRING COVE
048521	South Kingstown	Silver Spring Cove SB	US I SB POST RD	SILVER SPRING COVE
048601	South Kingstown	Pond Street NB	US I NB POST RD	POND ST
048621	South Kingstown	Pond Street SB	US I SB POST RD	POND ST

ID 910	В	RID	GE GR	OUP 7	70A												
MUNIC Smithfie	DESCRIPTION: Major inhabitisation work, superstructure, and/or road bindge replacement. Gay Tax Radia Ricar R																
YEAR 2016	Cac Tax Rahe Rich																
BRIDGE	S WIT	HIN	BRIDG	E GROL	JP 70	A											
BRIDGE 079201	: ID			LITY			NAME										
MUNIC			GE GR	OUP 7	70B				vork, super	structure, a	ınd/or total brid	dge replacem	ent.				
YEAR 2016	GAS T	ГАХ	RIHMA					HSIP	NHPP	CMAQ		FREIGHT	NHTSA	FTA 5337			
BRIDGE	S WIT	HIN	BRIDG	E GROL	JP 70	В											
BRIDGE 044901		Nor	ch Smith	field			NAME										
MUNIC N. Smith	IPALIT		GE GR	OUP 7	70C				vork, super	structure, a	and/or total brid	dge replacem	ent.				
YEAR 2016	GAS T	ГАХ	RIHMA					HSIP		CMAQ			NHTSA	FTA 5337			
BRIDGE	WIT	HIN	BRIDG	E GROL	JP 70	С											
BRIDGE 027301	ID								PK			CTED					

ID 878	BRID	GE GR	OUP 71																	
MUNICII W. Green								DESCRIP Major reha		vork, supe	rstructure, a	and/or total bri	idge replaceme	ent.						
YEAR 2016	GAS TAX	RIHMA	RICAP (HIP)	RICAP (projects)	RICAP (facilities)	INDIRECT GARVEE	PROJECT CLOSEOUTS	HSIP	STBG	NHPP \$3.80	CMAQ	PLANNING	NATIONAL FREIGHT	NHTSA	FTA 5337	Transit Hub Bond	TIGER Grant	Unallocate d Bonds	TOTAL \$3.80	
BRIDGES	WITHIN	BRIDGE	GROUP	71																
BRIDGE	ID MU	JNICIPAL	.ITY	STRU	ICTURE 1	NAME		FACILIT	Υ		FEATUR	E INTERSE	CTED							
058901	We	est Greenv	vich	Victor	y Highway	,		RI 102 VI	CTORY H	WY	I-95 NB 8	& SB								
ID 879	BRID	GE GR	OUP 75																	
MUNICII Providence								DESCRIP Major reha		vork, supe	rstructure, a	and/or total bri	idge replaceme	ent.						
YEAR 2016	GAS TAX	RIHMA	RICAP (HIP)	RICAP (projects)	RICAP (facilities)	INDIRECT GARVEE	PROJECT CLOSEOUTS	HSIP	STBG	NHPP \$1.80	CMAQ	PLANNING	NATIONAL FREIGHT	NHTSA	FTA 5337	Transit Hub Bond	TIGER Grant	Unallocate d Bonds	TOTAL \$1.80	
BRIDGES	WITHIN	BRIDGE	GROUP	75																
BRIDGE	ID MU	JNICIPAL	.ITY	STRU	ICTURE 1	NAME		FACILIT	Υ		FEATUR	E INTERSE	CTED							
057501	Pro	ovidence		Atwel	ls Ave			ATWELLS	S AV		I-95 RAM	1PS BC&CA								
	_																			

DIVID OF 1D	TIOTALCII / LETT I	STROCTORETURIE	17 CILIT	TEXTORE INTEROCCTED
057501	Providence	Atwells Ave	ATWELLS AV	I-95 RAMPS BC&CA
057601	Providence	Atwells Ave Ramp East	RAMP BR-4	I-95 RAMP BC
058301	Providence	Ramp DB Civic Center	RAMP DB	AMTRAK,CITY STS,WOON RVR
070101	Providence	Smith Street	US 44 SMITH ST	I-95 NB & SB
070301	Providence	Louisquisset Pike	RI 146 LSQSST PK	I-95 NB & SB
070601	Providence	Chalkstone RR	I-95 NB & SB	AMTRAK & P&W RR
070701	Providence	Ashburton Street	I-95 NB & SB	RI 246 EB (ASHBURTON ST)
070801	Providence	Charles Street	I-95 NB & SB	RI 246 WB(CHARLES ST)

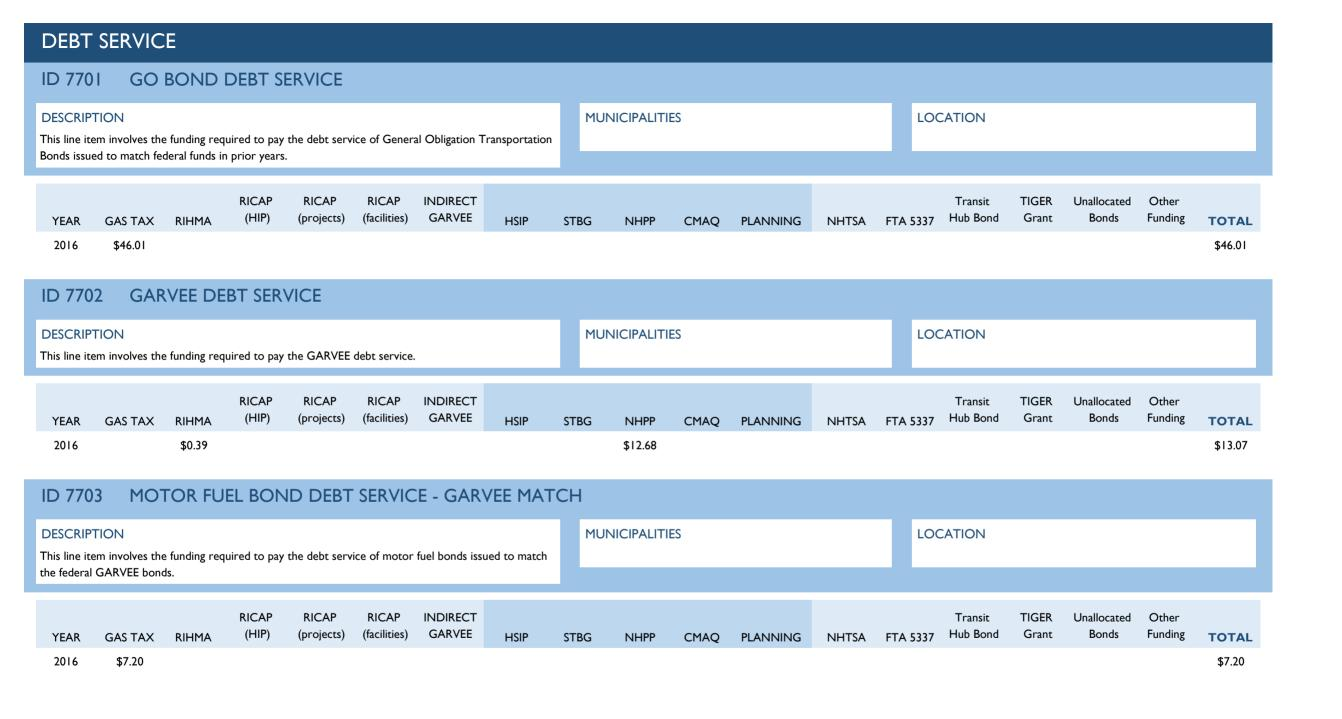
MUNICIPALITIES: Providence Providence P	ID 91	2 BRII	DGE GRO	OUP 75	Т														
YEAR GAS TAX RIHMA (HIP) (projects) (facilities) GARVEE CLOSEOUTS HSIP STBG NHPP CMAQ PLANNING FREIGHT NHTSA FTA 5337 Hub Bond Grant d Bonds TOTAL \$4.40 S14.40 S14			S:								vork, super	structure, a	nd/or total brid	dge replaceme	ent.				
BRIDGE ID MUNICIPALITY STRUCTURE NAME FACILITY FEATURE INTERSECTED 057801 Providence Providence Viaduct I-95 NB & SB US 6,WOON RVR,AMTRAK TOTAL ALLOCATION: 6/10 PROJECT YEAR GAS TAX RIHMA (HIP) RICAP (projects) (facilities) FACILITY FEATURE INTERSECTED US 6,WOON RVR,AMTRAK TOTAL ALLOCATION: FREIGHT NHTSA FTA 5337 Transit TIGER Unallocate of Bonds TOTAL S195.70 TOTAL ALLOCATION: BRIDGE CAPITAL PROGRAM TOTAL ALLOCATION: BRIDGE CAPITAL PROGRAM TOTAL ALLOCATION: BRIDGE CAPITAL PROGRAM TOTAL GAS TAX RIHMA (HIP) RICAP (projects) (facilities) GARVEE CLOSEOUTS HSIP STBG NHPP CMAQ PLANNING REGIGNT NHTSA FTA 5337 Hub Bond Grant TIGER Unallocate of Bonds TOTAL GARVEE CLOSEOUTS HSIP STBG NHPP CMAQ PLANNING FREIGHT NHTSA FTA 5337 Hub Bond Grant TOTAL delaborate of Bonds TOTAL delaborate of		GAS TAX	RIHMA				GARVEE		HSIP	STBG	NHPP	CMAQ			NHTSA	FTA 5337			
O57801 Providence Providence Viaduct I-95 NB & SB US 6,WOON RVR,AMTRAK TOTAL ALLOCATION: 6/10 PROJECT YEAR GAS TAX RIHMA (HIP) RICAP (projects) (facilities) GARVEE CLOSEOUTS HSIP STBG NHPP CMAQ PLANNING FREIGHT NHTSA FTA 5337 Transit Hub Bond Grant d Bonds TOTAL TOTAL ALLOCATION: BRIDGE CAPITAL PROGRAM TOTAL GAS TAX RIHMA (HIP) RICAP (projects) RICAP (projects) RICAP (facilities) GARVEE CLOSEOUTS HSIP STBG NHPP CMAQ PLANNING FREIGHT NHTSA FTA 5337 Transit TIGER Grant d Bonds TOTAL TOTAL ALLOCATION: BRIDGE CAPITAL PROGRAM TOTAL GAS TAX RIHMA (HIP) RICAP (projects) RICAP (projects) RICAP (facilities) GARVEE CLOSEOUTS HSIP STBG NHPP CMAQ PLANNING FREIGHT NHTSA FTA 5337 Transit TIGER Grant d Bonds TOTAL TOTAL GAS TAX RIHMA (HIP) RICAP (projects) RICAP (facilities) GARVEE CLOSEOUTS HSIP STBG NHPP CMAQ PLANNING FREIGHT NHTSA FTA 5337 Transit Hub Bond Grant d Bonds TOTAL	BRIDGE	S WITHIN	N BRIDGE	GROUP	75T														
YEAR GAS TAX RIHMA (HIP) (projects) (facilities) GARVEE CLOSEOUTS HSIP STBG NHPP CMAQ PLANNING FREIGHT NHTSA FTA 5337 Hub Bond Grant d Bonds TOTAL 1 Transit TIGER Unallocate d Bonds TOTAL 2016 \$195.70 1 TOTAL ALLOCATION: BRIDGE CAPITAL PROGRAM 1 RICAP RICAP (FICAP (FICAP) (ITY															
YEAR GAS TAX RIHMA (HIP) (projects) (facilities) GARVEE CLOSEOUTS HSIP STBG NHPP CMAQ PLANNING FREIGHT NHTSA FTA 5337 Hub Bond Grant d Bonds TOTAL \$195.70 TOTAL ALLOCATION: BRIDGE CAPITAL PROGRAM RICAP RICAP RICAP RICAP (Facilities) GARVEE CLOSEOUTS HSIP STBG NHPP CMAQ PLANNING FREIGHT NHTSA FTA 5337 Hub Bond Grant d Bonds TOTAL NATIONAL FREIGHT NHTSA FTA 5337 Hub Bond Grant d Bonds TOTAL NATIONAL FREIGHT NHTSA FTA 5337 Hub Bond Grant d Bonds TOTAL	ТОТ	AL ALLO	CATION	\ :	6/10 PRC	OJECT													
RICAP RICAP INDIRECT PROJECT YEAR GAS TAX RIHMA (HIP) (projects) (facilities) GARVEE CLOSEOUTS HSIP STBG NHPP CMAQ PLANNING FREIGHT NHTSA FTA 5337 Hub Bond Grant d Bonds TOTAL		GAS TAX	RIHMA				GARVEE		HSIP	STBG	NHPP	CMAQ	PLANNING		NHTSA	FTA 5337			
YEAR GAS TAX RIHMA (HIP) (projects) (facilities) GARVEE CLOSEOUTS HSIP STBG NHPP CMAQ PLANNING FREIGHT NHTSA FTA 5337 Hub Bond Grant d Bonds TOTAL	ТОТ	AL ALLC	CATION	N :	BRIDGE	CAPITA	L PROG	RAM											
		GAS TAX		(HIP)			GARVEE	CLOSEOUTS	HSIP			CMAQ	PLANNING	FREIGHT	NHTSA	FTA 5337			

BRIDGE PRESERVATION	
ID 7201 BRIDGE INSPECTION	
DESCRIPTION This line item involves the inspection of bridges throughout the state.	MUNICIPALITIES LOCATION Statewide
RICAP RICAP RICAP INDIRECT YEAR GAS TAX RIHMA (HIP) (projects) (facilities) GARVEE HSIP 2016	STBG NHPP CMAQ PLANNING NHTSA FTA 5337 Hub Bond Grant Bonds Funding TOTAL \$6.75 \$2.25 \$9.00
ID 7202 EXPANSION JOINT CLEANING/SPOT PAINTING	
DESCRIPTION This line item involves bridge preventive maintenance activities such as joint cleaning and repair and spot painting.	MUNICIPALITIES LOCATION Statewide
RICAP RICAP RICAP INDIRECT YEAR GAS TAX RIHMA (HIP) (projects) (facilities) GARVEE HSIP	Transit TIGER Unallocated Other STBG NHPP CMAQ PLANNING NHTSA FTA 5337 Hub Bond Grant Bonds Funding TOTAL
2016	\$1.95 \$0.65
ID 7203 BRIDGE PERMITS	
DESCRIPTION This line item involves the staff work reviewing oversize/overweight truck permit applications.	MUNICIPALITIES LOCATION
RICAP RICAP RICAP INDIRECT YEAR GAS TAX RIHMA (HIP) (projects) (facilities) GARVEE HSIP	Transit TIGER Unallocated Other STBG NHPP CMAQ PLANNING NHTSA FTA 5337 Hub Bond Grant Bonds Funding TOTAL
2016 \$0.10	\$0.10

TOT	AL ALLO	CATIO	N:	BRIDGE	PRESER	VATION												
YEAR	GAS TAX	RIHMA	RICAP (HIP)	RICAP (projects)	RICAP (facilities)	INDIRECT GARVEE	HSIP	STBG	NHPP	CMAQ	PLANNING	NHTSA	FTA 5337	Transit Hub Bond	TIGER Grant	Unallocate d Bonds	Other Funding	TOTAL
2016	\$0.10							\$8.70	\$2.90									\$11.70

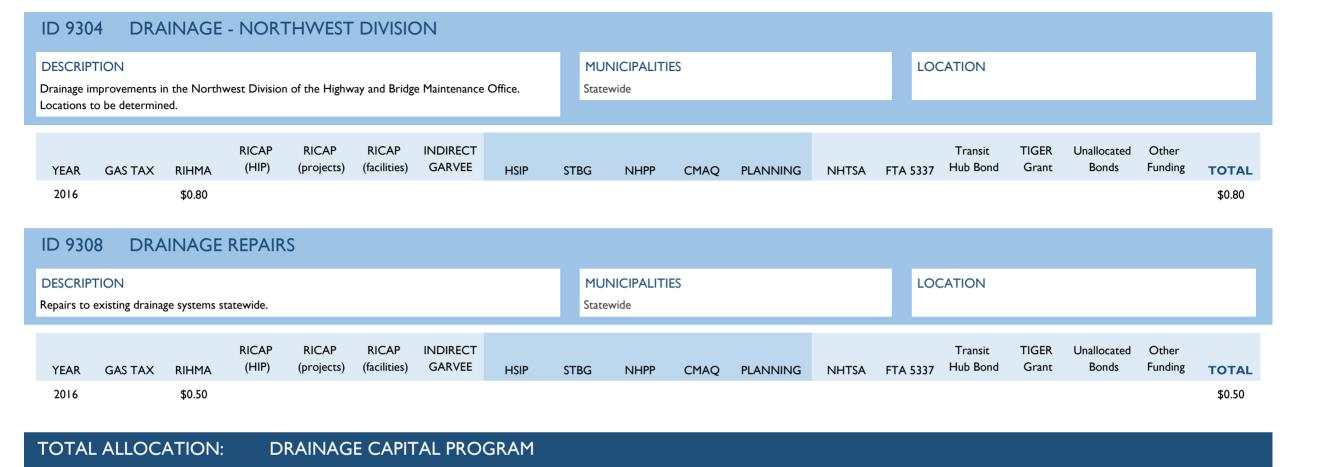
CON	TINGEN	ICY - II	NFLAT	ION														
ID 142	7 COI	NTINGE	NCY - I	NFLATIO	NC													
DESCRIP* This funding	TION g has been set	aside for un	anticipated r	epair or repla	cement costs	for transporta	tion assets.	MU	NICIPALITIE	ES			LOC	CATION				
YEAR	GAS TAX	RIHMA	RICAP (HIP)	RICAP (projects)	RICAP (facilities)	INDIRECT GARVEE	HSIP	STBG	NHPP	CMAQ	PLANNING	NHTSA	FTA 5337	Transit Hub Bond	TIGER Grant	Unallocated Bonds	Other Funding	TOTAL
2016	\$1.00								\$0.66									\$1.66

TOTA	AL ALLO	CATION	1 :	CONTIN	IGENCY	' - INFLA	TION											
YEAR	GAS TAX	RIHMA	RICAP (HIP)	RICAP (projects)	RICAP (facilities)	INDIRECT GARVEE	HSIP	STBG	NHPP	CMAQ	PLANNING	NHTSA	FTA 5337	Transit Hub Bond	TIGER Grant	Unallocate d Bonds	Other Funding	TOTAL
2016	\$1.00								\$0.66									\$1.66



TOT	AL ALLO	CATIO	N:	DEBT SE	RVICE													
YEAR	GAS TAX	RIHMA	RICAP (HIP)	RICAP (projects)	RICAP (facilities)	INDIRECT GARVEE	HSIP	STBG	NHPP	CMAQ	PLANNING	NHTSA	FTA 5337	Transit Hub Bond	TIGER Grant	Unallocate d Bonds	Other Funding	TOTAL
2016	\$53.21	\$0.39							\$12.68									\$66.28

DRAINAGE CAPITAL PROGRAM		
ID 2029 STATEWIDE DRAINAGE IMPROVEMENTS 2014 - TO	WER HILL ROAD	
DESCRIPTION In-kind replacement of deteriorated closed drainage system.	MUNICIPALITIES North Kingstown	LOCATION Hamilton Allenton Road to Route 4 intersection
YEAR GAS TAX RIHMA (HIP) (projects) (facilities) GARVEE HSIP 2016 \$0.43	STBG NHPP CMAQ PLANNING NHTSA F	Transit TIGER Unallocated Other TA 5337 Hub Bond Grant Bonds Funding TOTAL \$0.43
ID 9302 DRAINAGE - KENT DIVISION		
DESCRIPTION Drainage improvements in the Kent Division of the Highway and Bridge Maintenance Office. Locations to be determined.	MUNICIPALITIES Statewide	LOCATION
RICAP RICAP RICAP INDIRECT YEAR GAS TAX RIHMA (HIP) (projects) (facilities) GARVEE HSIP 2016 \$0.75	STBG NHPP CMAQ PLANNING NHTSA F	Transit TIGER Unallocated Other TA 5337 Hub Bond Grant Bonds Funding TOTAL \$0.75
ID 9303 DRAINAGE - NEWPORT DIVISION		
DESCRIPTION Drainage improvements in the Newport Division of the Highway and Bridge Maintenance Office. Locations to be determined.	MUNICIPALITIES Statewide	LOCATION
RICAP RICAP RICAP INDIRECT YEAR GAS TAX RIHMA (HIP) (projects) (facilities) GARVEE HSIP	STBG NHPP CMAQ PLANNING NHTSA F	Transit TIGER Unallocated Other TA 5337 Hub Bond Grant Bonds Funding TOTAL
2016 \$0.75		\$0.75



Transit

Hub Bond

NHTSA FTA 5337

TIGER

Grant

Unallocate

d Bonds

Other

Funding

TOTAL \$3.23

RICAP

(HIP)

YEAR

2016

GAS TAX

RIHMA

\$3.23

RICAP

(projects)

RICAP

(facilities)

INDIRECT

GARVEE

HSIP

STBG

NHPP

CMAO

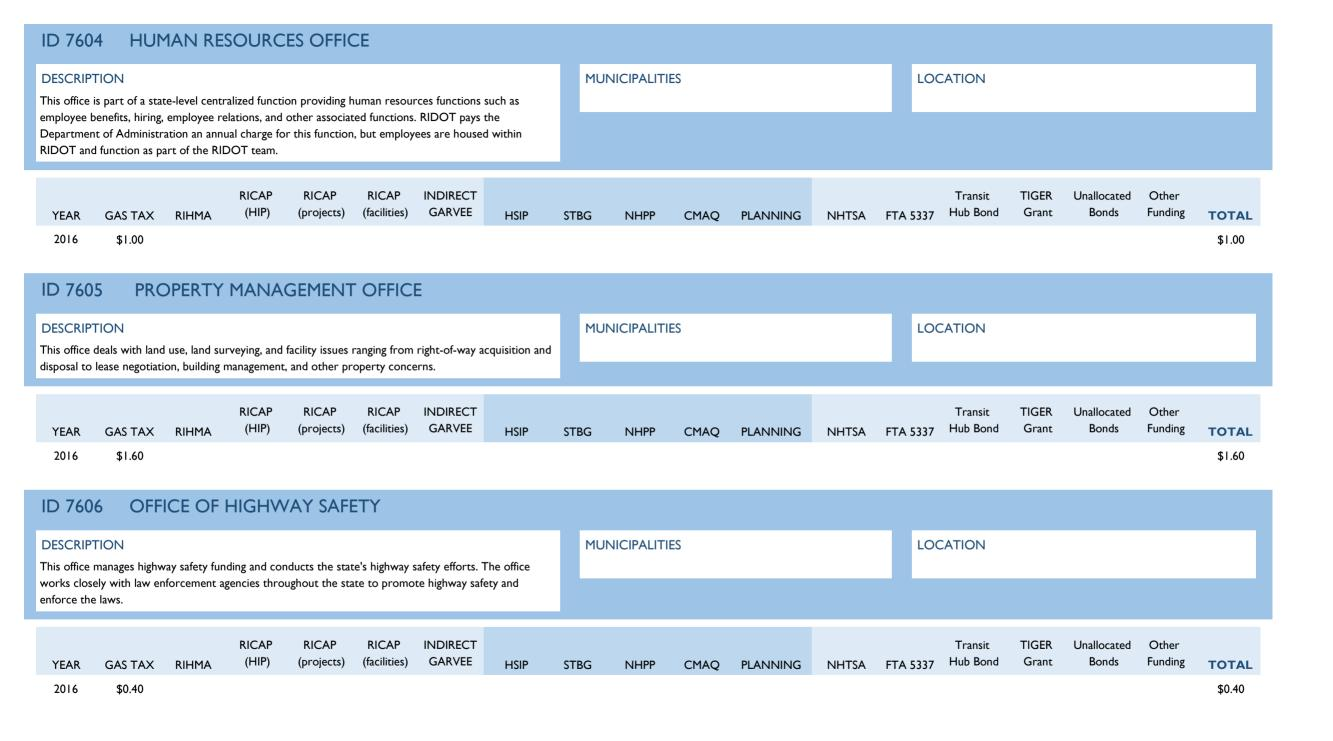
PLANNING

DRAI	NAGE M	1AINTE	NANC	CE														
ID 740	2015	AND F	PRIOR L	EVEL														
	TION baseline that rece, including str	•	•	-	and prior yea	rs allocated to	drainage	MUI State	NICIPALITI wide	ES			LOC	CATION				
YEAR 2016	GAS TAX	RIHMA \$2.00	RICAP (HIP)	RICAP (projects)	RICAP (facilities)	INDIRECT GARVEE	HSIP	STBG	NHPP	CMAQ	PLANNING	NHTSA	FTA 5337	Transit Hub Bond	TIGER Grant	Unallocated Bonds	Other Funding	TOTAL \$2.00
ID 740		EET SW	EEPING	BEYON	D CURI	RENT LEV	/EL											
DESCRIP This line it	PTION em includes str	eet sweeping	g to maintain	the highway	drainage syst	em.		MUN	VICIPALITI wide	ES			LOC	CATION				
YEAR 2016	GAS TAX	RIHMA \$0.10	RICAP (HIP)	RICAP (projects)	RICAP (facilities)	INDIRECT GARVEE	HSIP	STBG	NHPP	CMAQ	PLANNING	NHTSA	FTA 5337	Transit Hub Bond	TIGER Grant	Unallocated Bonds	Other Funding	TOTAL \$0.10
ID 740	3 CAT	CH BAS	SIN CLE	ANING,	INSPEC	TION, A	ND REP	AIR										
DESCRIP This line it cleaning.	PTION em includes wo	ork to mainta	in the highw	ay drainage sy	stem such as	s catch basin in	spection and		NICIPALITI wide	ES			LOC	CATION				
YEAR	GAS TAX	RIHMA	RICAP (HIP)	RICAP (projects)	RICAP (facilities)	INDIRECT GARVEE	HSIP	STBG	NHPP	CMAQ	PLANNING	NHTSA	FTA 5337	Transit Hub Bond	TIGER Grant	Unallocated Bonds	Other Funding	TOTAL
2016		\$2.40																\$2.40

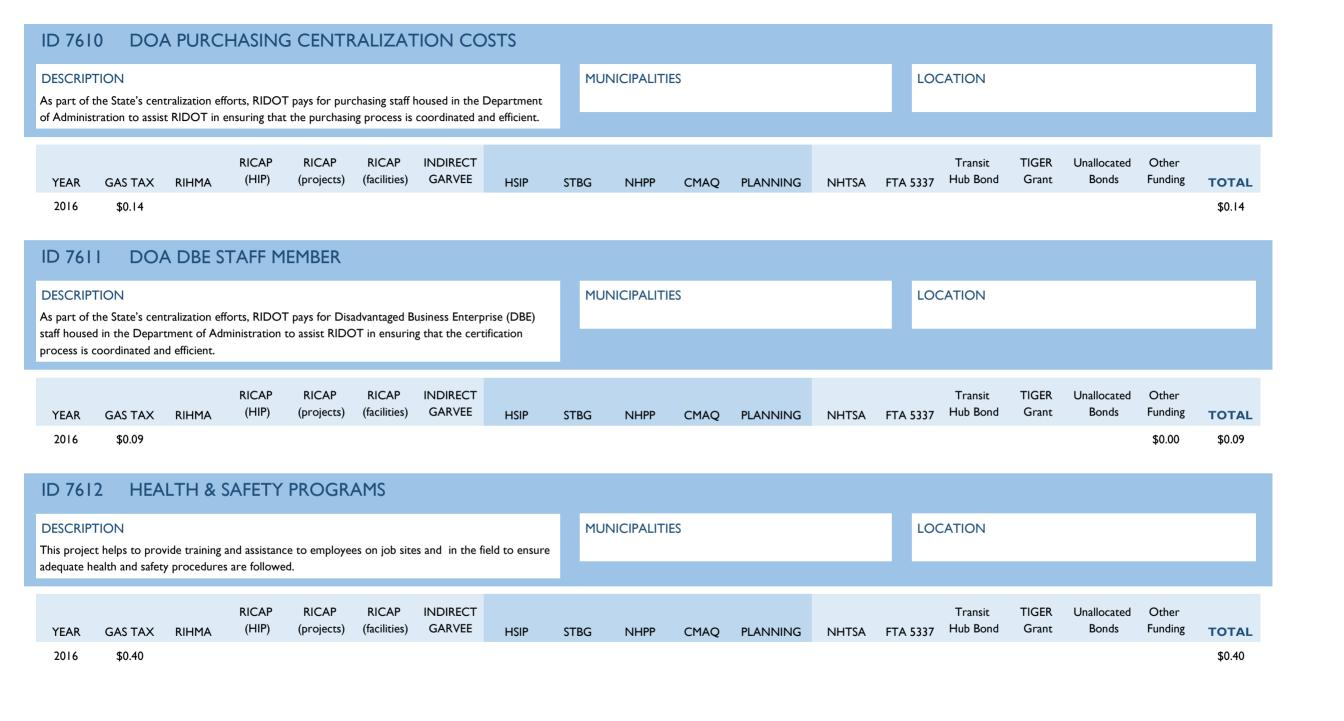
ID 7404 IMMEDIATE ACTION	
DESCRIPTION	MUNICIPALITIES LOCATION
This line item includes immediate action work necessary to maintain the highway drainage system.	Statewide Various
RICAP RICAP INDIRECT	Transit TIGER Unallocated Other
YEAR GAS TAX RIHMA (HIP) (projects) (facilities) GARVEE HSIP	STBG NHPP CMAQ PLANNING NHTSA FTA 5337 Hub Bond Grant Bonds Funding TOTAL
2016 \$0.50	\$0.50

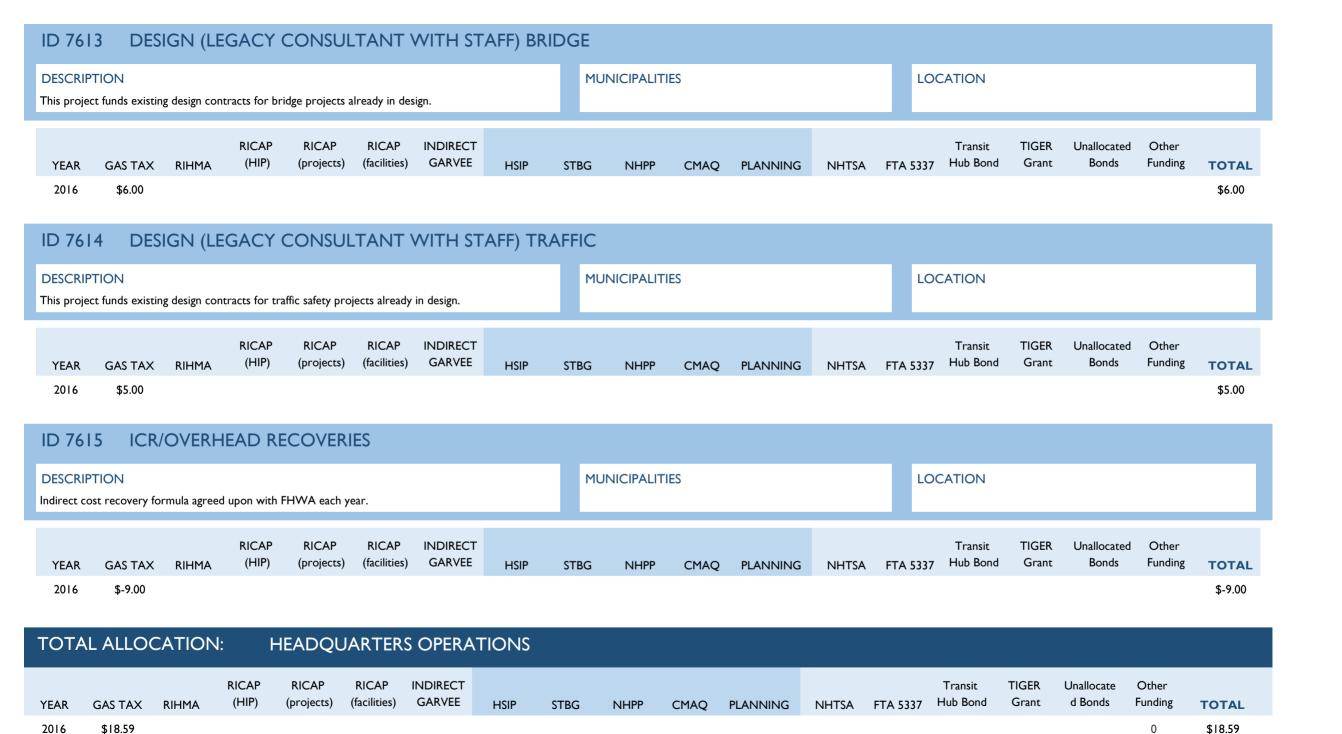
TOTA	AL ALLO	CATIO	N :	DRAINA	GE MAII	NTENAN	ICE											
YEAR	GAS TAX	RIHMA	RICAP (HIP)	RICAP (projects)	RICAP (facilities)	INDIRECT GARVEE	HSIP	STBG	NHPP	CMAQ	PLANNING	NHTSA	FTA 5337	Transit Hub Bond	TIGER Grant	Unallocate d Bonds	Other Funding	TOTAL
2016		\$5.00																\$5.00

HEADQUARTERS OPERATIONS	
ID 7601 DIRECTOR'S OFFICE	
DESCRIPTION This line item includes funds related to the administration of RIDOT.	MUNICIPALITIES LOCATION
RICAP RICAP RICAP INDIRECT YEAR GAS TAX RIHMA (HIP) (projects) (facilities) GARVEE HSIP 2016 \$1.25	STBG NHPP CMAQ PLANNING NHTSA FTA 5337 Hub Bond Grant Bonds Funding TOTAL \$1.25
ID 7602 PRESS OFFICE OFFICE	
DESCRIPTION This office is responsible for developing public information and presentations, along with responding to press queries and providing press releases. The office maintains the Department's website and associate documents.	
RICAP RICAP RICAP INDIRECT YEAR GAS TAX RIHMA (HIP) (projects) (facilities) GARVEE HSIP 2016 \$0.75	Transit TIGER Unallocated Other STBG NHPP CMAQ PLANNING NHTSA FTA 5337 Hub Bond Grant Bonds Funding TOTAL \$0.75
ID 7603 LEGAL OFFICE	
DESCRIPTION This office, headed by the Assistant Director for Legal Services, is in charge of all issues surrounding ongoing or potential litigation, legal claims, and any other process or document requiring legal review or advice.	MUNICIPALITIES LOCATION
RICAP RICAP RICAP INDIRECT YEAR GAS TAX RIHMA (HIP) (projects) (facilities) GARVEE HSIP	Transit TIGER Unallocated Other STBG NHPP CMAQ PLANNING NHTSA FTA 5337 Hub Bond Grant Bonds Funding TOTAL

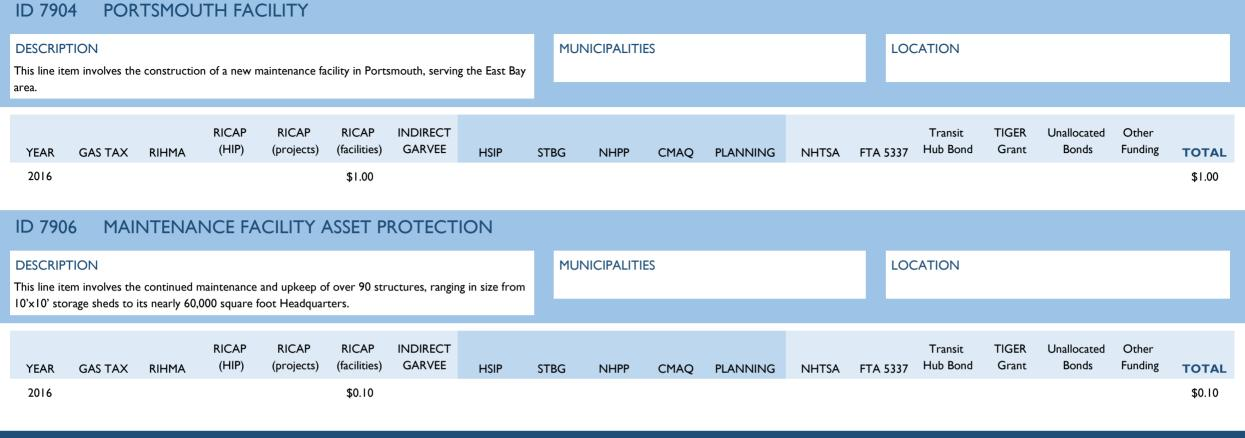


ID 7607 **EXTERNAL AUDIT OFFICE DESCRIPTION MUNICIPALITIES** LOCATION This office provides the audit function to review billings and associated documents submitted by contractors and consultants to ensure all applicable financial protocols have been met prior to the closeout of projects and issuance of retainage payments. RICAP **RICAP RICAP** INDIRECT Transit **TIGER** Unallocated Other (HIP) **GARVEE** Hub Bond Grant **Funding** (projects) (facilities) Bonds RIHMA HSIP NHTSA FTA 5337 TOTAL YEAR GAS TAX STBG NHPP CMAO **PLANNING** 2016 \$0.46 \$0.46 FINANCIAL MANAGEMENT OFFICE ID 7608 **LOCATION DESCRIPTION MUNICIPALITIES** This office, overseen by the Department's Chief Financial Officer (CFO), develops budgets, ensures that federal and state financial protocols are met, issues payments, prepares required financial documentation, and serves as they money management function for the entire department. RICAP **RICAP RICAP** INDIRECT TIGER Unallocated Other Transit Grant (HIP) (projects) (facilities) GARVEE Hub Bond Bonds **Funding** FTA 5337 YEAR GAS TAX RIHMA **HSIP** STBG **NHPP** CMAQ **PLANNING** NHTSA TOTAL 2016 \$2.90 \$2.90 ID 7609 **TECHNOLOGY OFFICE DESCRIPTION MUNICIPALITIES** LOCATION This office provides the information technology support and services for the department, ranging from hardware and software to Geographic Information Systems (GIS) and other technology-dependent functions. A component of this office is part of the centralized IT function of the Department of Administration. RICAP **INDIRECT** TIGER Other **RICAP RICAP** Unallocated Transit (HIP) Grant (projects) (facilities) GARVEE Hub Bond Bonds Funding FTA 5337 YEAR **GAS TAX RIHMA** HSIP STBG **NHPP** CMAQ **PLANNING** NHTSA **TOTAL** 2016 \$6.00 \$6.00





MAINTENANCE CAPITAL PROGRAM	
ID 7901 TRAIN STATION MAINTENANCE AND REPAIRS -	RICAP
DESCRIPTION This line item involves asset protection projects necessary to ensure that the historic train stations in Westerly, West Kingston, and Woonsocket remain viable facilities for a variety of multimodal uses.	MUNICIPALITIES LOCATION
RICAP RICAP RICAP INDIRECT YEAR GAS TAX RIHMA (HIP) (projects) (facilities) GARVEE HSIP 2016 \$0.40	STBG NHPP CMAQ PLANNING NHTSA FTA 5337 Hub Bond Grant Bonds Funding TOTAL \$0.40
ID 7902 MAINTENANCE - CAPITAL EQUIPMENT REPLACED	1ENT - TOTAL
DESCRIPTION This line item involves the ongoing project to replace vehicles and heavy equipment used by the department on a regular basis, according to a vehicle replacement plan based on asset management principles.	MUNICIPALITIES LOCATION
RICAP RICAP RICAP INDIRECT YEAR GAS TAX RIHMA (HIP) (projects) (facilities) GARVEE HSIP 2016 \$2.00	Transit TIGER Unallocated Other STBG NHPP CMAQ PLANNING NHTSA FTA 5337 Hub Bond Grant Bonds Funding TOTAL \$2.00
ID 7903 SALT STORAGE FACILITIES	
DESCRIPTION This line item involves the construction of salt storage facilities over all exposed salt storage locations and the expansion of existing salt storage facilities to meet current requirements for covered loading at off-loading of salt.	MUNICIPALITIES LOCATION
RICAP RICAP RICAP INDIRECT YEAR GAS TAX RIHMA (HIP) (projects) (facilities) GARVEE HSIP 2016 \$1.00	Transit TIGER Unallocated Other STBG NHPP CMAQ PLANNING NHTSA FTA 5337 Hub Bond Grant Bonds Funding TOTAL \$1.00



TOT	AL ALLO	CATIOI	N:	MAINTE	NANCE	CAPITA	L PROG	RAM										
YEAR	GAS TAX	RIHMA	RICAP (HIP)	RICAP (projects)	RICAP (facilities)	INDIRECT GARVEE	HSIP	STBG	NHPP	CMAQ	PLANNING	NHTSA	FTA 5337	Transit Hub Bond	TIGER Grant	Unallocate d Bonds	Other Funding	TOTAL
2016					\$4.50													\$4.50

MAINTENANCE OPERATIONS	
ID 7501 WINTER MAINTENANCE	
DESCRIPTION This line item includes winter maintenance operations, such as snow removal.	MUNICIPALITIES LOCATION Statewide
RICAP RICAP RICAP INDIRECT YEAR GAS TAX RIHMA (HIP) (projects) (facilities) GARVEE HSIP 2016 \$12.40	STBG NHPP CMAQ PLANNING NHTSA FTA 5337 Hub Bond Grant Bonds Funding TOTAL \$12.40
ID 7502 VEHICLE MAINTENANCE	
DESCRIPTION This line item includes maintenance and fueling of fleet vehicles.	MUNICIPALITIES LOCATION
RICAP RICAP RICAP INDIRECT YEAR GAS TAX RIHMA (HIP) (projects) (facilities) GARVEE HSIP 2016 \$5.20	STBG NHPP CMAQ PLANNING NHTSA FTA 5337 Hub Bond Grant Bonds Funding TOTAL \$5.20
ID 7503 MAINTENANCE	
DESCRIPTION This program is the core of Maintenance Operations, and includes such critical functions as bridge washing, basic bridge maintenance, striping, mowing, facility maintenance, litter pickup, and bridge joint repair.	MUNICIPALITIES LOCATION
RICAP RICAP RICAP INDIRECT YEAR GAS TAX RIHMA (HIP) (projects) (facilities) GARVEE HSIP 2016 \$17.06	STBG NHPP CMAQ PLANNING NHTSA FTA 5337 Hub Bond Grant Bonds Funding TOTAL \$17.06

ID 7504 POTHOLE REPAIR			
DESCRIPTION This item includes pothole repair statewide.	MUNICIPALITIES	LOCATION	
RICAP RICAP RICAP INDIRECT YEAR GAS TAX RIHMA (HIP) (projects) (facilities) GARVEE HSIP 2016 \$0.60	STBG NHPP CMAQ PLANNING	Transit TIGER Unallo NHTSA FTA 5337 Hub Bond Grant Bor	ocated Other rotal \$0.60
ID 7505 TRANSPORTATION MANAGEMENT CENTER			
DESCRIPTION This program provides Intelligent Transportation Systems (ITS) throughout the state, including variable message boards and real-time monitoring of traffic. The TMC's broad-based information gathering and	MUNICIPALITIES	LOCATION	
sharing capability enables the TMC to identify highway incidents and congestion with the primary goal of minimizing the environmental and economic impacts of planned and un-planned incidents and events and to improve roadway safety.			
RICAP RICAP RICAP INDIRECT YEAR GAS TAX RIHMA (HIP) (projects) (facilities) GARVEE HSIP	STBG NHPP CMAQ PLANNING	Transit TIGER Unallo NHTSA FTA 5337 Hub Bond Grant Bor	nds Funding TOTAL
2016	\$3.50		\$3.50
ID 7506 SAFETY HARDWARE REPLACEMENT DESCRIPTION	MUNICIPALITIES	LOCATION	
Statewide replacement of guardrails, fencing, impact attenuators, etc.	TIOTALETTES	EGGATION	
RICAP RICAP RICAP INDIRECT YEAR GAS TAX RIHMA (HIP) (projects) (facilities) GARVEE HSIP	STBG NHPP CMAQ PLANNING	Transit TIGER Unallo NHTSA FTA 5337 Hub Bond Grant Bo	ocated Other ands Funding TOTAL
2016	\$1.50 \$0.50		\$2.00

TOT	AL ALLO	CATIO	N:	MAINTEI	NANCE	OPERAT	IONS											
YEAR	GAS TAX	RIHMA	RICAP (HIP)	RICAP (projects)	RICAP (facilities)	INDIRECT GARVEE	HSIP	STBG	NHPP	CMAQ	PLANNING	NHTSA	FTA 5337	Transit Hub Bond	TIGER Grant	Unallocate d Bonds	Other Funding	TOTAL
2016	\$0.60	\$34.66						\$1.50	\$4.00									\$40.76

PAVEMENT CAPITAL PROGRAM		
ID 1264 PAVEMENT PROJECTS CURRENTLY UNDER CONST	RUCTION	
DESCRIPTION This line item involves the funds allocated to pay for existing pavement projects.	MUNICIPALITIES Statewide	LOCATION
YEAR GAS TAX RIHMA (HIP) (projects) (facilities) GARVEE HSIP 2016 \$0.07 \$5.97 \$1.36	STBG NHPP CMAQ PLANNING \$5.53	Transit TIGER Unallocated Other NHTSA FTA 5337 Hub Bond Grant Bonds Funding TOTA \$12.9.
ID 1265 PAVEMENT PROGRAM PLANNING		
DESCRIPTION This line item involves the funds allocated for staff to develop pavement projects and asset management plans.	MUNICIPALITIES	LOCATION
RICAP RICAP RICAP INDIRECT YEAR GAS TAX RIHMA (HIP) (projects) (facilities) GARVEE HSIP	STBG NHPP CMAQ PLANNING	Transit TIGER Unallocated Other NHTSA FTA 5337 Hub Bond Grant Bonds Funding TOTA
2016 \$0.50	\$1.00 \$1.00	\$2.50
ID 1269 I-95 (US-I TO EDDY ST)		
DESCRIPTION This line item involves resurfacing to the roadway.	MUNICIPALITIES Providence	LOCATION US-I to Eddy St
RICAP RICAP RICAP INDIRECT YEAR GAS TAX RIHMA (HIP) (projects) (facilities) GARVEE HSIP	STBG NHPP CMAQ PLANNING	Transit TIGER Unallocated Other NHTSA FTA 5337 Hub Bond Grant Bonds Funding TOTA
2016	\$0.18	\$0.18

ID 1277 US-1, COMMODORE PERRY HWY (550 FT EAST O	F CHARLESTOWN T/L TO SUCC	OTASH RD)
DESCRIPTION This line item involves resurfacing to the roadway.	MUNICIPALITIES S. Kingstown	LOCATION 550 ft east of Charlestown T/L to Succotash Rd
RICAP RICAP INDIRECT YEAR GAS TAX RIHMA (HIP) (projects) (facilities) GARVEE HSIP 2016	STBG NHPP CMAQ PLANNING \$0.10	Transit TIGER Unallocated Other NHTSA FTA 5337 Hub Bond Grant Bonds Funding TOTAL \$0.10
ID 1284 RT 4 (RT 403 TO I-95)		
DESCRIPTION This line item involves resurfacing to the roadway.	MUNICIPALITIES E. Greenwich	LOCATION Rt 403 to I-95
RICAP RICAP RICAP INDIRECT YEAR GAS TAX RIHMA (HIP) (projects) (facilities) GARVEE HSIP	STBG NHPP CMAQ PLANNING	Transit TIGER Unallocated Other NHTSA FTA 5337 Hub Bond Grant Bonds Funding TOTAL
2016	\$0.08	\$0.08
ID 1286 RT 24 (RT 114 TO HUMMOCKS AVE)		
DESCRIPTION This line item involves resurfacing to the roadway.	MUNICIPALITIES Portsmouth	LOCATION Rt 114 to Hummocks Ave
RICAP RICAP INDIRECT YEAR GAS TAX RIHMA (HIP) (projects) (facilities) GARVEE HSIP	STBG NHPP CMAQ PLANNING	Transit TIGER Unallocated Other NHTSA FTA 5337 Hub Bond Grant Bonds Funding TOTAL
2016	\$0.10	\$0.10

ID 133	0 US 4	4 AND	RT 100	INTERSE	CTION	I												
	em involves im	•		vay, which incl ramp installati		uction of a rou	ndabout.		JNICIPALITI ocester	IES			LC	CATION				
YEAR 2016	GAS TAX	RIHMA	RICAP (HIP)	RICAP (projects)	RICAP (facilities)	INDIRECT GARVEE	HSIP	STBG	NHPP	CMAQ	PLANNING	NHTSA	FTA 5337	Transit Hub Bond	TIGER Grant	Unallocated Bonds	Other Funding	TOTAL
2016									\$0.34									\$0.34
ID 135	6 TW	O MILE	CORNE	R														
and West N	tion of Two N Main Rd (Smyt accommodat	he St to Map e additional 1	lewood Rd),	Middletown. I	Remove and	t Main Rd to B replace pavem raffic signal syst	ent structure	Mic	JNICIPALITI Idletown	IES			(Ro	,		oad (West Mai to Maplewood		ey Brook)
o.comand/ a	DA IIIIproveiii	ents.																
YEAR	GAS TAX	RIHMA	RICAP (HIP)	RICAP (projects)	RICAP (facilities)	INDIRECT GARVEE	HSIP	STBG	NHPP	CMAQ	PLANNING	NHTSA	FTA 5337	Transit Hub Bond	TIGER Grant	Unallocated Bonds	Other Funding	TOTAL
	·						HSIP	STBG	NHPP \$3.40	CMAQ	PLANNING	NHTSA	FTA 5337					TOTAL \$3.40
YEAR	GAS TAX	RIHMA	(HIP)	(projects)	(facilities)				\$3.40	CMAQ	PLANNING	NHTSA	FTA 5337					
YEAR 2016 ID 137	GAS TAX RT I	RIHMA A, NEV	(HIP)	(projects) AVE (FEE	(facilities)	GARVEE		USET 1	\$3.40 S S/L) UNICIPALITI		PLANNING	NHTSA	LC	Hub Bond	Grant	Bonds		
YEAR 2016 ID 137	GAS TAX RT I	RIHMA A, NEV	(HIP)	(projects)	(facilities)	GARVEE		USET 1	\$3.40		PLANNING	NHTSA	LC	Hub Bond	Grant	Bonds		
YEAR 2016 ID 137	GAS TAX RT I	RIHMA A, NEV	(HIP)	(projects) AVE (FEE	(facilities)	GARVEE		USET 1	\$3.40 S S/L) UNICIPALITI		PLANNING		LC	CATION eral St to Mass Transit	Grant	Bonds		

ID 1393 US-6, HARTFORD PIKE AND HARTFORD AVE (DAN DESCRIPTION	MUNICIPALITIES	LOCATION
This line item involves resurfacing to the roadway.	Scituate, Johnston	Danielson Pk to I-295
RICAP RICAP RICAP INDIRECT YEAR GAS TAX RIHMA (HIP) (projects) (facilities) GARVEE HSIP	STBG NHPP CMAQ PLANNING	Transit TIGER Unallocated Other NHTSA FTA 5337 Hub Bond Grant Bonds Funding TOTAL
2016	\$0.29	\$0.00 \$0.29
ID 2001 DEXTER ST (SCHOOL ST TO GOFF AVE)		
DESCRIPTION Resurfacing to the roadway, sidewalk replacement, handicapped ramp installation, and signalized pedestrian crossing improvements.	MUNICIPALITIES Pawtucket, Central Falls	LOCATION School St to Goff Ave
RICAP RICAP RICAP INDIRECT YEAR GAS TAX RIHMA (HIP) (projects) (facilities) GARVEE HSIP	STBG NHPP CMAQ PLANNING	Transit TIGER Unallocated Other NHTSA FTA 5337 Hub Bond Grant Bonds Funding TOTAL
2016	\$4.00	\$4.00
ID 2002 IMPROVEMENTS TO DOWNTOWN PROVIDENCE O	C-3	
DESCRIPTION Resurfacing, limited sidewalk repair, and handicapped ramp.	MUNICIPALITIES Providence	LOCATION Portions of Westminster St, Exchange St., Weybosset St., Dorrance St, Richmond St., Washington St., and Adrian Hall Way (West Side).
RICAP RICAP RICAP INDIRECT YEAR GAS TAX RIHMA (HIP) (projects) (facilities) GARVEE HSIP	STBG NHPP CMAQ PLANNING	Transit TIGER Unallocated Other NHTSA FTA 5337 Hub Bond Grant Bonds Funding TOTAL
2016	\$1.10	\$1.10

ID 2003 NEW RIVER RD & VICTORY HIGHWAY		
DESCRIPTION Resurfacing, limited sidewalk replacement, and handcapped ramp.	MUNICIPALITIES Lincoln, Burrillville	LOCATION New River Road in Lincoln and Victory Hwy in Burrillville
RICAP RICAP RICAP INDIRECT YEAR GAS TAX RIHMA (HIP) (projects) (facilities) GARVEE HSIP 2016	STBG NHPP CMAQ PLANNING NHTSA \$1.30	Transit TIGER Unallocated Other FTA 5337 Hub Bond Grant Bonds Funding TOTAL \$1.30
ID 2004 OLD RIVER RD (SCHOOL ST TO SAYLES HILL RD)		
DESCRIPTION Resurfacing, sidewalk replacement, handcapped ramp installation.	MUNICIPALITIES Lincoln	LOCATION School Street to Sayles Hill Road
RICAP RICAP RICAP INDIRECT YEAR GAS TAX RIHMA (HIP) (projects) (facilities) GARVEE HSIP	STBG NHPP CMAQ PLANNING NHTSA	Transit TIGER Unallocated Other FTA 5337 Hub Bond Grant Bonds Funding TOTAL
2016	\$2.50	\$2.50
ID 2005 RT 102, VICTORY HWY (HARKNEY HILL RD TO O	LD PLAINFIELD PK)	
DESCRIPTION Roadway reclamation, limited sidewalk replacement, handicapped ramp installation.	MUNICIPALITIES Coventry, Foster	LOCATION Harkney Hill Road to Old Plainfield Pike
RICAP RICAP RICAP INDIRECT YEAR GAS TAX RIHMA (HIP) (projects) (facilities) GARVEE HSIP	STBG NHPP CMAQ PLANNING NHTSA	Transit TIGER Unallocated Other FTA 5337 Hub Bond Grant Bonds Funding TOTAL
2016		

ID 2006 RT 107, MAIN ST (R	T 100 TO UNIO	N AVE)												
DESCRIPTION Resurfacing, replace bridge culvert, drainage improvements	vements, sidewalk replacer	ment and handica	pped ramp.	MUNI Burrilly	ICIPALITIES ville	5				ATION e 100 to Union	n Avenue			
RICAP YEAR GAS TAX RIHMA (HIP) 2016	RICAP RICAP (projects) (facilities)	INDIRECT GARVEE	HSIP	STBG	NHPP \$2.32	CMAQ	PLANNING	NHTSA	FTA 5337	Transit Hub Bond	TIGER Grant	Unallocated Bonds	Other Funding	TOTAL \$2.32
ID 2007 RT 108, KINGSTOV	/N RD & HIGH	ST												
DESCRIPTION Resurfacing, drainage, improvements, sidewalk repl ramp installation	acement, limited sidewalk	extension, handic	capped		ICIPALITIES Kingstown	5				ATION e 108, Kingsto	wn Road ai	nd High Street		
RICAP YEAR GAS TAX RIHMA (HIP) 2016	RICAP RICAP (projects) (facilities)	INDIRECT GARVEE	HSIP	STBG	NHPP \$1.80	CMAQ	PLANNING	NHTSA	FTA 5337	Transit Hub Bond	TIGER Grant	Unallocated Bonds	Other Funding	TOTAL \$1.80
2010					Ψ1.00									Ψ1.00
ID 2008 RT 116, KNOTTY C	AK RD (RT 33/1	117 TO GE	RVAIS F	RD)										
ID 2008 RT 116, KNOTTY C DESCRIPTION This line item involves resurfacing to the raodway, sidewalk extension and handicapped ramp installations.	drainage improvements, si				ICIPALITIES	5				CATION /117 to Gerva	is Rd			
DESCRIPTION This line item involves resurfacing to the raodway,	drainage improvements, si			MUNI		CMAQ	PLANNING	NHTSA			is Rd TIGER Grant	Unallocated Bonds	Other Funding	TOTAL \$1.80

ID 200)9 F	RT I	38, EAS	T MAIN	I RD & P.	ARK AV	Έ												
DESCRIF This line it installation	em involv	es res	urfacing to 1	the roadway,	sidewalk repl	acement and	handicapped ra	ımp		NICIPALITI smouth	ES				CATION Main Rd & Par	k Ave			
YEAR 2016	GAS 1	ΓAX	RIHMA	RICAP (HIP)	RICAP (projects)	RICAP (facilities)	INDIRECT GARVEE	HSIP	STBG	NHPP \$0.14	CMAQ	PLANNING	NHTSA	FTA 5337	Transit Hub Bond	TIGER Grant	Unallocated Bonds	Other Funding	TOTAL \$0.14
ID 201		RT I	46 (I-95	1 6. OT	MILES SC	OUTH O	F SHERM	AN AVE		NICIPALITI	ES			LOG	CATION				
This line it	em involv	es res	urfacing to	the roadway.					Provi	idence, N. Pr	ovidence, Li	ncoln		I-95 t	to .6 miles sou	th of Sherr	nan Ave		
YEAR 2016	GAS T	ΓAX	RIHMA	RICAP (HIP)	RICAP (projects)	RICAP (facilities)	INDIRECT GARVEE	HSIP	STBG	NHPP \$0.26	CMAQ	PLANNING	NHTSA	FTA 5337	Transit Hub Bond	TIGER Grant	Unallocated Bonds	Other Funding	TOTAL \$0.26
ID 201	l F	RT 3	7 (NAT	TICK AV	e to us	SRT I)				ψ0.20									φυ.20
DESCRIF		es res	urfacing to	the roadway.						NICIPALITI					CATION ck Ave to US F	Rt I			
YEAR	GAS 1	ΓAX	RIHMA	RICAP (HIP)	RICAP (projects)	RICAP (facilities)	INDIRECT GARVEE	HSIP	STBG	NHPP	CMAQ	PLANNING	NHTSA	FTA 5337	Transit Hub Bond	TIGER Grant	Unallocated Bonds	Other Funding	TOTAL
2016				\$6.10															\$6.10

ID 2012 RT 4 (US RT I TO 2000' NORTH OF OAK HILL RD)		
DESCRIPTION This line item involves resurfacing to the roadway.	MUNICIPALITIES North Kingstown	LOCATION US Rt 1 to 2000' north of Oak Hill Rd
RICAP RICAP RICAP INDIRECT YEAR GAS TAX RIHMA (HIP) (projects) (facilities) GARVEE HSIP	STBG NHPP CMAQ PLANNING	Transit TIGER Unallocated Other NHTSA FTA 5337 Hub Bond Grant Bonds Funding TOTAL
2016 \$3.00		\$3.00
ID 2013 US-1 TOWER HILL RD (RT 108 TO GOVT CENTER)		
DESCRIPTION This line item involves resurfacing to the roadway, replacement of guide signs, installation of a traffic monitoring station, limited sidewalk replacement and handicapped ramp installation for on/off ramps.	MUNICIPALITIES South Kingstown	LOCATION
RICAP RICAP RICAP INDIRECT YEAR GAS TAX RIHMA (HIP) (projects) (facilities) GARVEE HSIP	STBG NHPP CMAQ PLANNING	Transit TIGER Unallocated Other NHTSA FTA 5337 Hub Bond Grant Bonds Funding TOTAL
2016	\$1.69	\$1.69
ID 2014 WOONASQUATUCKET AVE (FRUIT HILL RD TO U	S RT 44)	
DESCRIPTION This line item involves resurfacing to the roadway, sidewalk replacement and handicapped ramp installation.	MUNICIPALITIES Providence, N. Providence	LOCATION
RICAP RICAP RICAP INDIRECT YEAR GAS TAX RIHMA (HIP) (projects) (facilities) GARVEE HSIP	STBG NHPP CMAQ PLANNING	Transit TIGER Unallocated Other NHTSA FTA 5337 Hub Bond Grant Bonds Funding TOTAL
2016 \$4.30		\$4.30

ID 2016 STATEWIDE RESURFACING 2016 **DESCRIPTION MUNICIPALITIES** LOCATION Cranston, Johnston, Scituate, Glocester, S. Kingstown, E. This line item involves resurfacing to the roadway, with ADA ramp upgrades to Plainfield Pike and Plainfield Pk; Money Hill Rd; Kingstown Rd; Pawtucket Ave; Albion Providence, Pawtucket, Lincoln, Smithfield, Richmond, E. Rd; Mooresfield Rd; G. Washington Hwy; Division St Pawtucket Ave. Greenwich RICAP **RICAP RICAP** INDIRECT Transit TIGER Unallocated Other (HIP) **GARVEE** Hub Bond Grant (projects) (facilities) Bonds Funding HSIP FTA 5337 TOTAL YEAR GAS TAX RIHMA STBG NHPP CMAO **PLANNING** NHTSA 2016 \$4.90 \$4.90 ID 2017 STATEWIDE RESURFACING 2017 **DESCRIPTION MUNICIPALITIES** LOCATION Woodville-Alton Rd (Rt 3 to Townsend Rd); Bald Hill Rd (West This line item involves resurfacing to the roadway. Hopkinton, Warwick, N. Smithfield, Portsmouth Natick Ave to U-turn at WB Mason); Greenville Rd (Rt 7 to Rt 5); Mechanic St (Nichols Ln to Rt 3); Middle Rd (Union St to Schoolhouse Ln) **RICAP RICAP RICAP INDIRECT** Transit **TIGER** Unallocated Other (HIP) GARVEE Hub Bond Grant **Funding** (projects) (facilities) Bonds HSIP FTA 5337 **TOTAL** YEAR GAS TAX RIHMA STBG NHPP CMAQ **PLANNING** NHTSA 2016 \$0.05 \$0.05 ID 5038 MAIN STREET (RT.I) RESURFACING & SIDEWALK REHABILITATION **DESCRIPTION MUNICIPALITIES** LOCATION Pavement Resurfacing for Main St. including sidewalk repairs and ADA ramps repairs. E. Greewich Division St. to First Ave **RICAP RICAP RICAP** INDIRECT TIGER Transit Unallocated Other (HIP) **GARVEE** Hub Bond Grant (facilities) Bonds **Funding** (projects) RIHMA **HSIP** FTA 5337 YEAR GAS TAX STBG **NHPP** CMAO **PLANNING** NHTSA **TOTAL**

\$0.05

\$0.00

\$0.05

2016

TOTA	AL ALLO	CATIO	N: I	PAVEMEI	NT CAP	ITAL PRO	OGRAM											
YEAR	GAS TAX	RIHMA	RICAP (HIP)	RICAP (projects)	RICAP (facilities)	INDIRECT GARVEE	HSIP	STBG	NHPP	CMAQ	PLANNING	NHTSA	FTA 5337	Transit Hub Bond	TIGER Grant	Unallocate d Bonds	Other Funding	TOTAL
2016	\$0.07		\$19.37	\$1.86				\$1.00	\$33.05								0	\$55.35

ID 730	I CRA	CK SEA	LING															
DESCRIP This line ite	TION em involves the	e pavement p	reventive m	aintenance act	ivity of crack	sealilng.		MUI State	NICIPALITII wide	ES			LOG	CATION				
YEAR 2016	GAS TAX	RIHMA	RICAP (HIP)	RICAP (projects)	RICAP (facilities)	INDIRECT GARVEE	HSIP	STBG \$0.75	NHPP \$0.25	CMAQ	PLANNING	NHTSA	FTA 5337	Transit Hub Bond	TIGER Grant	Unallocated Bonds	Other Funding	TOTA \$1.00
ID 730		EDIATE	ACTIO	N														
DESCRIP This line it	em involves ma	king minor p	avement rep	pairs.				MUI	NICIPALITI	ES			LOC	CATION				
YEAR 2016	GAS TAX \$0.25	RIHMA	RICAP (HIP)	RICAP (projects)	RICAP (facilities)	INDIRECT GARVEE	HSIP	STBG	NHPP	CMAQ	PLANNING	NHTSA	FTA 5337	Transit Hub Bond	TIGER Grant	Unallocated Bonds	Other Funding	TOTA
ID 730	3 INSF	PECTION	٧															
DESCRIP	TION em involves ins	pecting pave	ment issues.					MUI	NICIPALITI	ES			LOG	CATION				
This line io			RICAP	RICAP	RICAP	INDIRECT								Transit	TIGER	Unallocated	Other	
YEAR	GAS TAX	RIHMA	(HIP)	(projects)	(facilities)	GARVEE	HSIP	STBG	NHPP	CMAQ	PLANNING	NHTSA	FTA 5337	Hub Bond	Grant	Bonds	Funding	TOTA

ID 730	04 PI	ERM	IITS																
DESCRIF		s the s	staff work	reviewing pe	rmits.				MUN	NICIPALITI	ES			LOC	CATION				
YEAR 2016	GAS TA \$1.00		RIHMA	RICAP (HIP)	RICAP (projects)	RICAP (facilities)	INDIRECT GARVEE	HSIP	STBG	NHPP	CMAQ	PLANNING	NHTSA	FTA 5337	Transit Hub Bond	TIGER Grant	Unallocated Bonds	Other Funding	TOTAL \$1.00
DESCRIFT This line it	PTION				CE SEAL	tivities of chip	seal and surfa	ce seal.	MUN State	NICIPALITI wide	ES			LOC	CATION				
YEAR 2016	GAS TA	ΑX	RIHMA	RICAP (HIP)	RICAP (projects)	RICAP (facilities)	INDIRECT GARVEE	HSIP	STBG \$1.95	NHPP \$0.65	CMAQ	PLANNING	NHTSA	FTA 5337	Transit Hub Bond	TIGER Grant	Unallocated Bonds	Other Funding	TOTAL \$2.60
2016 ID 730 DESCRIF PaverPlace	06 P	PEST	rface Trea	(HIP)	(projects)	(facilities)			\$1.95	\$0.65		PLANNING	NHTSA	÷					

ID 7307 RUBBERIZED CHIP SEALING

DESCRIPTION

Involves the application of rubberized chip sealing technology to repair the road surface and extend roadway life.

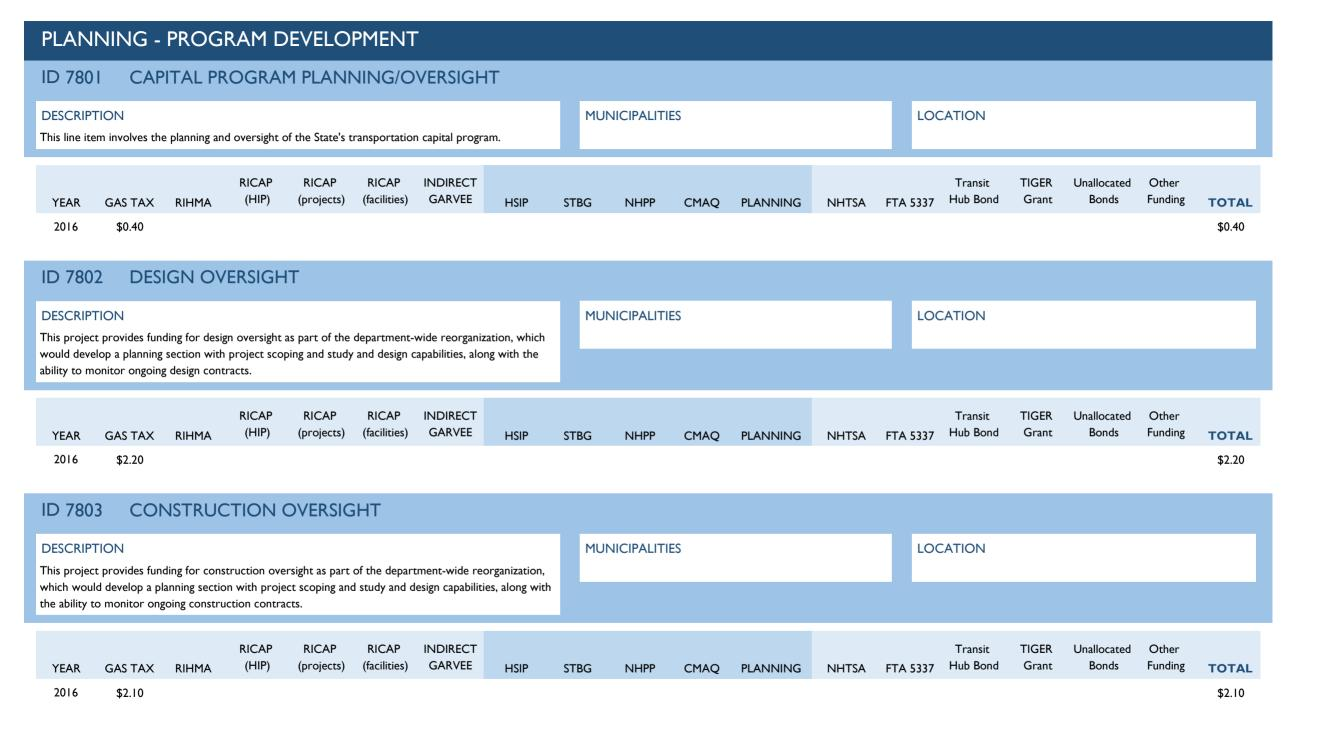
MUNICIPALITIES

LOCATION

Statewide

YEAR	GAS TAX	RIHMA	RICAP (HIP)	RICAP (projects)	RICAP (facilities)	INDIRECT GARVEE	HSIP	STBG	NHPP	CMAQ	PLANNING	NHTSA	FTA 5337	Transit Hub Bond	Unallocated Bonds	Other Funding	TOTAL
2016								\$1.52	\$0.51								\$2.03

TOTA	AL ALLO	CATIO	N:	PAVEMEI	NT MAII	NTENAN	ICE											
YEAR	GAS TAX	RIHMA	RICAP (HIP)	RICAP (projects)	RICAP (facilities)	INDIRECT GARVEE	HSIP	STBG	NHPP	CMAQ	PLANNING	NHTSA	FTA 5337	Transit Hub Bond	TIGER Grant	Unallocate d Bonds	Other Funding	TOTAL
2016	\$1.25							\$5.59	\$1.86									\$8.71



ID 780)4 MA	ΓERIALS	SECTIO	N														
	ct provides fun	-		-	•	nd developmer	•	MUN	NICIPALITII	ES			LOC	CATION				
	design capabilit					i with project s	coping and											
YEAR	GAS TAX	RIHMA	RICAP (HIP)	RICAP (projects)	RICAP (facilities)	INDIRECT GARVEE	HSIP	STBG	NHPP	CMAQ	PLANNING	NHTSA	FTA 5337	Transit Hub Bond	TIGER Grant	Unallocated Bonds	Other Funding	TOTAL
2016	\$2.40																	\$2.40
ID 780	5 RIH	PHC																
DESCRIP This line it		nding provide	ed to RIHPH	C to support 1	the review of	RIDOT projec	ct plans.	MUN	NICIPALITII	ES			LOC	CATION				
YEAR	GAS TAX	RIHMA	RICAP (HIP)	RICAP (projects)	RICAP (facilities)	INDIRECT GARVEE	HSIP	STBG	NHPP	CMAQ	PLANNING	NHTSA	FTA 5337	Transit Hub Bond	TIGER Grant	Unallocated Bonds	Other Funding	TOTAL
YEAR 2016	GAS TAX \$0.02	RIHMA					HSIP	STBG	NHPP	CMAQ	PLANNING \$0.10	NHTSA	FTA 5337					TOTAL \$0.12
	\$0.02			(projects)			HSIP	STBG	NHPP	CMAQ		NHTSA	FTA 5337					
2016 ID 780 DESCRIP	\$0.02	RRAGAN	(HIP)	(projects)	(facilities)	GARVEE	HSIP		NHPP			NHTSA						
2016 ID 780 DESCRIP	\$0.02 06 NAF	RRAGAN	(HIP)	(projects)	(facilities)	GARVEE	HSIP					NHTSA		Hub Bond				

ID 7807 RI DEPARTMENT OF ENVIRONMENTAL MANAGEM	ENT	
DESCRIPTION This line item involves funding provided to RIDEM to support the review of RIDOT project plans.	MUNICIPALITIES	LOCATION
RICAP RICAP RICAP INDIRECT YEAR GAS TAX RIHMA (HIP) (projects) (facilities) GARVEE HSIP 2016 \$0.12	STBG NHPP CMAQ PLANNING	Transit TIGER Unallocated Other NHTSA FTA 5337 Hub Bond Grant Bonds Funding TOTAL \$0.12
ID 7808 ASSET MANAGEMENT - DATA COLLECTION - MAP	PING	
DESCRIPTION This line item includes development and delivery of sustainable mapping products and solutions to meet targeted governmental business needs.	MUNICIPALITIES	LOCATION
RICAP RICAP RICAP INDIRECT YEAR GAS TAX RIHMA (HIP) (projects) (facilities) GARVEE HSIP 2016 \$0.66	STBG NHPP CMAQ PLANNING \$2.64	Transit TIGER Unallocated Other NHTSA FTA 5337 Hub Bond Grant Bonds Funding TOTAL \$3.30
ID 7809 LTAP		
DESCRIPTION This line item includes funding for cooperative efforts to meet local governmental public works personnel technical needs and increase transportation expertise.	MUNICIPALITIES	LOCATION
This line item includes funding for cooperative efforts to meet local governmental public works	STBG NHPP CMAQ PLANNING	Transit TIGER Unallocated Other NHTSA FTA 5337 Hub Bond Grant Bonds Funding TOTAL

ID 781	0 DBE	- TITLE	VI - W	ORKFOR	CE DE\	/ELOPME	:NT											
	TION em includes act s and students						•	MUN	NICIPALITI	ES			LOC	CATION				
YEAR 2016	GAS TAX	RIHMA	RICAP (HIP)	RICAP (projects)	RICAP (facilities)	INDIRECT GARVEE	HSIP	STBG	NHPP \$1.34	CMAQ	PLANNING	NHTSA	FTA 5337	Transit Hub Bond	TIGER Grant	Unallocated Bonds	Other Funding	TOTAL \$1.34
ID 781	I PRO	GRAM	PLANN	ING														
	TION ct represents the ent and monito			-			the MPO,	MUN	NICIPALITI	ES			LOC	CATION				
YEAR 2016	GAS TAX \$0.40	RIHMA	RICAP (HIP)	RICAP (projects)	RICAP (facilities)	INDIRECT GARVEE	HSIP	STBG	NHPP	CMAQ	PLANNING \$1.60	NHTSA	FTA 5337	Transit Hub Bond	TIGER Grant	Unallocated Bonds	Other Funding	TOTAL \$2.00
ID 110	003 MET	ROPOL	ITAN PI	LANNIN	G													
DESCRIP		nding to supp	ort the trans	sportation plai	nning eforts o	of the Metropo	olitan Planning		NICIPALITII wide	ES			LOC	CATION				
This line ite																		
		RIHMA	RICAP (HIP)	RICAP (projects)	RICAP (facilities)	INDIRECT GARVEE	HSIP	STBG	NHPP	CMAQ	PLANNING	NHTSA	FTA 5337	Transit Hub Bond	TIGER Grant	Unallocated Bonds	Other Funding	TOTAL

TOTA	AL ALLO	CATIO	N:	PLANNII	NG - PR	OGRAM	DEVELO	OPMENT										
YEAR	GAS TAX	RIHMA	RICAP (HIP)	RICAP (projects)	RICAP (facilities)	INDIRECT GARVEE	HSIP	STBG	NHPP	CMAQ	PLANNING	NHTSA	FTA 5337	Transit Hub Bond	TIGER Grant	Unallocate d Bonds	Other Funding	TOTAL
2016	\$8.30							\$0.60	\$1.34		\$6.17							\$16.41

TOLL CAPITAL PROGRAM

ID 8000 GANTRY COSTS

DESCRIPTION

This project involves the costs of purchasing and installing overhead gantries in fourteen locations to support the RhodeWorks tolling initiative.

MUNICIPALITIES

LOCATION

Statewide

YEAR	GAS TAX	RIHMA	RICAP (HIP)	RICAP (projects)	RICAP (facilities)	INDIRECT GARVEE	HSIP	STBG	NHPP	CMAQ	PLANNING	NHTSA	FTA 5337	Transit Hub Bond	Unallocated Bonds	TOTAL	
2016						\$38.00										\$38.00	

ТОТ	AL ALLO	CATIO	N:	TOLL CA	APITAL F	PROGRA	M											
YEAR	GAS TAX	RIHMA	RICAP (HIP)	RICAP (projects)	RICAP (facilities)	INDIRECT GARVEE	HSIP	STBG	NHPP	CMAQ	PLANNING	NHTSA	FTA 5337	Transit Hub Bond	TIGER Grant	Unallocate d Bonds	Other Funding	TOTAL
2016						\$38.00												\$38.00

TRAFFIC SAFETY	
ID 1116 SIGNAGE, LIGHTING REPAIR	
DESCRIPTION This line item includes the repair of signing and lighting highway assets as part of systematic improvements.	MUNICIPALITIES Statewide LOCATION
RICAP RICAP RICAP INDIRECT YEAR GAS TAX RIHMA (HIP) (projects) (facilities) GARVEE HSIP 2016	STBG NHPP CMAQ PLANNING NHTSA FTA 5337 Hub Bond Grant Bonds Funding TOTAL \$1.80
ID 1117 PERMITS DESCRIPTION This line item involves the staff work reviewing permits related to signing and traffic control.	MUNICIPALITIES LOCATION
RICAP RICAP RICAP INDIRECT YEAR GAS TAX RIHMA (HIP) (projects) (facilities) GARVEE HSIP 2016 \$0.15	STBG NHPP CMAQ PLANNING NHTSA FTA 5337 Hub Bond Grant Bonds Funding TOTAL \$0.15
ID 1118 IMMEDIATE ACTION - RISTARS	
DESCRIPTION This line item involves the funding of unanticipated actions necessary to improve traffic flow or highway safety.	MUNICIPALITIES LOCATION Statewide
RICAP RICAP RICAP INDIRECT YEAR GAS TAX RIHMA (HIP) (projects) (facilities) GARVEE HSIP 2016 \$1.00	Transit TIGER Unallocated Other STBG NHPP CMAQ PLANNING NHTSA FTA 5337 Hub Bond Grant Bonds Funding TOTAL \$1.00

ID 9401 STATEWIDE PAVEMENT STRIPING - CENTRAL		
DESCRIPTION This line item involves the striping of state roads within the central area of the state.	MUNICIPALITIES Statewide	LOCATION
RICAP RICAP RICAP INDIRECT YEAR GAS TAX RIHMA (HIP) (projects) (facilities) GARVEE HSIP		Transit TIGER Unallocated Other ITSA FTA 5337 Hub Bond Grant Bonds Funding TOTA
2016	\$1.56	\$1.56
ID 9402 STATEWIDE PAVEMENT STRIPING - EAST BAY		
DESCRIPTION This line item involves the striping of state roads within the east bay area of the state.	MUNICIPALITIES Statewide	LOCATION
RICAP RICAP RICAP INDIRECT YEAR GAS TAX RIHMA (HIP) (projects) (facilities) GARVEE HSIP	IP STBG NHPP CMAQ PLANNING NH	Transit TIGER Unallocated Other ITSA FTA 5337 Hub Bond Grant Bonds Funding TOTA
2016	\$0.05	\$0.05
ID 9403 STATEWIDE PAVEMENT STRIPING - LIMITED AC	CCESS	
DESCRIPTION This line item involves the striping of state roads on limited access highways of the state.	MUNICIPALITIES Statewide	LOCATION
RICAP RICAP RICAP INDIRECT YEAR GAS TAX RIHMA (HIP) (projects) (facilities) GARVEE HSIP	IP STBG NHPP CMAQ PLANNING NH	Transit TIGER Unallocated Other ITSA FTA 5337 Hub Bond Grant Bonds Funding TOTA
2016	\$1.88	\$1.88

ID 940	4 STA	TEWIDE	PAVEM	IENT ST	RIPING	- NORTI	4											
DESCRIP This line it	TION em involves the	e striping of s	tate roads w	ithin the nort	hern area of	the state.		MUN	NICIPALITII wide	ES			LOC	CATION				
YEAR	GAS TAX	RIHMA	RICAP (HIP)	RICAP (projects)	RICAP (facilities)	INDIRECT GARVEE	HSIP	STBG	NHPP	CMAQ	PLANNING	NHTSA	FTA 5337	Transit Hub Bond	TIGER Grant	Unallocated Bonds	Other Funding	TOTAL
2016								\$2.05										\$2.05
ID 940	5 STA	TEWIDE	PAVEM	IENT ST	RIPING	- SOUTH	l											
DESCRIP This line it	TION em involves the	e striping of s	tate roads w	ithin the sout	hern area of	the state.		MUN States	NICIPALITII wide	ES			LOC	CATION				
YEAR	GAS TAX	RIHMA	RICAP (HIP)	RICAP (projects)	RICAP (facilities)	INDIRECT GARVEE	HSIP	STBG	NHPP	CMAQ	PLANNING	NHTSA	FTA 5337	Transit Hub Bond	TIGER Grant	Unallocated Bonds	Other Funding	TOTAL
2016								\$1.56										\$1.56

Transit

NHTSA FTA 5337 Hub Bond

TIGER

Grant

Unallocate

d Bonds

Other

Funding

TOTAL

\$10.05

TOTAL ALLOCATION:

RIHMA

GAS TAX

\$1.15

YEAR

2016

TRAFFIC SAFETY

RICAP

(facilities)

RICAP

(projects)

INDIRECT

HSIP

STBG

\$7.03

NHPP

\$1.88

CMAQ

PLANNING

GARVEE

RICAP

(HIP)

ID 143				PROGI		ONSTRU	CTION				_							
DESCRIP This line it	PTION tem includes pa	yments to be	made to ex	isting construc	ction contrac	ets.		MUI State	VICIPALITI wide	ES			LOC	CATION				
YEAR 2016	GAS TAX	RIHMA	RICAP (HIP)	RICAP (projects) \$0.31	RICAP (facilities)	INDIRECT GARVEE	HSIP \$1.21	STBG \$0.02	NHPP	CMAQ	PLANNING	NHTSA	FTA 5337	Transit Hub Bond	TIGER Grant	Unallocated Bonds	Other Funding	TOTAL \$1.54
DESCRIP				OMMISSIO				MUI	NICIPALITI	ES			LOC	CATION				
YEAR	GAS TAX	RIHMA	RICAP (HIP)	RICAP (projects)	RICAP (facilities)	INDIRECT GARVEE	HSIP							Transit	TIGER	Unallocated	Other	
2016		KILILIA	(1.111)	(p. ojecu)	,		11311	\$0.40	NHPP	CMAQ	PLANNING	NHTSA	FTA 5337	Hub Bond	Grant	Bonds	Funding	\$0.40
ID 143	38 TRA	FFIC SIC	GNAL C	PTIMIZA	ATION 2			\$0.40	NICIPALITI		PLANNING	NHTSA		Hub Bond	Grant	Bonds	runding	\$0.40

DESCRIPT		e provision o	of adequate e	nd treatments	on bridges o	n non-freeway	/s.	MUN	NICIPALITI wide	ES			LOC	CATION				
YEAR 2016	GAS TAX	RIHMA	RICAP (HIP)	RICAP (projects)	RICAP (facilities)	INDIRECT GARVEE	HSIP \$2.52	STBG	NHPP	CMAQ	PLANNING	NHTSA	FTA 5337	Transit Hub Bond	TIGER Grant	Unallocated Bonds	Other Funding	TOTA \$2.52
ID 144 DESCRIP		ATEGIC	HIGHV	VAY SAF	ETY PLA	AN		MUN	NICIPALITI	ES			LOC	CATION				
	em includes de	veloping eng	ineering and	behavioral stra	ategies for re	ducing fatal an	d serious	State										
YEAR	GAS TAX	RIHMA	RICAP (HIP)	RICAP (projects)	RICAP (facilities)	INDIRECT GARVEE	HSIP	STBG	NHPP	CMAQ	PLANNING	NHTSA	FTA 5337	Transit Hub Bond	TIGER Grant	Unallocated Bonds	Other Funding	TOTA
2016 ID 144	6 ON-	CALL F	lIGHW/	AY SAFET	TY IMPR	OVEMEN	\$0.10	GRAM E	NGINE	ERING S	SUPPORT S	SERVICE	:S					\$0.10
				ceptual design f eening.	for locations	in need of safe	ty	MUN	NICIPALITI wide	ES			LOC	CATION				
YEAR	GAS TAX	RIHMA	RICAP (HIP)	RICAP (projects)	RICAP (facilities)	INDIRECT GARVEE	HSIP	STBG	NHPP	CMAQ	PLANNING	NHTSA	FTA 5337	Transit Hub Bond	TIGER Grant	Unallocated Bonds	Other Funding	тота
							\$0.50											\$0.5

ID 1447 TRAFFIC SIGNAL OPTIMIZATION 2016			
DESCRIPTION This line item includes miscellaneous signal equipment upgrades and repair and signal retiming.	MUNICIPALITIES Statewide	LOCATION	
YEAR GAS TAX RIHMA (HIP) (projects) (facilities) GARVEE HSIP 2016 \$0.75	STBG NHPP CMAQ PLANNING	Transit TIGER Unallocated NHTSA FTA 5337 Hub Bond Grant Bonds	Other Funding TOTAL \$0.75
ID 1450 INTERSECTION SAFETY IMPROVEMENTS TO ROU	JTE 104 AT ROUTE 5 NORTH SMIT	HFIELD - ROUNDABOUT	
DESCRIPTION This line item includes roundabout installation at Greenville Road at Providence Pike intersection.	MUNICIPALITIES N. Smithfield	LOCATION	
RICAP RICAP RICAP INDIRECT YEAR GAS TAX RIHMA (HIP) (projects) (facilities) GARVEE HSIP	STBG NHPP CMAQ PLANNING	Transit TIGER Unallocated NHTSA FTA 5337 Hub Bond Grant Bonds	Other Funding TOTAL
2016 \$0.08			\$0.08
ID 1455 ROUTE 146 GUIDE SIGN AND SIGN STRUCTURE I	REPLACEMENT - MA S/L TO ROUT	E 146A	
DESCRIPTION This line item includes the replacement of guide signs and sign structures.	MUNICIPALITIES N. Smithfield	LOCATION	
RICAP RICAP RICAP INDIRECT YEAR GAS TAX RIHMA (HIP) (projects) (facilities) GARVEE HSIP	STBG NHPP CMAQ PLANNING	Transit TIGER Unallocated NHTSA FTA 5337 Hub Bond Grant Bonds	Other Funding TOTAL
	STBG NHPP CMAQ PLANNING		

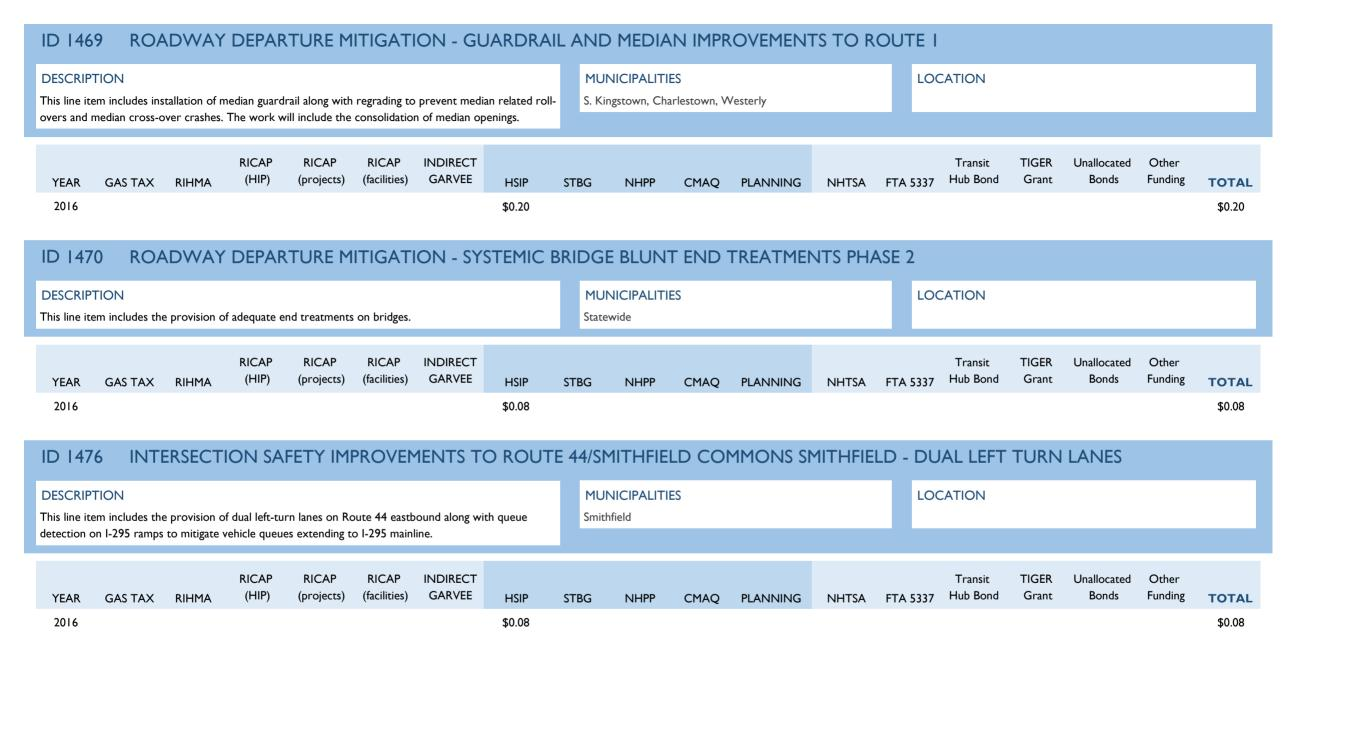
ROADWAY DEPARTURE MITIGATION - GUARDRAIL AND MEDIAN IMPROVEMENTS TO I-95 WARWICK AND ROUTE 146 NORTH ID 1456 **SMITHFIELD** LOCATION **DESCRIPTION MUNICIPALITIES** Warwick, N. Smithfield This line item includes the installation of median guardrail as well as regrading to prevent median related Interstate 95 between Cowesett Road and Route 4: Route 146 roll-overs and median cross-over crashes. Interstate 95 between Cowesett Road and Route 4; Route between School Street and Great Road overpass. 146 between School Street and Great Road overpass RICAP **RICAP RICAP** INDIRECT TIGER Unallocated Other Transit (HIP) (facilities) GARVEE Hub Bond Grant (projects) Bonds **Funding** YEAR GAS TAX **RIHMA HSIP** STBG NHPP CMAO **PLANNING** NHTSA FTA 5337 **TOTAL** 2016 \$0.10 \$0.10 ID 1457 ROADWAY DEPARTURE MITIGATION - SYSTEMIC HORIZONTAL CURVE DELINEATION AND HIGH FRICTION SURFACE **DESCRIPTION MUNICIPALITIES** LOCATION This line item includes the installation of signing, striping and high friction surface treatment on select Statewide curves, ramps, and intersection approaches. **RICAP RICAP RICAP INDIRECT** TIGER Unallocated Other Transit (HIP) (projects) (facilities) **GARVEE** Hub Bond Grant Bonds **Funding** YEAR GAS TAX **RIHMA HSIP STBG NHPP PLANNING NHTSA** FTA 5337 **TOTAL** CMAO 2016 \$0.10 \$0.10 ID 1458 INTERSECTION SAFETY IMPROVEMENTS TO METACOM AVENUE (RI 136) - SIGNAL UPGRADES AND LEFT TURN LANES **DESCRIPTION MUNICIPALITIES** LOCATION This line item includes new traffic signal systems and turning lanes at Metacom Avenue (Route 136) at: Bristol, Warren RI 136 Tupelo Street/Michael Drive, Chestnut Street/Annawamscutt Drive, and Bayview Avenue. **RICAP INDIRECT RICAP RICAP TIGER** Transit Unallocated Other (HIP) (facilities) GARVEE Hub Bond Grant Bonds **Funding** (projects) YEAR GAS TAX RIHMA **HSIP** STBG NHPP CMAO **PLANNING** NHTSA FTA 5337 **TOTAL**

\$0.20

\$0.20

2016

ID 145	9 INT	ERSECT	ION SA	FETY IMI	PROVEN	1ENTS T	O ROUT	E 146 C	ORRID	OR NO	ORTH SMIT	HFIELD	- SIGNA	L IMPRO	OVEME	NTS		
	on of safety ir	•		e 146 corridor			Assessment,		NICIPALITI				LOC	CATION				
YEAR	GAS TAX	RIHMA	RICAP (HIP)	RICAP (projects)	RICAP (facilities)	INDIRECT GARVEE	HSIP	STBG	NHPP	CMAQ	PLANNING	NHTSA	FTA 5337	Transit Hub Bond	TIGER Grant	Unallocated Bonds	Other Funding	TOTAL
2016							\$0.20											\$0.20
ID 146	7 INT	ERSECT	ION SA	FETY IMI	PROVEN	1ENTS T	O WEST			,	AT FORES	T AVEN			UIDNE	ECK AVEN	NUE	
				left-turn lane	and protecte	d phasing for \	Vest Main		NICIPALITI etown	ES			RIII	CATION 4				
YEAR	GAS TAX	RIHMA	RICAP (HIP)	RICAP (projects)	RICAP (facilities)	INDIRECT GARVEE	HSIP	STBG	NHPP	CMAQ	PLANNING	NHTSA	FTA 5337	Transit Hub Bond	TIGER Grant	Unallocated Bonds	Other Funding	TOTAL
2016																		#0.00
							\$0.08											\$0.08
ID 146	8 RI*S	TARS -	BOTTLE	ENECK R	EDUCT	ION PRO	•	IASE I	SIGNIN	IG AND	STRIPING							\$ 0.08
DESCRIP	TION			ENECK R			•	MUN	SIGNIN NICIPALITI	ES	STRIPING		LOC	CATION				\$0.08
	TION						•	MUN	NICIPALITI	ES	STRIPING	NHTSA	LOC	CATION Transit Hub Bond	TIGER Grant	Unallocated Bonds	Other Funding	TOTAL
DESCRIPT	TION em includes si	gning and stri	ping improve	ements at iden	tified bottlen	eck locations.	OJECT PH	MUN To Be	NICIPALITI Determine	ES d			+	Transit				

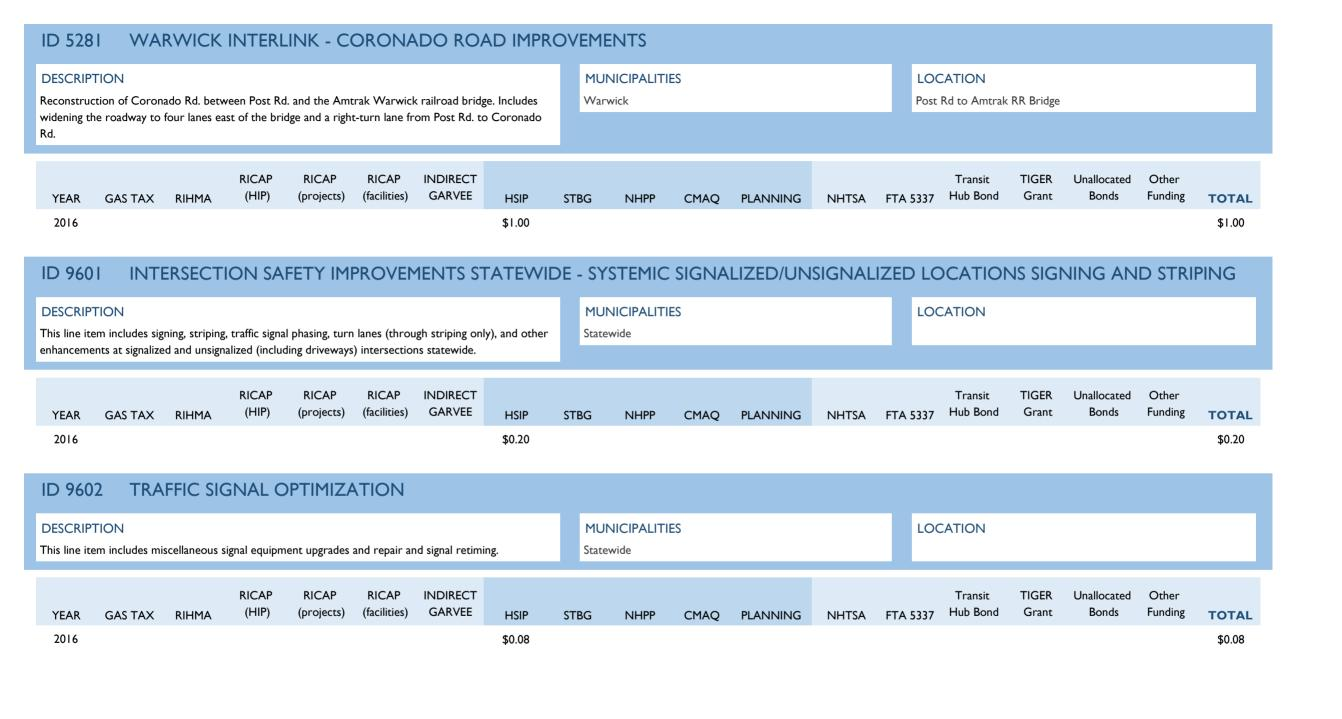


ID 1478	ROA	ADWAY	DEPAR	TURE M	ITIGATI	ON - SYS	STEMIC	ROAD\	WAY DI	ELINEA.	TION							
DESCRIPTION This line item may include p	includes the				•	rture crashes.	The work	MUI State	NICIPALITI wide	IES			LOC	CATION				
YEAR 0	GAS TAX	RIHMA	RICAP (HIP)	RICAP (projects)	RICAP (facilities)	INDIRECT GARVEE	HSIP \$0.06	STBG	NHPP	CMAQ	PLANNING	NHTSA	FTA 5337	Transit Hub Bond	TIGER Grant	Unallocated Bonds	Other Funding	TOTAL \$0.06
ID 2018	STA	TE TRA	FFIC CC	OMMISSIO	ON C6 -	EAST BA	AY/SOU	TH										
DESCRIPTIO		ric modificati	ons at locatio	ons approved	by the State ⁻	Traffic Commis	ssion.		NICIPALITI		Kingstown, Warr	en	Barri Dr., I Wille	East Providence t Ave, North	ce - Willet A	ddle Hwy, Midd Ave at Forbes (- Roger Willian	St, Willett A	ve at 548
													7 (7 C,	vvarren - at 7	70 I Iaiii St.			
YEAR 0	GAS TAX	RIHMA	RICAP (HIP)	RICAP (projects)	RICAP (facilities)	INDIRECT GARVEE	HSIP	STBG \$1.00	NHPP	CMAQ	PLANNING	NHTSA	FTA 5337	Transit Hub Bond	TIGER Grant	Unallocated Bonds	Other Funding	TOTAL \$1.00
			(HIP)	(projects)	(facilities)				NHPP	CMAQ	PLANNING	NHTSA		Transit	TIGER	Unallocated		
2016	LOC	CAL SAF	(HIP)	(projects)	(facilities)	GARVEE CRANST		\$1.00 MUI	NHPP NICIPALITI		PLANNING	NHTSA	LOC Norv Reser Ave (Transit Hub Bond CATION wood Ave (Bro	TIGER Grant oad St to N ranston St (Unallocated	Funding ok Ave (Cran Garfield Ave	\$1.00

ID 2020 LOCAL SAFETY IMPROVEMENTS - COVENTRY		
DESCRIPTION Installing a Road Diet and miscellaneous signing and striping improvements along Arnold Road	MUNICIPALITIES Coventry	LOCATION Arnold Road from Tiogue Avenue to New London Turnpike
RICAP RICAP RICAP INDIRECT YEAR GAS TAX RIHMA (HIP) (projects) (facilities) GARVEE HSIP 2016 \$0.40		Transit TIGER Unallocated Other FTA 5337 Hub Bond Grant Bonds Funding TOTAL \$0.40
ID 2021 INTERSECTION SAFETY IMPROVEMENTS TO ROLL		
DESCRIPTION The provision of an acceleration lane from Route 37 East onto Route 1 North	MUNICIPALITIES Warwick	Route 37 East Ramp to Route I Northbound
RICAP RICAP RICAP INDIRECT YEAR GAS TAX RIHMA (HIP) (projects) (facilities) GARVEE HSIP	p stbg nhpp cmaq planning nhtsa	Transit TIGER Unallocated Other FTA 5337 Hub Bond Grant Bonds Funding TOTAL
2016 \$1.00		\$1.00
ID 2022 INTERSECTION SAFETY IMPROVEMENTS TO HAI	RTFORD AVENUE AT RESERVOIR AVENU	JE JOHNSTON - JUGHANDLE
DESCRIPTION Construction of a jughandle access from Hartford Avenue to Reservoir Avenue	MUNICIPALITIES Johnston	LOCATION Intersection of Reservoir Avenue at Hartford Avenue (US 6)
RICAP RICAP RICAP INDIRECT		Transit TIGER Unallocated Other
YEAR GAS TAX RIHMA (HIP) (projects) (facilities) GARVEE HSIP	P STBG NHPP CMAQ PLANNING NHTSA	FTA 5337 Hub Bond Grant Bonds Funding TOTAL
YEAR GAS TAX RIHMA (HIP) (projects) (facilities) GARVEE HSIP 2016 \$1.00		FTA 5337 Hub Bond Grant Bonds Funding TOTAL \$1.00

ID 202	.3 LO	CAL SAF	ETY IMP	PROVEM	ENTS -	SOUTH I	KINGSTO	NWC										
DESCRIP		g safety impro	vements at n	nultiple locatio	ons in South I	Kingstown.			NICIPALITI h Kingstown				Mi Sa	OCATION ddlebridge Road gatucket Road a ute 108 at Chur ay	at the curve	es and at North	Road; Kers	ey Road;
YEAR 2016	GAS TAX	RIHMA	RICAP (HIP)	RICAP (projects)	RICAP (facilities)	INDIRECT GARVEE	HSIP \$0.40	STBG	NHPP	CMAQ	PLANNING	NHTSA	FTA 533	Transit 7 Hub Bond	TIGER Grant	Unallocated Bonds	Other Funding	TOTAL \$0.40
ID 202	4 INT	ERSECT	ION SA	FETY IM	PROVEN	MENTS T	O ROUT	E 102 A	AT ROU	JTE 117	COVENTE	RY - ROI	JNDA	BOUT				
	on of a round					. Also include aver Hill Road.	s enhanced		NICIPALITI entry, Scituat		nwich		Ro	OCATION ute 102 at Rout tuate, Route 3 a				Pike
YEAR	GAS TAX	RIHMA	RICAP (HIP)	RICAP (projects)	RICAP (facilities)	INDIRECT GARVEE	HSIP	STBG	NHPP	CMAQ	PLANNING	NHTSA	FTA 533	Transit 7 Hub Bond	TIGER Grant	Unallocated Bonds	Other Funding	TOTAL
YEAR 2016	GAS TAX	RIHMA					HSIP \$0.90	STBG	NHPP	CMAQ	PLANNING	NHTSA	FTA 533					TOTAL \$0.90
	.5 INT	ERSECT	(HIP)	(projects)	(facilities)	GARVEE	\$0.90				PLANNING FRANCIS			7 Hub Bond	Grant	Bonds	Funding	\$0.90
2016 ID 202 DESCRIP Enhanced t	.5 INT AN TION traffic signal in	ERSECT D PEDES	(HIP) TON SA STRIAN pedestrian v	(projects) FETY IMI IMPROV wayfinding imp	(facilities) PROVEN	GARVEE	\$0.90	DRIAL B		ARD A			PROV	7 Hub Bond	Grant - SIGN/	Bonds	Funding	\$0.90
2016 ID 202 DESCRIP Enhanced t	.5 INT AN TION traffic signal in	PERSECT D PEDES nprovements, emorial Boule	(HIP) TON SA STRIAN pedestrian v	(projects) FETY IMI IMPROV wayfinding imp	(facilities) PROVEN	GARVEE MENTS TO	\$0.90	DRIAL B	BOULEV NICIPALITI	ARD A			PROV	Hub Bond /IDENCE - OCATION morial Blvd at F	Grant - SIGN/	Bonds	Funding	\$0.90

ID 202	6 11	NTE	RSECT	ION SA	FETY IMI	PROVEN	1ENTS TO) AQUII	ONECK	AVENU	JE AT (GREEN EN	D AVEN	UE MID	DLETOV	VN - LE	FT TURN	I LANE	S
	ovements	_		videning to pr d Green End		n lanes on all	approaches to	the		NICIPALITI letown	ES				CATION te 138A at Gre	en End Ave	enue		
YEAR 2016	GAS T	ΑX	RIHMA	RICAP (HIP)	RICAP (projects)	RICAP (facilities)	INDIRECT GARVEE	HSIP \$2.60	STBG	NHPP	CMAQ	PLANNING	NHTSA	FTA 5337	Transit Hub Bond	TIGER Grant	Unallocated Bonds	Other Funding	TOTAL \$2.60
ID 202		NTE	RSECT	ION SAI	FETY IMI	PROVEN	MENTS TO) AIRPO				OW PARK	WARW			E SIGN.	AL CON	TROL	
DESCRIP [*] Installation		ve sigr	nal control ((ASC) traffic s	signal improve	ments along	Airport Road		Warv	VICIPALITI wick	ES				CATION ort Road from	Post Rd (L	JS I) to Warwi	ck Ave (Rou	te II7A)
YEAR 2016	GAS T	AX	RIHMA	RICAP (HIP)	RICAP (projects)	RICAP (facilities)	INDIRECT GARVEE	HSIP \$0.20	STBG	NHPP	CMAQ	PLANNING	NHTSA	FTA 5337	Transit Hub Bond	TIGER Grant	Unallocated Bonds	Other Funding	TOTAL \$0.20
ID 202	8 J	1HC	NSTON	l I-295 II	NTERCH	ANGE													
	n of a ne		-	•	safety and pro		or an adjacent o	commercial	Johns	NICIPALITI ston	ES					Exits 6 and	7 at the inters	section with	Greenville
YEAR	GAS T	AX	RIHMA	RICAP (HIP)	RICAP (projects)	RICAP (facilities)	INDIRECT GARVEE	HSIP	STBG	NHPP	CMAQ	PLANNING	NHTSA	FTA 5337	Transit Hub Bond	TIGER Grant	Unallocated Bonds	Other Funding	TOTAL
2016																	\$3.00	\$3.00	\$6.00



ID 960	4 SAFE	TY CO	RRIDOI	r impro	VEMEN	TS - STA	TEWIDE	ROAD	DIET II	NSTALL	ATION							
			ation of road	diets along fo	our-lane cross	s-sections thro	ugh restriping		NICIPALITI wide	ES			LOC	CATION				
YEAR 2016	GAS TAX	RIHMA	RICAP (HIP)	RICAP (projects)	RICAP (facilities)	INDIRECT GARVEE	HSIP \$0.10	STBG	NHPP	CMAQ	PLANNING	NHTSA	FTA 5337	Transit Hub Bond	TIGER Grant	Unallocated Bonds	Other Funding	TOTAL \$0.10
ID 960		TE TRA	FFIC CC	OMMISSIO	ON - TB	SD												
				ps, pedestrian	crossing dev	vices, left turn l	anes, etc.	MUN	VICIPALITI wide	ES			LOC	CATION				
YEAR 2016	GAS TAX	RIHMA	RICAP (HIP)	RICAP (projects)	RICAP (facilities)	INDIRECT GARVEE	HSIP	STBG \$0.06	NHPP	CMAQ	PLANNING	NHTSA	FTA 5337	Transit Hub Bond	TIGER Grant	Unallocated Bonds	Other Funding	TOTAL \$0.06
ID 960	8 ROA	DWAY	' DEPAR	KTURE M	IITIGATI	ION - HO	ORIZON"		JRVE EN	NHANC	EMENTS							ψ0.00
DESCRIPT		e installation	of signing an	d striping to e	enhance horiz	zontal curve de	lineation.	MUN State	VICIPALITI wide	ES			LOC	CATION				
YEAR	GAS TAX	RIHMA	RICAP (HIP)	RICAP (projects)	RICAP (facilities)	INDIRECT GARVEE	HSIP	STBG	NHPP	CMAQ	PLANNING	NHTSA	FTA 5337	Transit Hub Bond	TIGER Grant	Unallocated Bonds	Other Funding	TOTAL
2016							\$0.06											\$0.06

This line item includes crosswilks, wheelchair ramps, pedestrian crossing devices, left turn lanes, etc. This line item includes crosswilks, wheelchair ramps, pedestrian crossing devices, left turn lanes, etc. The part of the projects o	ID 961	0 ST/	ATE TRA	FFIC CO	OMMISSI	ON - PE	DESTRIA	N AND	INTERS	ECTIO	N SAFE	TY IMPRO	VEMENT	-S			
YEAR GAS TAX RIHMA (HIP) (projects) (facilities) GARVE HSIP STBG NHPP CMAQ PLANNING NHTSA FTA 5337 Hub Bond Grant Bonds Funding TOTAL \$0.42 \$1.60 \$1.6	This line it	em includes o			ps, pedestrian	crossing dev	rices, left turn la	ines, etc.			ES			LOG	CATION		
DESCRIPTION This line item includes geometric enhancements and ITS deployment at ramps exhibiting a high risk for wrong way driving. MUNICIPALITIES Statewide		GAS TAX						HSIP		NHPP	CMAQ	PLANNING	NHTSA	FTA 5337			
This line item includes geometric enhancements and ITS deployment at ramps exhibiting a high risk for wrong way driving. Statewide Transit TigER Unallocated Other Funding TOTAL AND COMPANION STATES TO ST			RONG V	VAY DR	IVING M	ITIGATI	ON - GE	OMETRI	C IMPR	OVEME	NTS TO	D RAMP FA	ACILITIE	S			
YEAR GAS TAX RIHMA (HIP) (projects) (facilities) GARVEE HSIP STBG NHPP CMAQ PLANNING NHTSA FTA 5337 Hub Bond Grant Bonds Funding TOTAL \$0.11 Solid	This line it	em includes g	eometric enh	ancements a	nd ITS deployr	ment at ramp	s exhibiting a h	igh risk for			ES			LOC	CATION		
ID I 100 I NHTSA PROGRAM GRANTS DESCRIPTION RIDOT administered competitive grant program for non-infrastructure safety intiatives. MUNICIPALITIES Statewide MUNICIPALITIES STATE WIGHT OF STATE OF STA		GAS TAX	RIHMA						STBG	NHPP	CMAQ	PLANNING	NHTSA	FTA 5337			
RIDOT administered competitive grant program for non-infrastructure safety intiatives. Statewide RICAP RICAP RICAP INDIRECT YEAR GAS TAX RIHMA (HIP) (projects) (facilities) GARVEE HSIP STBG NHPP CMAQ PLANNING NHTSA FTA 5337 Hub Bond Grant Bonds Funding TOTAL		01 NH	TSA PRO	OGRAM	GRANT	S		\$0.11									\$0.11
YEAR GAS TAX RIHMA (HIP) (projects) (facilities) GARVEE HSIP STBG NHPP CMAQ PLANNING NHTSA FTA 5337 Hub Bond Grant Bonds Funding TOTAL			ompetitive gra	nt program f	or non-infrasti	ructure safety	y intiatives.				ES			LOG	CATION		
2016 \$3.00	YEAR	GAS TAX	RIHMA					HSIP	STBG	NHPP	CMAQ	PLANNING	NHTSA	FTA 5337			TOTAL
	2016												\$3.00				\$3.00

ТОТ	AL ALLO	CATIO	N:	TRAFFIC	SAFET	CAPITA	L PROC	SRAM										
YEAR	GAS TAX	RIHMA	RICAP (HIP)	RICAP (projects)	RICAP (facilities)	INDIRECT GARVEE	HSIP	STBG	NHPP	CMAQ	PLANNING	NHTSA	FTA 5337	Transit Hub Bond	TIGER Grant	Unallocate d Bonds	Other Funding	TOTAL
2016	\$0.47	\$1.18	\$0.02	\$0.31			\$17.02	\$2.01				\$3.00				\$3.00	3	\$30.00

TRANSIT CAPITAL PROGRAM - RIDOT ID 2030 TRAVEL PLAZA **DESCRIPTION** LOCATION **MUNICIPALITIES** Development and construction of a travel plaza and associated facilities adjacent to I-95 I-95 near Exit I and the RI/CT Stateline Hopkinton RICAP **INDIRECT** TIGER Unallocated **RICAP RICAP** Transit Other **Hub Bond** Grant (HIP) (projects) (facilities) GARVEE Bonds **Funding** YEAR GAS TAX **RIHMA HSIP** STBG **NHPP** CMAO **PLANNING** NHTSA FTA 5337 **TOTAL** 2016 \$3.00 \$9.00 \$12.00 PAWTUCKET/CENTRAL FALLS TRANSIT CENTER ID 5011 **DESCRIPTION LOCATION MUNICIPALITIES** Proposed MBTA commuter rail station adjacent to downtown Pawtucket, and potential TOD, providing Pawtucket, Central Falls Conant Street to Dexter Street convenient access to employment centers in Boston and Providence. Project is currently in the preliminary engineering/environmental review phase. RICAP **RICAP RICAP** INDIRECT Transit **TIGER** Unallocated Other (HIP) (facilities) GARVEE Hub Bond Grant **Bonds** Funding (projects) YEAR GAS TAX RIHMA **HSIP** STBG **NHPP** CMAO **PLANNING** NHTSA FTA 5337 **TOTAL** 2016 \$0.93 \$0.43 \$0.40 \$0.10 ID 5184 DOWNTOWN PROVIDENCE ENHANCED TRANSIT CORRIDOR PROJECT **DESCRIPTION MUNICIPALITIES** LOCATION This project will provide scheduled, frequent bus service through the heart of Downtown Providence Washington, Exchange St, Chestnut, Richmond, Eddy Providence along a 1.4-mile corridor, connecting some of Rhode Island's largest employment hubs and world-class institutions to the downtown core and adjacent neighborhoods.

Transit

Hub Bond

NHTSA

FTA 5337

TIGER

Grant

Unallocated

Bonds

Other

Funding

TOTAL

RICAP

(HIP)

YEAR

2016

GAS TAX

RIHMA

RICAP

(projects)

RICAP

(facilities)

INDIRECT

GARVEE

HSIP

STBG

NHPP

CMAQ

PLANNING

ID 5204 PROVIDENCE STATION TRANSIT CENTER

DESCRIPTION

Creation of an expanded state-of-the-art transportation center/bus hub serving rail and bus passengers at the existing Amtrak and MBTA station

MUNICIPALITIES

LOCATION

Providence

INDIRECT **RICAP RICAP** RICAP Transit TIGER Unallocated Other Hub Bond (HIP) (facilities) **GARVEE** Grant Funding (projects) HSIP FTA 5337 Bonds TOTAL GAS TAX RIHMA STBG NHPP **PLANNING** YEAR NHTSA CMAQ 2016

\$35.00 \$35.00

TOTA	AL ALLO	CATIO	N :	TRANSIT	CAPITA	AL PROG	RAM -	RIDOT										
YEAR	GAS TAX	RIHMA	RICAP (HIP)	RICAP (projects)	RICAP (facilities)	INDIRECT GARVEE	HSIP	STBG	NHPP	CMAQ	PLANNING	NHTSA	FTA 5337	Transit Hub Bond	TIGER Grant	Unallocate d Bonds	Other Funding	TOTAL
2016	\$0.43	\$3.00	\$0.40							\$0.10				\$35.00	\$9.00			\$47.93

TRAN	ISIT OPE	ERATIC	DNS - F	RIDOT														
ID 710	I AMT	RAK A	CCESS F	EE														
costs for p	TION rators on the A roviding such a the MBTA ope	ccess, such a	s dispatching	g, police, statio	ons, routine	maintenance, e			NICIPALITI	ES			LO	CATION				
YEAR 2016	GAS TAX	RIHMA	RICAP (HIP)	RICAP (projects)	RICAP (facilities)	INDIRECT GARVEE	HSIP	STBG	NHPP	CMAQ \$2.60	PLANNING	NHTSA	FTA 5337	Transit Hub Bond	TIGER Grant	Unallocated Bonds	Other Funding	TOTAL \$2.60
ID 710 DESCRIP		ABILITY			ortheast Corr	ridor related to	o the	MUI	NICIPALITI	ES			LOG	CATION				
commuter	rail operations	. The RI Put	RICAP (HIP)	RICAP (projects)	RICAP (facilities)	INDIRECT GARVEE	HSIP	STBG	NHPP	CMAQ	PLANNING	NHTSA	FTA 5337	Transit Hub Bond	TIGER Grant	Unallocated Bonds	Other Funding	TOTAL
2016		\$0.24								\$1.29								\$1.53
ID 710	3 WIC	KFORD	JUNCT	TION OF	PERATIC	ONS												
•	TION al expenses to			•	ate of good r	epair, includinį	g routine	MUI	NICIPALITI	ES			LO	CATION				
YEAR	GAS TAX	RIHMA	RICAP (HIP)	RICAP (projects)	RICAP (facilities)	INDIRECT GARVEE	HSIP	STBG	NHPP	CMAQ	PLANNING	NHTSA	FTA 5337	Transit Hub Bond	TIGER Grant	Unallocated Bonds	Other Funding	TOTAL

ID 710	04 (۲Ο۱۲	IMO I E	K KAIL	MARKET	ING													
	fforts to p				ternative mode		•		MUI	NICIPALITII	ES			LOC	CATION				
YEAR 2016	GAS T	AX	RIHMA	RICAP (HIP)	RICAP (projects)	RICAP (facilities)	INDIRECT GARVEE	HSIP	STBG	NHPP	CMAQ \$0.10	PLANNING	NHTSA	FTA 5337	Transit Hub Bond	TIGER Grant	Unallocated Bonds	Other Funding	TOTAL \$0.10
	PTION scellaneou	s expe	nses that ca	an arise with	operations of A, or passenge	commuter ra	ail, including an	у	MUI	NICIPALITII	ES			LOC	CATION				
YEAR 2016	GAS T	AX	RIHMA	RICAP (HIP)	RICAP (projects)	RICAP (facilities)	INDIRECT GARVEE	HSIP	STBG	NHPP	CMAQ \$0.10	PLANNING	NHTSA	FTA 5337	Transit Hub Bond	TIGER Grant	Unallocated Bonds	Other Funding	TOTAL \$0.10
2016 ID 710 DESCRII Costs reir	06 S	CCI o Amtr	R CAPI	(HIP) TAL MA		(facilities)	GARVEE			NHPP NICIPALITII	\$0.10	PLANNING	NHTSA			_			

	07 MB	TA OPE	RATION	IS (CAPIT	TAL FOF	R OPERA	TIONS)											
					A with capital	funds that are	used on	MUN	NICIPALITIE	ES			LO	CATION				
YEAR 2016	GAS TAX	RIHMA	RICAP (HIP)	RICAP (projects)	RICAP (facilities)	INDIRECT GARVEE	HSIP	STBG	NHPP	CMAQ \$2.00	PLANNING	NHTSA	FTA 5337	Transit Hub Bond	TIGER Grant	Unallocated Bonds	Other Funding	TOTAL \$2.00
-	PTION RIPTA bus se		ting RI's three	e commuter ra		it would supple		MUN	NICIPALITIE	ES			LO	CATION				
YEAR	sis on weeken		RICAP (HIP)	RICAP (projects)	RICAP (facilities)	INDIRECT GARVEE	HSIP	STBG	NHPP	CMAQ \$0.50	PLANNING	NHTSA	FTA 5337	Transit Hub Bond	TIGER Grant	Unallocated Bonds	Other Funding	TOTAL \$0.50
ID 710)9 SLI	MMER SE								ψ0.50								ψ0.50
		III ILIX SI	RVICE					MUN	JICIPAI ITIE	FS			10	CATION				
DESCRIF This line it services co anticipated locations,	PTION tem involves t onnecting maj d that the initi	he start-up op or tourist attr al service in F g upon usage	perations and ractions and r Y16 will be li	recreational fa	cilities along l cends during	nited seasonal Narragansett B the summer se Iditional locatio	ay. It is ason at select	State	VICIPALITIE wide	ES			LO	CATION				

TOT	AL ALLO	OITAO	N :	TRANSIT	OPER/	ATIONS -	RIDOT											
YEAR	GAS TAX	RIHMA	RICAP (HIP)	RICAP (projects)	RICAP (facilities)	INDIRECT GARVEE	HSIP	STBG	NHPP	CMAQ	PLANNING	NHTSA	FTA 5337	Transit Hub Bond	TIGER Grant	Unallocate d Bonds	Other Funding	TOTAL
2016	\$0.03	\$0.51								\$7.09			\$0.10					\$7.73

TRA	NSPOR [*]	10ITAT	I ALTE	RNATI\	ES PRO	DGRAM														
ID 50	01 SA	E ROUT	ES TO	SCHOOL	INFRA	STRUCT	URE IMF	ROVEM	1ENTS F	OR BAI	RRINGTOI	N MIDDI	E SCH	HOOL						
			entation of i	nfrastructure	improvement	ts in prioritized	l areas aroun		NICIPALITI ngton	ES				LOCATION Middle Hwy, South Lake Dr, Seven Oaks Dr, Lincoln Ave						
YEAR 2016	GAS TAX	RIHMA \$0.04	RICAP (HIP)	RICAP (projects)	RICAP (facilities)	INDIRECT GARVEE	HSIP	STBG	NHPP	CMAQ	PLANNING	NHTSA	FTA 533	Transit 7 Hub Bond	TIGER Grant	Unallocated Bonds	Other Funding	TOTAL \$0.04		
	PTION	gn and implem				STRUCT		MUI	1ENTS F		MROSE EL	EMENTA	L(CHOOL CATION ddle Hwy, Pine A bunty Rd, Sherw		Rd, Highview Av	ve, Western	Ave, Old		
YEAR 2016	GAS TAX	RIHMA	RICAP (HIP)	RICAP (projects) \$0.05	RICAP (facilities)	INDIRECT GARVEE	HSIP	STBG	NHPP	CMAQ	PLANNING	NHTSA	FTA 533	Transit 7 Hub Bond	TIGER Grant	Unallocated Bonds	Other Funding	TOTAL \$0.05		
ID 50	14 CC	LUMBIA	HEIGH	TS STRE	ETSCAP	E														
DESCR Pedestria		ts and bus she	elter to serve	e a low-income	e housing dev	relopment.			NICIPALITI lestown	ES				DCATION annock						
YEAR 2016	GAS TAX	RIHMA	RICAP (HIP)	RICAP (projects) \$0.43	RICAP (facilities)	INDIRECT GARVEE	HSIP	STBG	NHPP	CMAQ	PLANNING	NHTSA	FTA 533	Transit 7 Hub Bond	TIGER Grant	Unallocated Bonds	Other Funding	TOTAL \$0.43		

ID 50	21 S/	AFE	ROUT	ES TO	SCHOOL	INFRA	STRUCT	URE IMP	ROVEM	1ENTS F	OR WE	STERN HII	LLS MIDI	DLE SC	HOOL						
		•	•	entation of i	nfrastructure i	improvement	s in prioritized	l areas around		NICIPALITII ston	ES				LOCATION Ambrose St, Cranston St						
YEAR 2016	GAS T	λX	RIHMA	RICAP (HIP)	RICAP (projects) \$0.05	RICAP (facilities)	INDIRECT GARVEE	HSIP	STBG	NHPP	CMAQ	PLANNING	NHTSA	FTA 5337	Transit Hub Bond	TIGER Grant	Unallocated Bonds	Other Funding	TOTAL \$0.05		
DESCRIPTION Complete the final design and implementation of infrastructure improvements in prioritized areas around the Kent Heights Elementary School. MUNICIPALITIES E. Providence University of the Kent Heights Elementary School. MUNICIPALITIES E. Providence University of the Kent Heights Elementary School.													Howland A		Ave, Dover	Ave,					
YEAR 2016	GAS TA	λX	RIHMA	RICAP (HIP)	RICAP (projects) \$0.03	RICAP (facilities)	INDIRECT GARVEE	HSIP	STBG	NHPP	CMAQ	PLANNING	NHTSA	FTA 5337	Transit Hub Bond	TIGER Grant	Unallocated Bonds	Other Funding	TOTAL \$0.03		
2016 ID 50 DESCRI Complete	40 S /	AFE esign a	ROUT	(HIP)	(projects) \$0.03	(facilities)	GARVEE	URE IMP	ROVEM		OR MY	PLANNING RON FRAN		E MENT	Hub Bond	Grant	Bonds				

ID 5058 MAIN STREET HANDICAP ACCESS SIDEWALK **DESCRIPTION MUNICIPALITIES** LOCATION Design/construction of the sidewalk that runs approximately 1,000 feet along Main Street (Rt 3) from Hopkinton Highview Avenue to Spring Street (Rt 138) Highview Avenue to Spring Street, including modification of existing drainage structures, where necessary, replacement of curbs with granite curbing, and restoration of a crosswalk. RICAP **RICAP RICAP** INDIRECT Transit **TIGER** Unallocated Other (HIP) GARVEE Hub Bond Grant (projects) (facilities) Bonds Funding RIHMA HSIP FTA 5337 YEAR GAS TAX STBG NHPP CMAO **PLANNING** NHTSA TOTAL 2016 \$0.12 \$0.12 ID 5088 SAFE ROUTES TO SCHOOL INFRASTRUCTURE IMPROVEMENTS FOR NARRAGANSETT PIER MIDDLE SCHOOL **DESCRIPTION MUNICIPALITIES LOCATION** Complete the final design and implementation of infrastructure improvements in prioritized areas around Narragansett South Pier Rd, Mariner Rd, Thayer Ave, Prospect Ave, Central St, the Narragansett Pier Middle School. Fifth Ave RICAP **RICAP** RICAP **INDIRECT** Transit TIGER Unallocated Other Grant (HIP) (projects) (facilities) GARVEE Hub Bond Bonds Funding GAS TAX RIHMA **HSIP** STBG NHPP **PLANNING** NHTSA FTA 5337 **TOTAL** YEAR CMAQ 2016 \$0.08 \$0.08 ID 5089 SOUTH COUNTY BIKE PATH COMPLETION **DESCRIPTION MUNICIPALITIES** LOCATION Design and construction of the final segment of the William C. O'Neill (South County Bike Path) to Mumford Rd. to Route IA Narragansett Narragansett Town Beach using a permittable off-road route through Canonchet Farm. RICAP **RICAP RICAP** INDIRECT Transit TIGER Unallocated Other (HIP) Grant (projects) (facilities) GARVEE Hub Bond Bonds **Funding** RIHMA HSIP FTA 5337 GAS TAX STBG NHPP **PLANNING** NHTSA **TOTAL** YEAR CMAO

\$0.20

2016

\$0.20

ID 5095 SOUTHEAST LIGHTHOUSE MUSEUM REHABILITATION **DESCRIPTION MUNICIPALITIES** LOCATION Repair lighthouse tower cast iron elements, including lighthouse lantern level and watch level decking, New Shoreham Southeast Lighthouse doors, and railings RICAP **RICAP RICAP** INDIRECT Transit TIGER Unallocated Other (HIP) (projects) (facilities) GARVEE Hub Bond Grant Bonds **Funding** RIHMA HSIP FTA 5337 YEAR GAS TAX STBG **NHPP PLANNING** NHTSA TOTAL 2016 \$0.60 \$0.60 ID 5114 SMITH'S CASTLE TRANSPORTATION ALTERNATIVE PROJECT MUNICIPALITIES **DESCRIPTION** LOCATION Post Rd/55 Richard Smith Drive Widening the entrance to Smith's Castle where Richard Smith Drive meets Post Road, the creation of a N. Kingstown loop road and associated storm water system and new but downsized parking area to accommodate bus parking. **RICAP RICAP RICAP** INDIRECT Transit TIGER Unallocated Other Grant **Funding** (HIP) (projects) (facilities) GARVEE Hub Bond Bonds YEAR GAS TAX RIHMA **HSIP** STBG **NHPP PLANNING** NHTSA FTA 5337 **TOTAL** CMAQ 2016 \$0.30 \$0.30 ID 5156 **EXCHANGE STREET ENHANCEMENT DESCRIPTION MUNICIPALITIES** LOCATION Sidewalk replacement, crosswalks, street trees, and uplighting. Roosevelt Ave to Broadway Pawtucket **RICAP RICAP INDIRECT** Transit **RICAP TIGER** Unallocated Other (HIP) **GARVEE** Hub Bond Grant (projects) (facilities) Bonds **Funding HSIP** FTA 5337 YEAR GAS TAX RIHMA STBG **NHPP** CMAQ **PLANNING** NHTSA **TOTAL** 2016 \$0.50 \$0.50

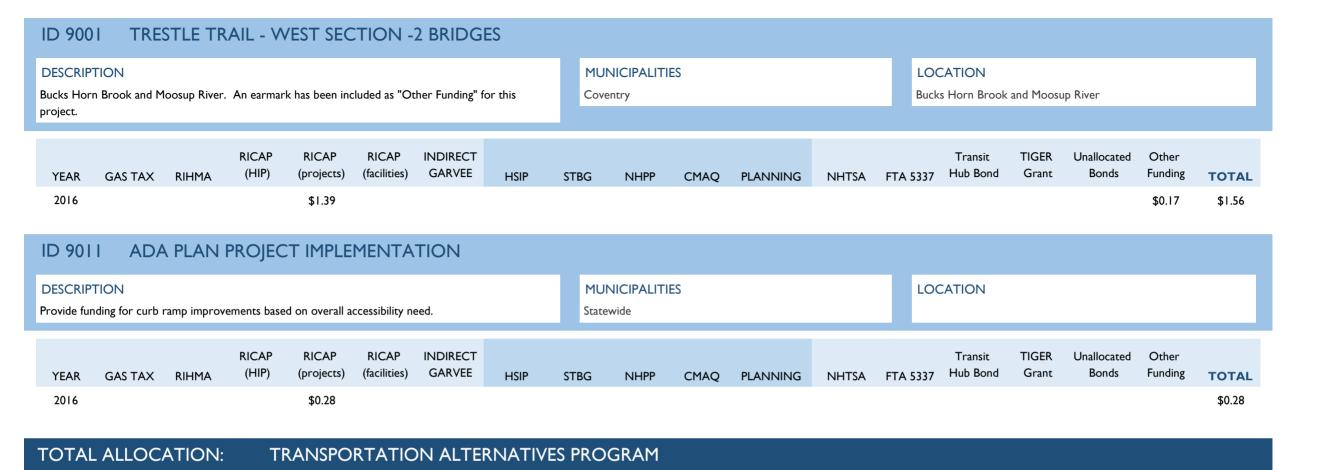
DESCRIPTION MUNICIPALITIES LOCATION Position Hard Scrabble commemorative plaque currently located at the traffic island at Canal and North Providence Canal-North Main Streets to Roger Williams Park Main Streets with the commemorative plaques at the site of the existing Snow Town plaque in Roger Williams National Park. RICAP **RICAP RICAP** INDIRECT Transit TIGER Unallocated Other (HIP) **GARVEE** Hub Bond Grant **Funding** (projects) (facilities) Bonds **PLANNING** FTA 5337 TOTAL YEAR GAS TAX RIHMA **HSIP** STBG NHPP CMAO NHTSA 2016 \$0.04 \$0.04 ID 5224 SAFE ROUTES TO SCHOOL INFRASTRUCTURE IMPROVEMENTS FOR GALLAGHER MIDDLE AND MCCABE ELEMENTARY SCHOOLS **DESCRIPTION MUNICIPALITIES LOCATION** Complete the final design and implementation of infrastructure improvements in prioritized areas around Smithfield Pleasant View Ave, Tunmore Rd, Cedar Swamp Rd, Spragueville Rd, the Gallagher Middle and McCabe Elementary Schools. Indian Run Tr RICAP **RICAP** RICAP **INDIRECT** Transit TIGER Unallocated Other Grant **Funding** (HIP) (projects) (facilities) GARVEE Hub Bond Bonds YEAR GAS TAX RIHMA **HSIP** STBG NHPP NHTSA FTA 5337 **TOTAL** CMAQ **PLANNING** 2016 \$0.03 \$0.03 ID 5253 **RECREATIONAL TRAILS PROGRAM DESCRIPTION MUNICIPALITIES** LOCATION The program, coordinated by RIDEM, provides funds to develop and maintain recreational trails and trail-Statewide related facilities for both non-motorized and motorized recreational trail uses. RICAP **RICAP RICAP** INDIRECT Transit TIGER Unallocated Other (HIP) **Hub Bond Funding** (projects) (facilities) GARVEE Grant Bonds RIHMA HSIP FTA 5337 GAS TAX NHPP **PLANNING** NHTSA **TOTAL** YEAR STBG 2016 \$2.50 \$2.50

ID 5217

HARD SCRABBLE-SNOW TOWN PROJECT

ID 5260 OLD STON	E BRIDGE													
DESCRIPTION Repairing, improving, and restoring the sidewalks, lighting, landscaping, and other sidewalks.	_	ent as well as the inclusio	n of	MUNICIPALITIES LOCATION Tiverton										
YEAR GAS TAX RIHMA 2016 \$0.42		RICAP INDIRECT (facilities) GARVEE	HSIP	STBG	NHPP	CMAQ	PLANNING	NHTSA	FTA 5337	Transit Hub Bond	TIGER Grant	Unallocated Bonds	Other Funding	TOTAL \$1.60
·	ES TO SCHOOL I	INFRASTRUCT	URE IMPR	OVEM	ENTS FC	OR HU	GH COLE	ELEMEN	TARY S	CHOOL	AND	KICKEMU	IIT MIDI	
DESCRIPTION Complete the final design and implementation the Hugh Cole Elementary and Kicker				MUN Warre	IICIPALITIES en	S				ATION ard Ave, Hugh	n Cole Rd,	Child St, Asylur	n Rd	
YEAR GAS TAX RIHMA 2016		RICAP INDIRECT (facilities) GARVEE	HSIP	STBG	NHPP	CMAQ	PLANNING	NHTSA	FTA 5337	Transit Hub Bond	TIGER Grant	Unallocated Bonds	Other Funding	TOTAL \$0.34
ID 5268 WATER STE	reet sidewalks	AND STREETS	SCAPE											
DESCRIPTION ADA compliant sidewalk and streetsco	ape improvements			MUN Warre	IICIPALITIES en	S				CATION or Street from	Route 114	to Campbell St	ī.	
										Transit	TIGER	Unallocated	Other	

ID 528	85	SAFE	ROUT	ES TO S	CHOOL	INFRA	STRUCT	URE IMPI	ROVEM	1ENTS F	OR STA	ATE STREE	T ELEME	NTAR'	r schoo	DL				
DESCRII Complete the State	e the fir	nal design		entation of in	nfrastructure i	mprovement	s in prioritized	l areas around		NICIPALIT terly	IES			We	LOCATION Westminster St, Champion St, Hollis St, Emerald St, State St, Fairview Ave					
YEAR 2016	GA	AS TAX	RIHMA	RICAP (HIP)	RICAP (projects) \$0.09	RICAP (facilities)	INDIRECT GARVEE	HSIP	STBG	NHPP	CMAQ	PLANNING	NHTSA	FTA 5337	Transit Hub Bond	TIGER Grant	Unallocated Bonds	Other Funding	TOTAL \$0.09	
	PTION the fir	N nal design		entation of in				URE IMPI	MUI	1ENTS F		TIZENS AN	D POTH	LC Rot	CATION		HOOLS lande PI, Chalap	oa Ave, Mori	n Heights	
YEAR 2016	GA	AS TAX	RIHMA \$0.04	RICAP (HIP)	RICAP (projects)	RICAP (facilities)	INDIRECT GARVEE	HSIP	STBG	NHPP	CMAQ	PLANNING	NHTSA	FTA 5337	Transit Hub Bond	TIGER Grant	Unallocated Bonds	Other Funding	TOTAL \$0.04	
ID 532	20	BLAC	CKSTO	NE RIVE	R BIKEV	VAY - SI	EGMENT	8C												
•	nits for	r 8C are c		er segment 8 or river cros		2016 TIP und	der S&D. Most	:ly off-road		NICIPALIT onsocket; N.					CATION d Spring Park t	o MA borde	er			
YEAR 2016	GA	AS TAX	RIHMA \$0.21	RICAP (HIP)	RICAP (projects)	RICAP (facilities)	INDIRECT GARVEE	HSIP	STBG \$1.18	NHPP	CMAQ	PLANNING	NHTSA	FTA 5337	Transit Hub Bond	TIGER Grant	Unallocated Bonds	Other Funding	TOTAL \$1.39	



Transit

Hub Bond

NHTSA FTA 5337

TIGER

Grant

Unallocate

d Bonds

Other

Funding

0.17

TOTAL

\$11.09

RICAP

(HIP)

\$0.50

YEAR

2016

GAS TAX

RIHMA

\$5.08

RICAP

(projects)

\$4.16

RICAP

(facilities)

INDIRECT

GARVEE

HSIP

STBG

\$1.18

NHPP

CMAO

PLANNING

OTHER TRANSIT INITIATIVES - RIPTA

ID 7015 TRANSIT SERVICE INITIATIVES

DESCRIPTION

This program's funds are used to support continuing operations of the R-Line and to defray three years of the cost of new pilot service projects.

MUNICIPALITIES

Statewide

YEAR	STATE FUNDING	RICAP	5307	5339	5310	5311	5337	CMAQ	TIGER GRANT	TOTAL	
2016	\$0.24							\$0.96		\$1.20	

ID 7016 PASSENGER INITIATIVES

DESCRIPTION

This program's funds are used towards distribution of timetables and transit marketing materials at intermodal facilities, on the web, and other key points within the state's transportation network.

MUNICIPALITIES

YEAR	STATE FUNDING	RICAP	5307	5339	5310	5311	5337	CMAQ	TIGER GRANT	TOTAL	
2016								\$0.50		\$0.50	

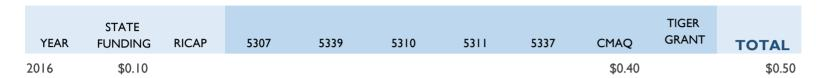
ID 7018 COMMUTER RESOURCES

DESCRIPTION

The program includes commuter outreach and education, promotion of transit incentive programs, and transit fare subsidies or similar efforts.

MUNICIPALITIES

Statewide



ID 7020 DOWNTOWN PROVIDENCE ENHANCED TRANSIT CORRIDOR PROJECT

DESCRIPTION

This project will provide scheduled, frequent bus service through the heart of Downtown Providence along a 1.4-mile corridor, connecting some of Rhode Island's largest employment hubs and world-class institutions to the downtown core and adjacent neighborhoods.

MUNICIPALITIES

Providence

YEAR	STATE FUNDING	RICAP	5307	5339	5310	5311	5337	CMAQ	TIGER GRANT	TOTAL	
2016		\$4.00							\$13.00	\$17.00	

ID 7021 TRANPORTATION SUPPORT PROJECTS

DESCRIPTION

This program allocates funding for expansion of passenger facilities and amenities such as bus stop signs, bus shelters, park and ride lots and transit hubs.

MUNICIPALITIES

YEAR	STATE FUNDING	RICAP	5307	5339	5310	5311	5337	CMAQ	TIGER GRANT	TOTAL	
2016								\$0.50		\$0.50	

ID 7022 VEHICLES, REVENUE (REPLACEMENT)

DESCRIPTION

This program funds replacement of revenue vehicles, which includes busses, trolleys, and vans used in fixed route service.

MUNICIPALITIES

Statewide

YEAR	STATE FUNDING	RICAP	5307	5339	5310	5311	5337	CMAQ	TIGER GRANT	TOTAL	
2016	\$0.22							\$0.88		\$1.10	

TOTAL ALLOCATION OTHER TRANSIT INITIATIVES - RIPTA

YEAR	STATE FUNDING	RICAP	5307	5339	5310	5311	5337	CMAQ	TIGER GRANT	TOTAL
2016	\$0.56	\$4.00						\$3.24	\$13.00	\$20.80

TRANSIT CAPITAL PROGRAM - RIPTA ID 7001 **FIXED ROUTE VEHICLE REPLACEMENT** DESCRIPTION **MUNICIPALITIES** This program funds the regular replacement of revenue vehicles. Statewide **TIGER** STATE **GRANT** YEAR **FUNDING RICAP** 5307 5339 5310 5311 5337 CMAQ TOTAL 2016 \$12.15 \$2.43 \$7.12 \$2.60 ID 7002 PARATRANSIT VEHICLE REPLACEMENT DESCRIPTION **MUNICIPALITIES** This program will upgrade the current fleet of passenger vans. Statewide **TIGER** STATE **GRANT** YEAR **FUNDING RICAP** 5307 5339 5310 5311 5337 **CMAQ TOTAL** \$0.58 \$1.20 \$2.90 2016 \$1.12

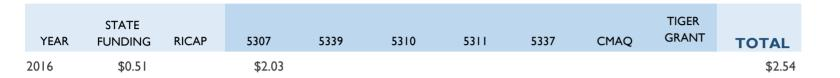
ID 7008 ITS UPGRADES

DESCRIPTION

This program funds the purchase of a variety of Intelligent Transportation System (ITS) equipment, including both regular replacement of standard information systems as well as upgrades.

MUNICIPALITIES

Statewide



ID 7009 EQUIPMENT AND SUPPLIES

DESCRIPTION

This item funds replacement of support equipment, capital supplies and non-revenue vehicles.

MUNICIPALITIES

Statewide

YEAR	STATE FUNDING	RICAP	5307	5339	5310	5311	5337	CMAQ	TIGER GRANT	TOTAL
2016	\$0.49		\$1.98							\$2.47

ID 7010 PREVENTATIVE MAINTENANCE

DESCRIPTION

This program supports maintenance department salaries, maintenance supplies, and contracted work such as elevator repair, inspection of generators, and repairs to bus lifts.

MUNICIPALITIES

	STATE								TIGER		
YEAR	FUNDING	RICAP	5307	5339	5310	5311	5337	CMAQ	GRANT	TOTAL	
2016	\$2.95		\$11.80							\$14.75	

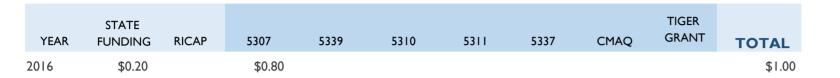
ID 7011 ADMINISTRATIVE FACILITY UPGRADES

DESCRIPTION

This program funds repairs to RIPTA's Elmwood and Newport bus garages, Elmwood administrative offices, and Elmwood solar bus storage facility.

MUNICIPALITIES

Statewide



ID 7012 PASSENGER FACILITY UPGRADES

DESCRIPTION

This program funds improvements to passenger hubs, bus shelters, and transit corridors, as identified in RIPTA's strategic plan.

MUNICIPALITIES

Statewide

YEAR	STATE FUNDING	RICAP	5307	5339	5310	5311	5337	CMAQ	TIGER GRANT	TOTAL
2016	\$0.14		\$0.56							\$0.70

ID 7019 EAST SIDE BUS TUNNEL

DESCRIPTION

This project will include repairs associated with programmed improvements for the East Side Bus Tunnel.

MUNICIPALITIES

Providence

YEAR	STATE FUNDING	RICAP	5307	5339	5310	5311	5337	CMAQ	TIGER GRANT	TOTAL	
2016	\$0.01						\$0.05			\$0.06	

TOTAL ALLOCATION TRANSIT CAPITAL PROGRAM - RIPTA

YEAR	STATE FUNDING	RICAP	5307	5339	5310	5311	5337	CMAQ	TIGER GRANT	TOTAL	
2016	\$7.31		\$25.49	\$3.72			\$0.05			\$36.57	

TRANSIT OPERATIONS - RIPTA ID 7004 TRANSPORTATION FOR INDIVIDUALS WITH DISABILIES DESCRIPTION **MUNICIPALITIES** This program provides scheduled door to door paratransit service for qualified individuals on paratransit Statewide vans. TIGER STATE **GRANT** YEAR **FUNDING RICAP** 5307 5339 5310 5311 5337 CMAQ **TOTAL** 2016 \$0.70 \$2.78 \$3.48 ID 7005 **RURAL OPERATIONS/INTERCITY BUS** DESCRIPTION **MUNICIPALITIES** This program defrays half the cost of rural service as well as training, technical assistance and support Statewide services that benefit the rural areas of the state. **TIGER STATE**

YEAR

2016

FUNDING

\$0.12

RICAP

5307

5339

5310

5311

\$0.12

5337

GRANT

TOTAL

\$0.24

CMAQ

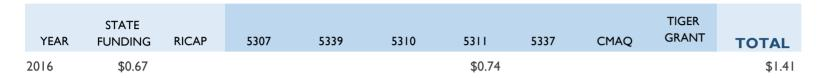
ID 7006 RURAL TECHNICAL ASSISTANCE PROGRAM

DESCRIPTION

This program defrays half the cost of rural service as well as training, technical assistance and support services that benefit the rural areas of the state.

MUNICIPALITIES

Statewide



ID 7007 SERVICE TO JOBS AND TRAINING

DESCRIPTION

This program offsets the costs of providing fixed route service associated with the Jobs Access Reverse Commute program. These routes support urban residents commuting to jobs in lower density areas.

MUNICIPALITIES

Statewide

YEAR	STATE FUNDING	RICAP	5307	5339	5310	5311	5337	CMAQ	TIGER GRANT	TOTAL
2016	\$0.59		\$0.59							\$1.18

ID 7013 PLANNING, OUTREACH AND TRAINING

DESCRIPTION

This program supports RIPTA's long- and short- term transit planning efforts, including data collection and analysis, transit service evaluation, and execution of plans and studies.

MUNICIPALITIES

YEAR	STATE FUNDING	RICAP	5307	5339	5310	5311	5337	CMAQ	TIGER GRANT	TOTAL	
2016	\$0.21		\$0.83							\$1.04	

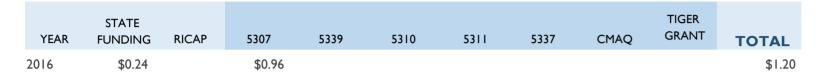
ID 7014 MOBILITY MANAGEMENT

DESCRIPTION

This program funds activities which support RIde (paratransit) coordination and brokerage activities.

MUNICIPALITIES

Statewide



TOTAL ALLOCATION TRANSIT OPERATIONS - RIPTA

YEAR	STATE FUNDING	RICAP	5307	5339	5310	5311	5337	CMAQ	TIGER GRANT	TOTAL	
2016	\$2.52		\$5.17			\$0.86				\$8.55	

FFY 2016 Project Status Report

Public Review Draft - April 25, 2016

PROGRAM/PROJECT FROM EXISTING FFY16	MUNICIPALITY	LIMITS	EXISTING FFY16 ALLOCATION	STATUS
Administrative Program				
Eeo/Training/Motor Carrier Safety Motor Fuel Tax Evasion Prevention Program Project Modifications			\$ 1.00 \$ 0.10 \$ 8.00	These projects are accounted for in highway safety or the individual capital programs.
Bike/Pedestrian Program				
Safe Routes to School	Statewide		\$ 1.00	Multiple Projects at 36 Schools; 16 completed, 20 active. Conceptual Design Reports completed. The STIP FFY 16 identifies \$0.77 million in funding for multiple Safe Routes to Schools projects as well as \$5.38 in the draft STIP 17-25.
Recreational Trails Program	Statewide		\$ 0.60	The Recreational Trails Program (ID 5253) has been allocated \$2.50 million in the proposed STIP FFY 16, as well as \$5.21 million in the draft STIP 17-25.
	Statewide			RIDOT is completing an ongoing effort to print new maps in FFY 16.
Colt State Park Bike Path	Bristol		\$ 0.59	Construction has been completed.
Other Bike Projects - Listed Under Study & Development			\$ 5.00	the draft STIP 17-25 and include more than \$60 million in funding.
Massasoit Ave Sidewalks	Barrington	Martin Ave and Arvin Ave	Study & Development	This project was not prioritized for funding by the TAC as part of the FFY 17-25 STIP review and therefore is not proposed to be included in the FFY 16 STIP or FFY 17-25 STIP.
	Central Falls, Cumberland, Pawtucket	Branch St in Pawtucket to Heritage Park in Cumberland	Study & Development	This project was not prioritized for funding by the TAC as part of the FFY 17-25 STIP review and therefore is not proposed to be included in the FFY 16 STIP or FFY 17-25 STIP.
Ice Road Bike Path	Jamestown	North Rd to East Shore Rd	Study & Development	This project was not prioritized for funding by the TAC as part of the FFY 17-25 STIP review and therefore is not proposed to be included in the FFY 16 STIP or FFY 17-25 STIP.
lamestown Bridge / Pedestrian Access	Jamestown, North Kingstown	Access on and off the Jamestown Bridge	Study & Development	This project (ID 5060) was prioritized for funding by the TAC and has been included in the STIP 17-25 for \$0.80 in funding in FFY 22 under the Transportation Alternatives Program.
South County Bike Path Extension	Narragansett	Mumford Rd to Narragansett Pier Village/Town Beach	Study & Development	This project (ID 5089) was prioritized for funding by the TAC and has been included in the STIP 17-25 for \$8.3 million in funding in FFY 2017 under the Transportation Alternatives Program.
West Side Road Sidewalks	New Shoreham	Ocean Rd to Champlin Marina	Study & Development	This project (ID 5096) was prioritized for funding by the TAC and has been included in the STIP 17- 25 for \$ 1.22 million in funding in FFY 2018 under the Transportation Alternatives Program.
Blackstone River Bikeway - Segment 3A	Pawtucket	Pawtucket Landing to Branch St	Study & Development	This project (ID's 9012 and 9013) was prioritized for funding by the TAC. RIDOT split the project into two separate line items, which are both included in the STIP 17-25 for funding in FFY 23.
Sprague Street Sidewalks to High School	Portsmouth	North side of Sprague St from East Main Rd. to Bristol Ferry Road, and on both sides of Sprague St from Education Lane to East Main Rd.	Study & Development	This project (ID 5166) was prioritized for funding by the TAC and has been included in the STIP 17-25 for \$0.50 million in funding in FFY 2017 under the Transportation Alternatives Program.
URI / South County Bike Path Connector	South Kingstown	Flagg Rd to South County Bike Path	Study & Development	This project was not prioritized for funding by the TAC as part of the FFY 17-25 STIP review and therefore is not proposed to be included in the FFY 16 STIP or FFY 17-25 STIP.
Tiverton Bike Path	Tiverton	Sakonnet River Bridge to MA Stateline along Newport Secondary Railroad ROW	Study & Development	This project was not prioritized for funding by the TAC as part of the FFY 17-25 STIP review and therefore is not proposed to be included in the FFY 16 STIP or FFY 17-25 STIP.

PROGRAM/PROJECT FROM EXISTING FFY16	MUNICIPALITY	LIMITS	EXISTING FFY16 ALLOCATION	STATUS
Pawtuxet Riverwalk	Warwick	Along Pawtuxet River from Father Tirocchi Field/Washington Secondary Bike Path to Greenwich Village Apts./Shalom Housing	Study & Development	This project was not prioritized for funding by the TAC as part of the FFY 17-25 STIP review and therefore is not proposed to be included in the FFY 16 STIP or FFY 17-25 STIP.
Blackstone River Bikeway -Segment 8B	Woonsocket, North Smithfield	Truman Dr. in Woonsocket to MA Stateline	Study & Development	This project (ID 5318) was prioritized for funding by the TAC and has been included in the STIP 17- 25 for \$2.48 million funding in FFY 2017 under the Transportation Alternatives Program.
Bridge Program				
Bridge Design	Statewide		\$ 6.00	
Bridge ROW	Statewide		\$ 0.50	All of these line items have been incorporated into either the Bridge Maintenance or Bridge
Bridge Inspection Program	Statewide		\$ 8.00	
Bridge Preventative Maintenance	Statewide		\$ 2.00	Capital Programs.
Program to Eliminate Structurally Deficient Bridges	Statewide	<u> </u>	\$ 4.00	
Howard Road Bridge No. 459	Cumberland	Howard Rd over the Abbott Run River	\$ 1.00	This bridge is included in the draft STIP 17-25 in Bridge Group 48, scheduled for \$16.43 of funding in FFY23-25.
Meshanticut Interchange, Bridge Contract 3	Cranston, Warwick	Includes the following bridges: 821, 820, 245, 246, 490 and 491. Route 2/5/295 interchange area.	\$ 5.00	This group of bridges is currently under construction and are included in the proposed STIP FFY 16 as ID 802, Projects Currently Under Construction with \$10 million in funding. This group of bridges has also been included in the STIP 17-25 within Bridge Group 12, funded in FFY 17-18 at \$7.83 million and within Bridge Group 42, funded in FFY 21-24 at \$11.38 million.
Newel Bridge No. 204	Cumberland	Diamond Hill Rd (Rt 114) over East Branch Sneech Brook	\$ 1.50	This bridge is included in the draft STIP 17-25 in Bridge Group 17, scheduled for \$15.17 million of funding in FFY 18-20.
Teft Hill Trail Bridge No. 592	Exeter	I-95 over the Teft Hill Trail	\$ 2.50	This bridge is included in the draft STIP 17-25 in Bridge Group 67T, scheduled for \$3 million of funding in FFY 18.
Simmonsville Bridge No. 326	Johnston	Simmonsville Ave over Simmons Brook	\$ 1.00	This bridge is included in the draft STIP 17-25 in Bridge Group 57C, scheduled for \$0.30 million of funding in FFY 17-18.
Central Street Bridge No. 449	N. Smithfield	Central St over the N. Smithfield Expwy (Rt 146)	\$ 1.00	This bridge is included in the proposed STIP FFY 16, as part of Bridge Group 70B, which has been allocated \$4.34 million.
Branch River Bridge No. 108	N. Smithfield	Great Rd (Rt 146A) over the Branch River	\$ 1.00	This bridge is included in the draft STIP 17-25 in Bridge Group 38, scheduled for \$5.43 million in FFY 17-19.
Dean Street Bridge No. 776	Providence	Dean St over Rt 6, Harris Ave and Amtrak	\$ 4.00	This bridge is included in the draft STIP 17-25 in Bridge Group 20, scheduled for \$12.04 million in FFY 22-24.
Broadway Ramp Overpass (Tobey St) Bridge No. 509	Providence	Rt 6 Ramp over Rt 6, Amtrak & P&W RR	\$ 5.00	This bridge is included in the proposed FFY16 and draft STIP 17-25 as part of the 6/10 Project.
Harbor Junction Bridge, No. 131	Providence	Elmwood Ave (Rt 1) over P&W RR	\$ 1.50	This bridge is included in the proposed FFY 16 as part of Bridge Group 57, which has been allocated \$12.4 million.
Big River Bridge, No. 34	W. Greenwich	Nooseneck Hill Rd (Rt 3) over Big River	\$ 1.00	This bridge is included in the proposed FFY 16 as part of Bridge Group 57, which has been allocated \$12.4 million.
South County Freeway Bridge, No. 686	Warwick	I-85 North Bound over Rt 4/South County Freeway Ramp	\$ 1.00	This bridge is included in the proposed FFY 16 as part of Bridge Group 52A, which has been allocated \$1.0 million.
CMAQ				
South County Commuter Rail		Providence to Wickford Junction	\$ 5.00	Funding for commuter rail service from Providence to Wickford Junction has been incorporated under Transit Operations-RIDOT and funded at \$7.7 million for FFY 2016.
Bike/Pedestrian Projects	Statewide		\$ 1.50	Some of these projects have been incorporated into the Transportation Alternatives Program within the proposed STIP FFY 16 and the draft STIP 17-25. See status of FFY 2013-2016 Bike/Pedestrian Projects including those listed in Study and Development under the Bike/Pedestrian Program listing above.
Highway Program				
Highway Design			\$ 2.00	This project is now part of design oversight within the planning function, and also incorporated into the pavement program.

PROGRAM/PROJECT FROM EXISTING FFY16	MUNICIPALITY	LIMITS	EXISTING FFY16 ALLOCATION	STATUS
Highway ROW			\$ 0.50	This project is now part of the property management function, and also incorporated into the pavement capital program.
ADA Projects*			\$ 2.00	Some of these projects have been incorporated into the Transportation Alternatives Program within the proposed STIP FFY 16 and the draft STIP 17-25.
South County Trail (Route 2) ADA Projects	Charlestown	Carolina Back Rd. to Old Mill Lane	Listed at Candidate ADA Project	The project was not prioritized by the Town of Charlestown for inclusion in the STIP FFY 17-25 and therefore is not proposed for inclusion in the STIP FFY 16 or STIP FFY 17-25.
Pawtucket Avenue Sidewalk Reconstruction	East Providence	Taunton Ave to Veterans Memorial Parkway	Listed at Candidate ADA Project	This project (ID 1325-Pawtucket Ave (RT. 114)) is included for inclusion in the STIP 17-25 and funded for \$1.4 million in FFY 22-23.
Sidewalk and Curbing Replacement on Walcott Ave	Jamestown	Hamilton Ave to Ft. Wetherill State Park	Listed at Candidate ADA Project	This project was not prioritized for funding by the TAC as part of the STIP FFY 17-25.
East Main Road Sidewalks	Portsmouth	Turnpike Ave to Boyds Lane	Listed at Candidate ADA Project	This project (ID 5164) was prioritized for funding by the TAC and has been included in the STIP 17-25 for \$2 million in funding in FFY 2021 under the Transportation Alternatives Program.
Downtown Sidewalks	Providence	Various Roads in Downtown Providence,	Listed at Candidate ADA Project	This project (ID 2002 - Improvements to Downtown Providence C-3) is proposed for inclusion in the STIP FFY 16 for \$1.9 million under RIDOT's Pavement Capital Program.
South/North Main Street	Providence	Smith St to James St	Listed at Candidate ADA Project	This project is currently under construction and included in the STIP FFY 16 for \$6.8 million under ID 1264 - Pavement Projects Currently Under Construction.
Kingstown Road/Old Tower Hill Road Handicapped Access Project	South Kingstown	Intersection of Old Tower Hill Rd at Rt.1 to Old Mountain Field on Rt. 108	Listed at Candidate ADA Project	This project (ID 1395 - Old Tower Hill Rd (RT 108 to US-1)) is included in the STIP FFY 17-25 for \$1.5 million in funding during FFY 18-19 under RIDOT's Pavement Capital Program.
Main Street Curbs and Sidewalks	Warren	Warren Bridge to Park St.	Listed at Candidate ADA Project	This project includes sidewalk improvements and ADA ramps for a portion of this roadway which have been included in the STIP 17-25 under Project ID 1408, Rt 114, Main St (Warren Bridge to Child St), funded in FFY 23-24 for \$0.7 million. The remainder of this project has not been included in the STIP 17-25.
Market Street Curbs and Sidewalks	Warren	Rt. 136 into Main St. and at East Bay Bike Path crossing	Listed at Candidate ADA Project	This project includes sidewalk improvements and ADA ramps for a portion of this roadway which have been included in the STIP 17-25 under Project ID 1408, Rt 114, Main St (Warren Bridge to Child St), funded in FFY 23-24 for \$0.7 million. The remainder of this project has not been included in the STIP 17-25.
Church Street Sidewalk Construction	Westerly	Bradford Rd to Quarry Rd	Listed at Candidate ADA Project	This project was not identified and prioritized by the Town of Westerly during the STIP 17-25 solicitation process therefore the project is not advancing in the STIP FFY 16 or STIP FFY 17-25.
Town Center, East Main Rd, (Rt 138)	Portsmouth	Turnpike Ave to Hedley	\$ 7.00	This project (ID 1379) has been included in the draft STIP 17-25 as Rt 138, East Main Rd (Turnpike Ave to Hedley Ave), with \$15 million funding allocated in FFY 19-23.
Interstate Program				, -,, -, -, -, -, -, -, -, -, -, -, -, -
Interstate Design			\$ 2.00	This project is now part of design oversight within the planning function, and also incorporated into the pavement program.
I-95 Resurfacing Contract - 5			\$ 10.00	These projects have been included in the draft STIP 17-25 as STIP IDs 1267, 1268, 1269, 1270 and
I-95 Resurfacing Contract - 6			\$ 1.00	1271, with \$39.1 of funding allocated in FFY 17-23.
I-95 Resurfacing and Safety	<u> </u>		\$ 1.50	
Traffic Management Center			\$ 3.50	This project has been included in the proposed FFY16 as STIP ID 7505, Transportation Management Center, with \$3.50 of funding.
Major Projects with Multi Year Funding				5
GARVEE Debt Service			\$ 52.59	Payment on GARVEE Debt Service is included in the STIP FFY 16 under ID 7702 for \$13.07 million and continues in the STIP FFY 17-25.

PROGRAM/PROJECT FROM EXISTING FFY16	MUNICIPALITY	LIMITS	EXISTING FFY16 ALLOCATION	STATUS
Providence Viaduct Bridge No. 578, Rehabilitation	Providence		\$ 20.00	This project (ID 912) has been included in the STIP FFY 16 and STIP 17-25 within Bridge Group 75T.
Rhode Island Travel Plaza and Transit Hub	Hopkinton		\$ 12.00	This project (ID 2030) is included in the proposed STIP FFY 16, Travel Plaza, with \$12 million in funding.
Pavement Management Program				
Pavement Management Design and Right of Way			\$ 3.00	This line item is included in the proposed FFY 16 as STIP ID 1265, Pavement Program Planning, with \$2.5 million in funding.
Crack Sealing	Statewide		\$ 1.00	This line item is included in the proposed STIP FFY 16 as ID 7301, Crack Sealing, with \$1.0 million in funding.
Paver Placed Elastomeric Surface Treatment	Statewide		\$ 1.50	This line item is ongoing and in the proposed STIP FFY 16 as ID 7306 PPEST, with \$1.57 million in funding.
Surface Sealing	Statewide		\$ 2.00	This line item is ongoing and in the proposed FFY 16 STIP as ID 7305 Chip Seal, Surface Seal, with \$2.6 million in funding.
Route 116	Coventry	Route 33/117 (Washington St.) to Gervais Rd.	\$ 0.80	This project is in active construction.
Laurel Street and Maxon Street	Hopkinton	Laurel - Potter Hill Rd to Route 216 (High St) & Maxon St. Maxon - Laurel to Route 3 (Main St)	\$ 0.70	This project (ID 1334) has been included in the draft STIP 17-25 with \$1.5 million in funding allocated in FFY 20-21.
Narragansett Avenue	Jamestown	End to Southwest Ave	\$ 0.50	This project (ID 1336) has been included in the draft STIP 17-25 with \$1.4 million in funding allocated in FFY 22-23.
South Pier Road	Narragansett	Route 108 (Point Judith Rd) to Boon St	\$ 1.30	This project (ID 1361) has been included in the draft STIP 17-25 with \$1.8 million in funding allocated in FFY 19-20.
Post Road	N Kingstown	Rt 1A (West Main St) to Maxwell Drive	\$ 3.00	Resurfacing of the roadway has not selected for inclusion in the STIP FFY 16 or STIP FFY 17-25 however the curbing and sidewalk component project (ID 5120) has been prioritized for funding by the TAC and has been included in the STIP 17-25 for \$2 million in funding in FFY 2019 as part of the Transportation Alternatives Program with limits from Route 1A (West Main Street) to Camp Avenue.
Woonasquatucket Avenue	N. Providence, Providence	Smith St (Rt 44) to Fruit Hill Rd	\$ 2.50	This project (ID 2014) has been included in the proposed STIP FFY 16 with \$4.5 million of funding.
US Route 44 Smith Street	Providence	Lyndhurst Ave to US Route 1 (North Main St)	\$ 2.00	This project (ID 1384) has been included in the draft STIP 17-25 with \$4.2 million in funding allocated in FFY 18-19.
Route 146	Providence, N. Providence, Lincoln	I-95 to Sherman Ave.	\$ 5.50	This project (ID 1291) has been included in the draft STIP 17-25 with \$11.1 million in funding allocated in FFY 17-18.
US Route 6 - Scituate Bypass/Hartford Pike	Scituate	Rt 102 (Chopmist Hill Rd) to Danielson Pike	\$ 2.00	This project (ID 1390) has been included in the draft STIP 17-25 with \$2.7 million in funding allocated in FFY 19-20.
Fish Road	Tiverton	Route 24 to MA Line Contract 1	\$ 1.20	This project (ID 1402) has been included in the draft STIP 17-25 with \$2.8 million in funding allocated in FFY 22-23.
Fish Road	Liverton	Route 177 Bulgarmarsh Rd. to Goff Ave Contract 2	\$ 1.00	This project (ID 1402) has been included in the draft STIP 17-25 with \$2.8 million in funding allocated in FFY 22-23.
Canal Street	Westerly	White Roach Road to High Street	\$ 1.69	This project has not been selected for inclusion in the STIP 17-25. It is a low volume roadway.
Planning Program				
MPO Planning			\$ 1.30	This line item is included in both the proposed STIP FFY 16, with \$1.7 million in funding, and the draft STIP 17-25, with \$1.7 million in funding in all years, as STIP ID 11003 Metropolitan Planning.
RIDOT Research			\$ 0.50	Those line items are included in the proposed STID EEV 16 but have been combined into PIDOT's

PROGRAM/PROJECT FROM EXISTING FFY16	MUNICIPALITY	LIMITS	EXISTING FFY16 ALLOCATION	STATUS
RIDOT Planning			\$ 0.50	Planning Program Development category. Funding for FFY 16 but have been combined into Arbor's Planning Program Development category. Funding for FFY 16 is proposed at \$14.7 million and includes the following STIP ID's/Titles 7801 Capital Program Planning/Oversight, 7802 Design Oversight, 7803 Construction Oversight, 7804 Materials Section, 7805 RI HPHC, 7806 Narragansett Tribe, 7807 RI Department of Environmental Management, 7808 Asset Management - Data Collection - Mapping, 7809 LTAP, 7810 DBE-Title VI Workforce Development, and 7811 Program Planning.
Study & Development Program				
Study & Development Budget			\$ 1.50	The STIP FFY 13-16 included \$1.5 million in total funding for Study and Development projects per year. However "Study and Development" has not been carried through to the proposed STIP FFY 16 or the draft STIP 17-25. Projects that require study and development have been allocated to their appropriate program (e.g. Pavement Capital Program, Transportation Alternatives Program, etc.). However a status of Study and Development Projects listed in the STIP 13-16 is provided within this table.
For ADA Sidewalks & Bike/Pedestrian project see listings above				
Highway				
Sidewalks and shoulder bike lane on Metacom Ave	Bristol	Bayview Ave to Bristol Warren Town Line	Study & Development	This project (ID 1301)has been included in the STIP 17-25 for funding in FFY 23 for \$6.10 million under Pavement Capital Program with limits from the Warren Town line to Ferry Rd. This project includes limited sidewalk replacement, and handicapped ramp installation. Other scope revisions have not been included in the STIP 17-25.
Route 6 / Route 10 Interchange	Cranston, Providence	Project will examine reconfiguring interchange to add mission movements	Study & Development	This project (ID 9500) is proposed for the STIP FFY 16 under 6/10 Project for \$195.7 million in funding. The project is also proposed for the STIP FFY 17-25 for \$204.3 million in funding.
Broad Street Improvement Program	Cumberland	Mendon Rd to Mill St	Study & Development	This project is proposed for the STIP FFY 17-25 and combines project IDs #1307 and 1317 under the Transportation Alternatives Program for \$7.54 million in FFY 18. It involves resurfacing the roadway, adding drainage improvements, turning and parking lanes, sidewalks, streetscape. New project limits are from Cumberland T/L to Exchange St in Pawtucket and from Mendon Rd to Central Falls C/L.
Route 4 & I-95 Interchange	East Greenwich	Construction of highway connections between I-95 north to Rt. 4 southbound, and Rt. 4 north to I-95 southbound	Study & Development	This project has not been selected for inclusion in the STIP 17-25. RIDOT is focused on existing asset management. Expansion projects may be considered if additional funds become available. The STIP 17-25 does recognize the regional significance of this project and it is described under Unfunded Regioinally Significant Projects text of the STIP.
I-195 Interchange Taunton and Warren Ave	East Providence	The project is needed to improve highway access to I-195 from the commercial district of East Providence and to improve traffic circulation and safety in the surrounding area.	Study & Development	This project has not been selected for inclusion in the STIP 17-25. RIDOT is focused on existing asset management. Expansion projects may be considered if additional funds become available. The STIP 17-25 does recognize the regional significance of this project and it is described under Unfunded Regionally Significant Projects text of the STIP.
Roger Williams Ave	East Providence	Ruth St. to North Broadway. Road reconstruction including new sidewalks (ADA).	Study & Development	This project has not been selected for inclusion in the STIP 17-25 as it is a low volume roadway.
Aquidneck Ave (Route 138A) Reconstruction	Middletown	From East Main Road to Green End Avenue. Roadway reconstruction including stormwater drainage control and treatment, sidewalks, and shoulder and/or bike lanes.	Study & Development	This project (ID 1355) has been included in the STIP 17-25 for funding in FFY 19 for \$2.10 million under the Pavement Capital Program, however without the requested scope revisions. This is a resurfacing project which seeks to address the pavement condition and no sidewalks currently exist.

PROGRAM/PROJECT FROM EXISTING FFY16	MUNICIPALITY	LIMITS	EXISTING FFY16 ALLOCATION	STATUS
J.T. Connell Highway	Middletown, Newport	Adm. Kalbfus Rotary to E. Main Rd./ Coddington Hwy. Reconstruction of the roadway	Study & Development	This project (ID 1364) has been included in the STIP 17-25 for funding in FFY 20 under the Pavement Capital Program for \$2.40 million. RIDOT will coordinate with RIPTA when undertaking this project, if bus stops have not already been added.
Burma Road	Middletown, Portsmouth	Examine potential benefits of constructing an additional North /South roadway along shoreline	Study & Development	This project has not been selected for inclusion in the STIP 17-25. RIDOT is focused on existing asset management. Expansion projects may be considered if additional funds become available.
Route 1/4	North Kingstown	Examine the elimination of the three intersections on Route 4.	Study & Development	This project has not been selected for inclusion in the STIP 17-25. RIDOT is focused on existing asset management. Expansion projects may be considered if additional funds become available. The STIP 17-25 does recognize the regional significance of this project and it is described under Unfunded Regioinally Significant Projects text of the STIP.
Route 146 Sayles Hill Road Intersection	North Smithfield	Examine all alternatives to eliminate the at-grade intersection of Rt. 146 at Sayles Hill Rd.	Study & Development	This project has not been selected for inclusion in the STIP 17-25. RIDOT is focused on existing asset management. Expansion projects may be considered if additional funds become available. The STIP 17-25 does recognize the regional significance of this project and it is described under Unfunded Regioinally Significant Projects text of the STIP.
Ocean Ave Seawall Improvements	Newport	From 326' East of Harrison Ave. to 1,400' West of Harrison Ave. Installation of reinforced concrete seawall, modification of existing catch basin, and installation of new sidewalk.	Study & Development	Repairs to the Ocean Ave Seawall were completed as part of RIDOT's Super Storm Sandy contract.
Thames St & Spring St Streetscape Improvement	Newport	Thames Street, from Memorial Blvd. to Wellington; Spring Street, from Memorial Blvd to Morton Ave. Complete rehabilitation, new sidewalks, curbing, accessibility, landscaping and signage	Study & Development	This project (ID 5105) was prioritized for funding by the TAC and has been included in the STIP 17-25 under the Transportation Alternatives Program for \$8.5 million funding in FFY 21.
Main Street Conversion	Pawtucket	2-way traffic conversion between High St. & Broad St.	Study & Development	This project has not been selected for inclusion in the STIP FFY 16 or the STIP 17-25.
Route 114	Portsmouth	Includes redesign of intersections at West Main Road at Hedly St. & Cory's Lane.	Study & Development	This request will be considered as part of the semi-annual safety project review conducted by RIDOT.
Thurbers Avenue / Allen's Avenue	Providence	Thurbers Avenue Interchange with I- 95 on the south side of Providence, from Allens Avenue to Eddy Street, and to Broad Street. The project scope includes intersection improvements, resurfacing, pedestrian and ADA improvements at major intersections	Study & Development	This project (ID 5214) is to be completed in FFY 17 under the STIP FFY 17-25 under Traffic Safety Capital Program's Wrong Way Driving Mitigation - Geometric Improvements to Ramp Facilities 2018.
Westminster St	Providence	Construction of new road to connect Empire St. to Greene St.	Study & Development	This project was not identified as a priority by the City of Providence during the STIP FFY 17-25 solicitation and has not been selected for inclusion in the FFY 17-25 STIP.

PROGRAM/PROJECT FROM EXISTING FFY16	MUNICIPALITY	LIMITS	EXISTING FFY16 ALLOCATION	STATUS
Cedar Swamp Road - Rt. 5	Smithfield	Route 44 to Route 116. Reconstruction of the roadway including access control and drainage improvements	Study & Development	This project has not been selected for inclusion in the STIP FFY 16 or STIP FFY 17-25.
Main Road Reconstruction	Tiverton	Riverside Dr. to Nanaquaket Road. Roadway improvements including installation of sidewalks (ADA)	Study & Development	This project has not been selected for inclusion in the STIP FFY 16 or the STIP 17-25. It is a low volume roadway.
Warwick Interlink - Coronado Rd Improvements	Warwick	Reconstruction of Coronado Rd. between Post Rd. and the Amtrak railroad bridge. Includes widening the roadway to four lanes east of the bridge and a right-turn lane from Post Rd. to Coronado Rd.	Study & Development	This project (ID 5281-Pedestrian Enhancements to Coronado Road) is included in the STIP FFY 16 under RIDOT's Traffic Safety Capital Program and funded at \$1 million.
Atlantic Ave Reconstruction and Bike Path	Westerly	Winnepaug Rd. to Weekapaug Rd. Roadway reconstruction and provide bicycle accommodations on Atlantic Avenue.	Study & Development	This project was not prioritized for funding by the TAC as part of the STIP FFY 17-25 and was not selected for inclusion in the STIP 17-25 by RIDOT.
Traffic Safety Program				
Traffic/Safety Design/Planning/Right of Way	Statewide		\$ 4.00	
Arterials Traffic Signal Synchronized System	Statewide	<u> </u>	\$ 1.25	
Drainage Improvements	Statewide		\$ 1.00	
Highway Safety Improvement Program (HSIP)	Statewide		\$ 7.50	
Lighting Repair/Improvements	Statewide		\$ 1.25	
Municipal Traffic Projects	Statewide		\$ 0.50	The Traffic Safety Capital program has been overhauled in the proposed STIP FFY 16 for \$30
Pavement Striping	Statewide		\$ 7.00	in the frame safety capital program has been overhauled in the proposed 3 ftp FFF 16 for \$50 including \$3 million in NHTSA funding) and includes among other things, several municipal
Railroad Grade Crossings	Statewide		\$ 0.50	traffic safety projects, RI*STARS projects, traffic signal optimization, State Traffic Commission
Repair Damaged Safety Devices	Statewide		\$ 1.00	support, NHTSA Program grants, roadway departure mitigation projects.
RI*STARS Program	Statewide		\$ 1.00	support, NHTSA Program grants, roduway departure mitigation projects.
Guide Signing Inventory/Improvements	Statewide		\$ 2.50	
State Traffic Commission Projects	Statewide		\$ 1.50	
Traffic Monitoring	Statewide		\$ 1.00	
Traffic Signal Optimization	Statewide		\$ 0.50	
Transit - Rail	Statewide		9 0.50	
Commuter Rail Facilities & Equipment			\$ 3.10	This funding was used for grants to meet RIDOT's obligations with MBTA to provide operation services and is now covered under Transit Operations-RIDOT in the proposed STIP FFY 16 and draft STIP FFY 17-25.
Commuter Rail Feasibility Study			\$ 1.00	This feasibility study for commuter rail service at the Woonsocket Train Depot was never undertaken, however the private sector is examining the viability of a station at the Woonsocket location. This project is not included in the STIP FFY 16 or draft STIP FFY 17-25.
Enhancement Program				
Program Administration			\$1.6 million total FFY13-16	All administration, under any capital program, has been combined into RIDOT's Headquarters Operations program and is no longer shown separately.
Colt State Park Street Lighting and Restoration	Bristol		\$ 0.59	This project is managed by RIDOT's Road Design. The plans are at 90% and it was originally part of the Colt State Park Bike Path project and was separated for future consideration should additional funding become available however at this time, it has not been identified as a priority project. Therefore, this project is not included in either the proposed STIP FFY 16 or the proposed STIP FFY 17-25.

PROGRAM/PROJECT FROM EXISTING FFY16	MUNICIPALITY	LIMITS	EXISTING FFY16 ALLOCATION	STATUS
Rose Larisa Memorial Park	East Providence		\$ 0.10	This project was never initiated and is not proposed to move forward into the proposed STIP FFY 16 or the draft STIP 17-25.
Reuben Mason House Restoration	Glocester		\$ 0.10	This project was never initiated and is not proposed to move forward into the proposed STIP FFY 16 or the draft STIP 17-25.
Ocean Road Beautification	Narragansett		\$ 0.62	This project was not prioritized for funding by the TAC as part of the STIP FFY 17-25 review and therefore is not proposed to be included in the STIP FFY 16 or STIP FFY 17-25.
Saugatucket River Walkway - Phase II	South Kingstown		\$ 0.62	This project was never initiated and was identified as a low prioroty for the Town of South Kingstown and therefore is not proposed to move forward into the proposed STIP FFY 16 or the draft STIP 17-25.
Old Stone Bridge	Tiverton		\$ 2.33	This project (ID 5260) is included in the proposed STIP FFY 16 with \$1.6 million in funding.
Blackstone Navigation - Pawtucket	Pawtucket		\$ 0.04	The funding allocated for this project was insufficient for the scope. The project is not included in the proposed STIP FFY 16 or the draft STIP 17-25.
Crandall Farm Renovation	Westerly/ Narragansett Indian Tribe		\$ 0.15	The funding allocated for this project was insufficient for the scope. The project is not included in the proposed STIP FFY 16 or the draft STIP 17-25.
Canal Street/White Rock Road	Westerly		\$ 0.20	This project became Bay Street project, which is a roadway reconstruction and streetscape project in Watch Hill, adopted via STIP Amendment #1. It is approaching 90% design. Implementation of this project has been included in the draft STIP 17-25 as ID 5286, Bay Street Streetscape Improvements, with \$1.4 million in funding in FFY 22.

^{*}ADA projects were not allocated individual funding or to specific years in the STIP FFY 13-16. The status of candidate projects listed in the STIP FFY 13-16 STIP are listed in the table.

Fiscal Constraint Analysis STIP FY 2013-2016 Amendment #7

Rhode Island Public Transit Authority

Fiscal constraint is maintained as this amendment adds \$13 million in federal discretionary TIGER grant funding and \$4 million in RICAP and Highway Maintenance Account funds for the Downtown Providence Enhanced Transit Corridor project. In addition, \$54,066 of federal formula State of Good Repair High Intensity Bus program (FTA 5337) funding and \$13,517 in RIPTA operation budget funds will be directed for repairs associated with the East Side Bus Tunnel.

Rhode Island Department of Transportation

Fiscal constraint is maintained as the table below provided by RIDOT shows the sources and uses and demonstrates fiscal constraint for FFY 2016 as part of the proposed amendment.

FFY2016 Funding Sources (in millions)

Highway -State	FY2016
ISTF Fund	
Gas Tax	\$85.2
RICAP (HIP)	\$28.4
RI Highway Maintenance Account	\$53.1
RICAP For Projects	\$6.3
RICAP for Maintenance Facilities	\$4.5
Project Closeouts	\$10.0
GARVEE Bond Proceeds	\$300.0
Transit Hub Bond	\$35.0
Unallocated Bond Proceeds	\$3.0
Third Party Funding	\$3.2
Total RIDOT State Resources Available	\$528.7

Highway - Federal	FY2016
Highway Safety Improvement Program	\$17.0
National Highway Performance Program	\$119.4
CMAQ Program	\$7.2
Planning	\$6.2
Surface Transportation Block Grant Program	\$60.3
National Freight Program	\$6.2
TIGER Grant	\$9.0
Total Federal Highway Funding Sources	\$225.3

Non-Highway Revenue	FY2016
NHTSA	\$3.0
FTA (Fixed Guideway)	\$0.1
Total Non-Highway Funding Sources	\$3.1

Total RIDOT Funding Sources	\$757.1
FFY2016 Funding Uses (in millions)	
Pipeline Summary	2016
Bridge Preservation	\$11.7
Pavement Maintenance	\$8.7
Traffic Safety	\$10.1
Drainage Maintenance	\$5.0
Maintenance Operations	\$40.8
Transit Operations - RIDOT	\$7.7
Toll Operations	\$0.0
Headquarters Operations	\$18.6
Subtotal	\$102.6
Debt Service	\$66.3
Contingency - Inflation	\$1.7
Bridge Capital Program	\$184.4
Pavement Capital	\$55.3
Traffic Safety Capital Program	\$30.0
Drainage Capital Program	\$3.2
Transportation Alternatives	\$11.1
Planning - Program Development	\$16.4
Toll Capital	\$38.0
Maintenance Capital Program	\$4.5
Transit Capital Program - RIDOT	\$47.9
Subtotal	\$458.8
DT C/40 Drained	6405.7
RT 6/10 Project	\$195.7
Subtotal	\$195.7
Total	\$757.1

The current, adopted FFY2013-FFY2016 STIP shows a bottom line of \$304 million in revenues and expenditures for FFY 2016 (including the December 2015 Travel Plaza amendment). The proposed FFY2016 amendment shows a bottom line of \$757.1 million in revenues and expenditures. The difference of \$453 million between the two programs is primarily driven by the changes in state transportation infrastructure and maintenance funding.

- 1. State funding sources increase from just \$41 million in the adopted FFY 2013 to FFY 2016 STIP to more than \$529 million, an increase of \$488 million.
- 2. Of this \$488 million state revenue increase, approximately \$130 million is allocated to operating and maintenance expenditures, and is derived from gas tax in combination with the Highway Maintenance Account (HMA). These expenditures have always been part of RIDOT's operating budget, but the proposed FFY2016 amendment would show them in the STIP for the first time.
- 3. Of the remaining \$357 million in increased state revenue, \$300 million comes from the new GARVEE bonds, which RIDOT expects to have issued in the late summer. Nearly \$200 million will be allocated to the Route 6/10 Interchange, although RIDOT does not expect immediate expenditure of the funds. The remaining \$100 million will allow the RhodeWorks program to advance repair, replacement, and preventative maintenance on bridges, saving nearly a billion dollars in the long-term.

The remaining increase in state sources includes the \$35 million transit hub bond, approved by the voters in November 2014; \$10 million in prior year project closeouts; More than \$6 million in additional Rhode Island Capital Plan (RICAP) funds budgeted to RIDOT in FY2016 for capital projects; \$3 million in third party funds for the construction of the I-295 ramps in Johnston at Greenville Avenue; and \$3 million in unallocated bond funds, also allocated to the I-295 ramp project. [Note: unallocated bond funds are a limited source accrued through past accounting practices that fiscal staff in the General Assembly and budget office have determined is available for capital projects and should be spent down.]