Project Prioritization Cover Sheet | Town of Tiverton

\sim				_
C.P	へへさ	# 1	\sim t	٠,
OI	neet	# 1	- OI	_



Transportation Improvement Program

PROJECT PRIORITIZATION

	Contact Information	
СТ	Contact Person	Title
CONTA	Mailling Address	
	City	Zip Code
	Phone	Email

	Listed in TIP		
	2013-2016		
Priority	Yes	No	Project Name
		✓	Resurfacing Bridgeport Rd (Highland Rd - Rt 77 to Rt 77)
		✓	Resurfacing Highland Rd (Bridgeport Rd - Rt 77 to Highland Rd)
		✓	Resurfacing East Rd (Rt 179 to Rt 81)
	✓		Fish Rd (Rt 24 to Mass.)
	✓		Fish Rd (Rt 177 to Rt 24)
	✓		Intersection Safety Improvements to Canning Boulevard at Stafford Road Tiverton - Roundabout
		✓	Resurfacing Rt 24 (Rt 138 to Massachusetts S/L)
		✓	Resurfacing Rt 77, Main Rd (Central Ave to Fairfield Ave)
		✓	Old Crandall Rd 1 Bridge at Adamsville Brook
		✓	Nannaquaket Rd Bridge at Nannaquaket River
		✓	Old Crandall Rd 2 Bridge at Adamsville Brook
		✓	Eagleville Road SB at RI 24 SB
		✓	Nannaquaket Pond Bridge at RI 77 Main Rd
		✓	Nonquit Pond Bridge at Pond Bridge Rd
		✓	Beattie Brook Bridge at Nannaquaket Rd
		✓	Sin & Flesh Brook Bridge at Old Main Rd
		✓	Eight Rod Way-Fish Rd NB at RI 24 NB
		✓	Eagleville Road NB at RI 24 NB

	Required Public Hearing	
	The required public hearing was held on	
RTIFICATION	Applicant Certification The information provided on this application is in acco	rdance with local regulations and ordinances.
CERT	Applicant	Title

Date

Submittal Checklist

Chief Executive Officer Signature

3 collated copies of complete TIP submittal package

Project Prioritization Cover Sheet

New Project Application Form for each new project

2-page narrative on evaluation criteria

8.5" x 11" PDF map of project location

Email a copy of complete TIP submittal package to Kimberly.Crabill@doa.ri.gov or provide on a CD

Submit complete TIP submittal package to:

Rhode Island Statewide Planning Program

ATTN: Kimberly Crabill

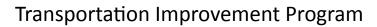
One Capitol Hill

Providence, RI 02908

ALL APPLICATIONS ARE DUE BY 3:00PM ON FRIDAY, JANUARY 8, 2016

FCKLIST

Project Prioritization Cover Sheet | **Town of Tiverton**



# 2 of 2	D. T
	RI
	SPP

	Contact Information	
C	Contact Person	Title
CONTACT	Mailling Address	
9	City	Zip Code
	Phone	·

Project Prioritization		ition	(please use an additional sheet if necessary)
		in TIP -2016	
Priority	Yes	No	Project Name
		✓	Resurfacing Bridgeport Rd (Highland Rd - Rt 77 to Rt 77)
		✓	Resurfacing Highland Rd (Bridgeport Rd - Rt 77 to Highland Rd)
		✓	Resurfacing East Rd (Rt 179 to Rt 81)
	✓		Fish Rd (Rt 24 to Mass.)
	✓		Fish Rd (Rt 177 to Rt 24)
✓			Intersection Safety Improvements to Canning Boulevard at Stafford Road Tiverton - Roundabout
		✓	Resurfacing Rt 24 (Rt 138 to Massachusetts S/L)
		✓	Resurfacing Rt 77, Main Rd (Central Ave to Fairfield Ave)
		✓	Old Crandall Rd 1 Bridge at Adamsville Brook
		✓	Nannaquaket Rd Bridge at Nannaquaket River
		✓	Old Crandall Rd 2 Bridge at Adamsville Brook
		✓	Eagleville Road SB at RI 24 SB
		✓	Nannaquaket Pond Bridge at RI 77 Main Rd
✓		✓	Nonquit Pond Bridge at Pond Bridge Rd
		✓	Beattie Brook Bridge at Nannaquaket Rd
√		✓	Sin & Flesh Brook Bridge at Old Main Rd
		✓	Eight Rod Way-Fish Rd NB at RI 24 NB
		✓	Eagleville Road NB at RI 24 NB

PROJECT PRIORITIZATION

	Required Public Hearing				
	The required public hearing was held on				
ERTIFICATION	Applicant Certification The information provided on this application is in accordance with local regulations and ordinances.				
CE	Applicant	Title			
	Chief Executive Officer Signature	Date			

Submittal Checklist

3 collated copies of complete TIP submittal package

Project Prioritization Cover Sheet

New Project Application Form for each new project

2-page narrative on evaluation criteria

8.5" x 11" PDF map of project location

Email a copy of complete TIP submittal package to Kimberly.Crabill@doa.ri.gov or provide on a CD

Submit complete TIP submittal package to:

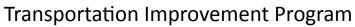
Rhode Island Statewide Planning Program

ATTN: Kimberly Crabill

One Capitol Hill

Providence, RI 02908

New Project Application





	Contact Information			
	Agency/Organization			
CONTACT	Contact Person		Title	
.NO	Mailling Address			
C	City		Zip Code	
	Phone		Email	
	Type of Project select al			
	Bridge	Pavement	Drainage	Planning
	Traffic	Transit	Bicycle	Pedestrian
	Transportation Enhai	ncement	Other	
	Project Description			
	Project Title			
	Location by Street Name $ _$			
	Project Limits - From		To	
	Please include an 8.5" x 11	" map of the site, indic	ating project limits.	
	Provide a brief description of	of the proposed projec	t:	
N O				
ATI				
DJECT INFORMATION				
NFC				
CT				
PR				

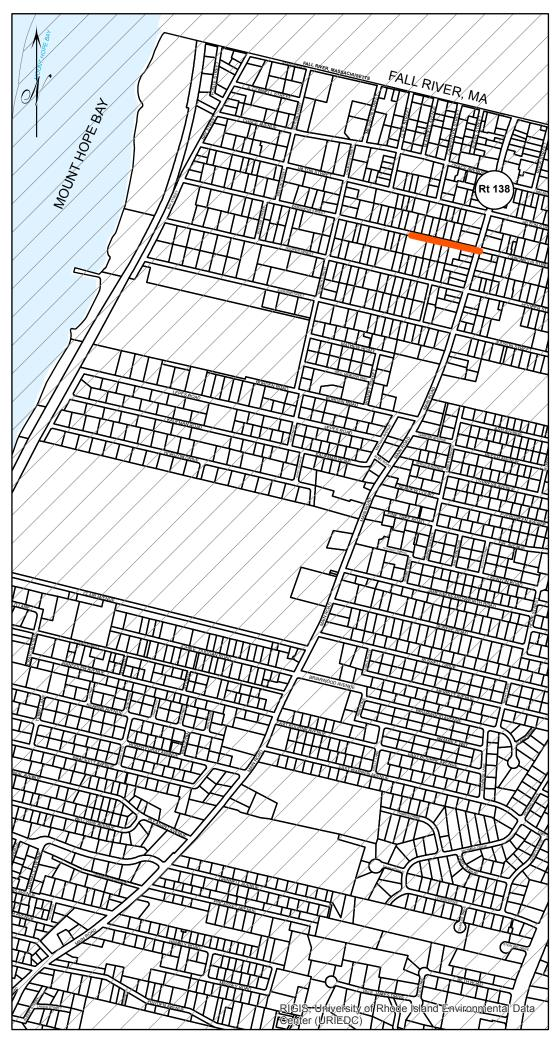
Evaluation Criteria

Please address the following topics as they relate to the project. Refer to "An Overview of TIP Guiding Principles" for more information. Submission **must not exceed** 2 pages, single-spaced, 12-point font.

- 1. Mobility Benefits
- 2. Cost Effectiveness
- 3. Economic Development
- 4. Environmental Impact

- 5. Supports Local and State Goals
- 6. Safety and Security
- 7. Equity

	Project Estimates					
		ROW	Study	Design	Construction	Total
	Estimated Project Costs					
res					Total Cost	
IMA			Amount	Requested thro	ugh TIP Process	
PROJECT ESTIMATES	Is there funding from othe	er sources comm	nitted to this pro	ject? Yes	No	
)JEC	Source					Amount
PRC						
					Total	
	Estimated date of constru	ction			•	
	Applicant Certification	<u> </u>				
NO	I attest that the information		his application i	s in true and ac	curate.	
САТ		, p. 0				
CERTIFICATION	Applicant's Signature		Da	te		
0	Chief Executive Officer's S	ignature	Da	te		



Transportation Priorities

Town of Tiverton



#8 - Canonicus St Reconstruction


Legend

Urban Services
Area
Parcels
Canonicus St
Reconstruction

0 375 750 1,500 Feet

Prepared by K. Michaud December, 2015 For Planning Purposes Only Not Survey Data

New Project Application





	Contact Information			
	Agency/Organization			
CONTACT	Contact Person		Title	
.NO	Mailling Address			
C	City		Zip Code	
	Phone		Email	
	Type of Project select al			
	Bridge	Pavement	Drainage	Planning
	Traffic	Transit	Bicycle	Pedestrian
	Transportation Enhai	ncement	Other	
	Project Description			
	Project Title			
	Location by Street Name $ _$			
	Project Limits - From		To	
	Please include an 8.5" x 11	" map of the site, indic	ating project limits.	
	Provide a brief description of	of the proposed projec	t:	
N O				
ATI				
DJECT INFORMATION				
NFC				
CT				
PR				

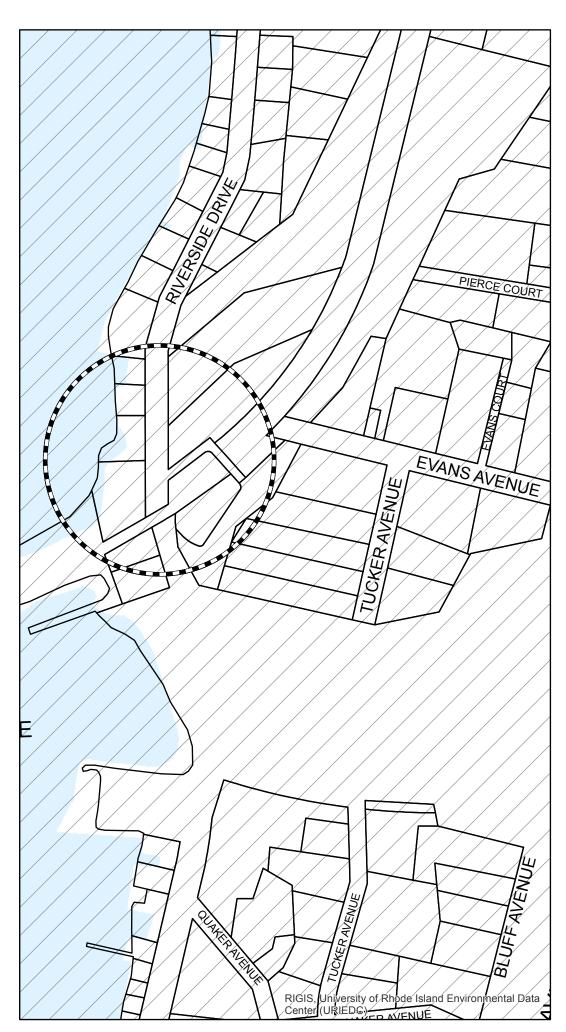
Evaluation Criteria

Please address the following topics as they relate to the project. Refer to "An Overview of TIP Guiding Principles" for more information. Submission **must not exceed** 2 pages, single-spaced, 12-point font.

- 1. Mobility Benefits
- 2. Cost Effectiveness
- 3. Economic Development
- 4. Environmental Impact

- 5. Supports Local and State Goals
- 6. Safety and Security
- 7. Equity

	Project Estimates					
		ROW	Study	Design	Construction	Total
	Estimated Project Costs					
res					Total Cost	
IMA			Amount	Requested thro	ugh TIP Process	
PROJECT ESTIMATES	Is there funding from othe	er sources comm	nitted to this pro	ject? Yes	No	
)JEC	Source					Amount
PRC						
					Total	
	Estimated date of constru	ction			•	
	Applicant Certification	<u> </u>				
NO	I attest that the information		his application i	s in true and ac	curate.	
САТ		, p. 0				
CERTIFICATION	Applicant's Signature		Da	te		
0	Chief Executive Officer's S	ignature	Da	te		



Transportation Priorities

Town of Tiverton

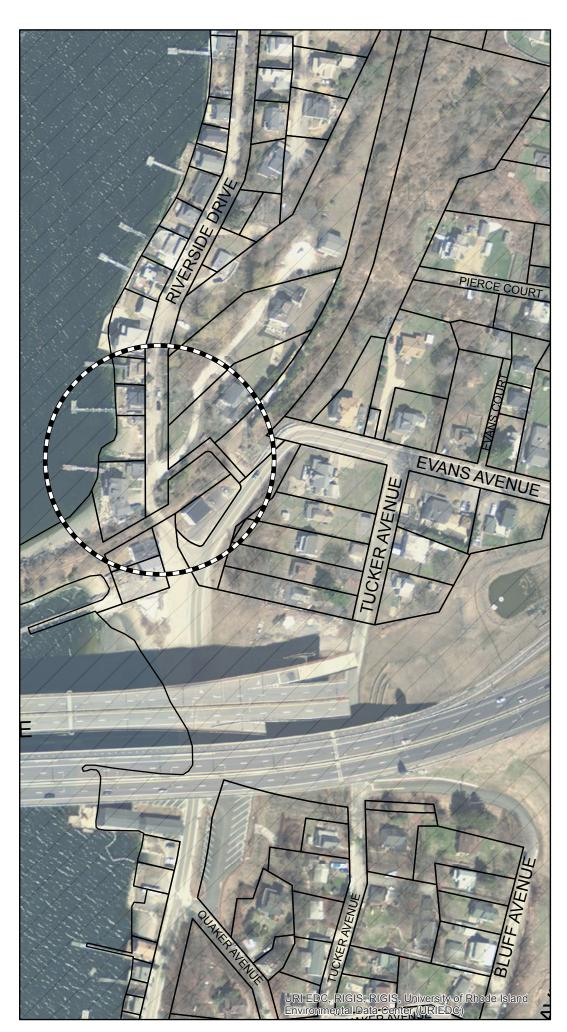


#7 - Riverside Drive Culvert



0 50 100 200 Feet

Prepared by K. Michaud December, 2015 For Planning Purposes Only Not Survey Data



Transportation Priorities

Town of Tiverton



#7 - Riverside Drive Culvert



Parcels

Urban Services Area

50 100 200 Feet

Prepared by K. Michaud December, 2015 For Planning Purposes Only Not Survey Data

New Project Application





CONTACT	Contact Information								
	Agency/Organization								
ON	Mailling Address								
0	City Zip Code								
	Phone		Email						
	Type of Project select a	ll that apply							
	Bridge	Pavement	Drainage	Planning					
	Traffic	Transit	Bicycle	Pedestrian					
	Transportation Enha	ncement	Other						
	Project Description	scription							
	Project Title								
	Location by Street Name								
	•								
		Project Limits - From To To Please include an 8.5" x 11" map of the site, indicating project limits.							
	Provide a brief description of the proposed project:								
-	Trovide a site accomption of the proposed project.								
101									
OJECT INFORMATION									
FOR									
Z									
JEC.									
PRO									

Evaluation Criteria

Please address the following topics as they relate to the project. Refer to "An Overview of TIP Guiding Principles" for more information. Submission **must not exceed** 2 pages, single-spaced, 12-point font.

- 1. Mobility Benefits
- 2. Cost Effectiveness
- 3. Economic Development
- 4. Environmental Impact

- 5. Supports Local and State Goals
- 6. Safety and Security
- 7. Equity

	Project Estimates							
		ROW	Study	Design	Construction	Total		
	Estimated Project Costs							
res					Total Cost			
IMA	Amount Requested through TIP Process							
PROJECT ESTIMATES	Is there funding from othe							
)JEC	Source	Amount						
PRC								
					Total			
	Estimated date of constru	truction						
	Applicant Certification	<u> </u>						
NO	attest that the information provided on this application is in true and accurate.							
САТ								
CERTIFICATION	Applicant's Signature		Da	te				
0	Chief Executive Officer's S	ignature	Da	te				